# Urban Planning

Open Access Journal | ISSN: 2183-7635

Volume 1 Issue 1 (2016)

## **Urban Forms and Future Cities**

Editors

Luca D'Acci, Tigran Haas and Ronita Bardhan



Urban Planning, 2016, Volume 1, Issue 1 Theme: Urban Forms and Future Cities

Published by Cogitatio Press Rua Fialho de Almeida 14, 2º Esq., 1070-129 Lisbon Portugal

Academic Editors Luca D'Acci (Erasmus University Rotterdam, The Netherlands) Ronita Bardhan (Indian Institute of Technology Bombay, India) Tigran Haas (KTH Royal Institute of Technology, Sweden)

Managing Editor Rita Rente (Cogitatio Press, Portugal)

Available online at: www.cogitatiopress.com/urbanplanning

This issue is licensed under a Creative Commons Attribution 4.0 International License (CC BY). Articles may be reproduced provided that credit is given to the original and Urban Planning is acknowledged as the original venue of publication.



### **Table of Contents**

Editorial <b>Inaugural Editorial of <i>Urban Planning</i> Luca D'Acci, Tigran Haas and Ronita Bardhan</b>	1-4
Article Urban Gardening and Green Space Governance: Towards New Collaborative Planning Practices Sofia Nikolaidou, Tanja Klöti, Simone Tappert and Matthias Drilling	5-19
Commentary <b>Planning for Planet or City?</b> Mark Davidson	20-23
Article Urban Structure, Energy and Planning: Findings from Three Cities in Sweden, Finland and Estonia Juliane Große, Christian Fertner and Niels Boje Groth	24-40
Article From Ephemeral Planning to Permanent Urbanism: An Urban Planning Theory of Mega-Events Eva Kassens-Noor	41-54
Commentary <b>Planning in/for/with the Public</b> Ulf Strohmayer	55-58
Article Designing Difference: Co-Production of Spaces of Potentiality Garrett Wolf and Nathan Mahaffey	59-67
Article <b>Spatial Segregation, Redistribution and Welfare: A Theoretical Model</b> Tommaso Gabrieli	68-78



Article	
Planners in the Future City: Using City Information Modelling to Support	
Planners as Market Actors	
Emine Mine Thompson, Paul Greenhalgh, Kevin Muldoon-Smith,	
James Charlton and Michal Dolník	79-94
Article	
Compact Cities Are Complex, Intense and Diverse but: Can We Design	
Such Emergent Urban Properties?	
Hye Kyung Lim and Jaan-Henrik Kain	95-113



Editorial

### Inaugural Editorial of Urban Planning

Luca D'Acci<sup>1</sup>, Tigran Haas<sup>2</sup> and Ronita Bardhan<sup>3</sup>

<sup>1</sup> Institute for Housing and Urban Development Studies, Erasmus University Rotterdam, 3062 PA Rotterdam,

The Netherlands; E-Mail: dacci@ihs.nl

<sup>2</sup> School of Architecture and Built Environment, KTH Royal Institute of Technology, 100 44 Stockholm, Sweden; E-Mail: tigran.haas@abe.kth.se

<sup>3</sup> Centre for Urban Science and Engineering, Indian Institute of Technology Bombay, Powai, 400076 Mumbai, India; E-Mail: ronita.bardhan@iitb.ac.in

Submitted: 15 December 2015 | Published: 8 February 2016

#### Abstract

This editorial is the introductory piece of *Urban Planning*, a new international peer-reviewed open access journal of urban studies aimed at advancing understanding of and ideas about humankind's habitats in order to promote progress and quality of life.

#### Keywords

future cities; progress; urban forms; urban planning

#### Issue

This editorial is part of the issue "Urban Forms and Future Cities", edited by Luca D'Acci (Erasmus University Rotterdam, The Netherlands), Tigran Haas (KTH Royal Institute of Technology, Sweden) and Ronita Bardhan (Indian Institute of Technology Bombay, India).

© 2016 by the authors; licensee Cogitatio (Lisbon, Portugal). This article is licensed under a Creative Commons Attribution 4.0 International License (CC BY).

### **1.** Humanistic and Scientific Approaches to Understanding Cities

Understanding cities by the knowledge of their complex emergence from bottom up evolutions is essential to designing plans. The latter should be aimed at advancing humankind's habitats and identifying patterns toward progress and quality of life at different scales and angles. This understanding and planning process is based on the premise that qualitative linked to quantitative approaches provide mutually sympathetic outcomes for adding knowledge to the complex and polyhedral system par antonomasia as the city is.

The quantitative-scientific approach finds universal rules, viewing cities as part of the natural domain to be studied by scientific method. The humanistic approach claims a difference between the human and the natural domains, so studying cities and their phenomena quantitatively may lead to reductionism. Accordingly, this approach finds soft hermeneutic methods more suitable.

This opposition is only a surface-deep as it is often

transformed into a profitable complementarity; that is using scientific methods when dealing with urban phenomena that are objective and universal, and the humanistic approach for phenomena that are not. We can also, when possible, quantify qualitative phenomena and qualitatively interpret quantified data. Sometimes quantifications without qualitative guides may be blind as well as the vice versa narrow.

The view of the world has repeatedly shifted between these two pendulums: scientific and humanistic. During the first half of the 20th century, both sides were present; the system theory approach was preeminent and, during the 50's, this induced researchers to see systems as centrally ordered, and as a hierarchical sum of subsystems dominated by negative feedback. Until the middle of the 20th century, a standard theory of cities as an economic and transportation model prevailed, based predominantly on the monocentric city. Ideas and models were built on statistical aggregations of units.

In the 1950's the quantitative revolution criticized

the scientific validity of the humanistic trend, which defined descriptive approaches. In turn, in the early 1970's, scholars adopting urban social theories in the qualitative revolution criticized the positivist-quantitative approach.

The relatively recent science of urban complexity can be seen as a second scientific culture of cities, or, as I like, a junction between the scientific and humanistic cultures. Similarly, we often read the art of making cities *versus* the science of making cities, where art is viewed as the opposing counterpart to science. If for art we do not intend "beauty"—which is a fluctuating and baffling phenomenon—but intuition, then what we expect for a city to be a work of art is a personal element. Each city reveals unique features; each city is special, and in a different way for each of us.

The contemporary new science of cities, based on the complexity paradigm, is a science that induces art: each city emerges from unique contexts, from which the randomness of micro-fluctuations, the unpredictability of positive feedback on the agent's behaviour, and contextual historic successions, generate unique scenarios, each of them personally read. At the same time scientists clearly show a universality in several urban phenomena, independently from where they are situated. Science sees the many in the one, art the one in the many, and this happens without the classical contradictions of art *versus* science, and of qualitative *versus* quantitative.

It is my wish that this opening should encourage a vibrant mixed-method community to strive towards a gainful use of the great promise offered by a multidisciplinary connection and the synergy of qualitative and quantitative sciences to understand and design our habitats.

#### Luca D'Acci

#### 2. A Major Shift in Envisioning the Cities of the Future

The complexities of contemporary global urban, political, economic, and environmental issues are evident. It is not hyperbole to say that human beings are now confronted with the greatest challenge that we have ever faced; in fact, it is a matter of life and death. The planet has recently been experiencing a convergence of natural and human-made crises that are unprecedented in our lifetime.

As we move toward 2050 we are facing the consequences of accelerating-rapid urbanization and population growth, the rise of mega-cities and mega-regions, the scarcity of natural resources and their mismanagement, the impact of major errors in our responses to disasters, and the increasing demand for and complexity of greatly expanding transportation flows. Our societies have also undergone rapid and radical shifts in terms of age and class, increasing inequities between the rich and poor and intense demands for democracy in the public realm.

With the lack of a dominating paradigm in urban design and planning, we need to take a more thorough inquiry into the postmodern condition of cities. Various paradigms point to different forms of and approaches to design intervention in the public realm—each with conscious expectations, results, and consequences for the end users. Forces of structural and emergent change contribute to shaping the urban landscape and living infrastructures, presenting constant challenges for different measures for the reinvention of cities to be put in place. The importance of the digital and social media and network society in general, with its specific transformation and creation of new spaces and places is yet to be adequately explored.

The quality and the livability of the urban environment in our cities, towns, districts and neighborhoods are the deciding factors in the social, cultural, economic and environmental performance of societies and the quality of life of all their citizens. Our current studies need to encompass the history, culture and heritage management of cities. Previous studies in different fields, such as sociology, geography, architecture, environmental psychology, economics, etc. have explored people's social behaviour and relationships with urban space. Unfortunately the findings of each of these fields remained just that-findings of different fields. There was no real attempt made to unify the rich data generated within each discipline in order to shed more light on which and what kinds of urban environments were more conducive to human life in cities.

There is obviously a paradigm shift on the horizon in urban planning and urban design, emphasizing its benefits for sustainable urban development through a people-centered approach. Traditionally, the focus of urban development has been on the hardware of cities (buildings and infrastructure), instead of the software (culture and place). There is a need to shift conventional urban thinking from objects to places.

The way forward is through sustainable (socialcultural-economic-ecological) and resilient cities: energy-efficient neighborhoods and districts and green urbanism, but also civic design that will help shape and organize the city on the basis of diversity, human scale and preservation. All of this requires immediate solutions but also a change in the worldviews of architects, urban planners, designers, landscape architects and urbanists. We need these professionals and experts to contribute their most imaginative, pragmatic, resilient, innovative and just solutions. New visions for neighborhood housing redevelopment should support a human, economic, social and cultural recovery and renewal. The systems and processes that we put in place to achieve these ends can be thought of as the "soft infrastructure" of the community. This includes formal societal services and institutions as well as the community's informal structure, a unique and contextspecific web of voluntary organizations and social relationships. For any of this to happen, a major shift and change in habits, customs and adaptation to an uncertain future will be required from all citizens, and without a consensus of all, the vision of a sustainable and resilient urban world by 2050 will not be possible.

Tigran Haas

### 3. Redefining City Planning Agendas under the Contextual Realm

As we move towards an urbanized world, cities are becoming the inevitable space for human interaction. Until now, cities were treated as engines of economic growth and the major focus was on the infrastructure that drives the city. However, it is the intangible element of culture which is the *soft* function for enhancing cities' competitiveness. The socio-economic fabric of the city does not only depend on the social and economic structure of the city, but also on the physical configuration and the context of the space. Urban planning should recognize the synergy between culture, economy and spatial patterns, and this inter-dependency should be reflected in new city planning agendas. With globalization, we are designing economically competitive global cities to meet expectations, ignoring local natural inclinations. The global city needs connotation of the intrinsic cultural transfusion into the capitalist form.

When we design a new city, we generally have certain goals to meet. These goals are directed by the definition and description of the type of city we intend to develop, for example, a compact city, a smart city, an industrial city, etc. The definition generally contains goals regarding the hardware, i.e. housing and infrastructure needs, density targets and economic motivations. But what are generally compromised are the context development objectives. This results in similar looking cities with rows of concrete structures packed within the space as per requirements. The inherent contextual and cultural setting which identifies and gives an 'image to the city becomes secondary. According to Sen (2004) "cultural matters are integral parts of the lives we lead. If development can be seen as enhancement of our living standards, then efforts geared to development can hardly ignore the world of culture". In the absence of it, the people residing there do not identify with the city and thus the 'sense of belonging' slowly dissipates (the community becomes egocentric) and thus the inhabitants do not 'give back' to the city.

It is often argued that it is the people and the kind of activity happening there that gives the city its identity and culture. Thus, its image should develop organically with passage of time as it has happened with old cities. But the major difference between the evolution of old cities and new cities is that even the physical form of the city was previously developed organically, and this does not happen in new cities. Any type of activity or human interaction needs a particular type of physical space, and when this physical space itself cannot develop organically, the development of the culture or the image of the city becomes less flexible. For example, to sustain a vibrant street culture, the city needs to make provision for the volumetric cultural space (physical space, for example wide footpaths for vendors, shops and sitting areas, and competitive economic space) along the roads. Without such provisions, development of the vibrant street culture is likely not possible and in turn inherently impedes walkability.

Future cities would need a quintessential shift in thinking to provide contextual culture solutions to the neo-urban challenges. And now is probably the most suitable time to initiate this change. With the advent of Big Data and its integration with geo-spatial technologies, an enthusiasm for better understanding and managing cities with new and more extensive sources of data has emerged. Both urbanization and big data are unprecedented in their scope and can change irreversibly how cities will be run. This is currently generating a space for quantifying the culture and context of place. The prospect of using big data in urban planning is an "obvious opportunity to understand urbanism as a way of life". Despite this scope, the relationship between big data and urbanism is yet to be formalized. Since urban planning is more about unearthing how citizens behave in the physical environment, hence it is necessary to forecast these human behaviour chains, which is the fundamental capacity of big data analysis. However, many other computational issues associated with such large data sets need to be addressed. There is a need for conceptual frameworks that can resolve these existing dilemmas.

Ronita Bardhan

#### **Conflict of Interests**

The authors declare no conflict of interests.

#### Reference

Sen, A. (2004). Elements of a theory of human rights. *Philosophy and Public Affairs*, *32*(4), 315-356.

#### About the Authors



#### Dr. Luca D'Acci

Luca D'Acci is the Head of Urban Management and Climate Change of the Institute for Housing and Urban Development Studies at Erasmus University Rotterdam, and an Honorary Research Fellow at the University of Birmingham.



#### Dr. Tigran Haas

Tigran Haas is an Associate Professor and Reader of Urban Planning & Urban Design at the School of Architecture and the Built Environment at KTH Royal Institute of Technology. He is the Founder and Director of the Civitas Athenaeum Laboratory (CAL), Applied Social Science Research Platform at KTH and the Director of Graduate Studies in Urbanism.



#### Dr. Ronita Bardhan

Ronita Bardhan is an Assistant Professor at the Centre for Urban Science and Engineering at The Indian Institute of Technology Bombay. She holds a PhD in Urban Engineering and is also a member of the Council of Architecture in India and IEEE-GRSS.



#### Article

# Urban Gardening and Green Space Governance: Towards New Collaborative Planning Practices

Sofia Nikolaïdou <sup>1,\*</sup>, Tanja Klöti <sup>2</sup>, Simone Tappert <sup>2</sup> and Matthias Drilling <sup>2</sup>

<sup>1</sup>Centre of Social Morphology and Social Policy, Department of Social Policy, Panteion University of Social and Political Sciences, 17671 Athens, Greece; E-Mail: so\_nikk@hotmail.com

<sup>2</sup> Institute for Social Planning, Organisational Change and Urban Development, School of Social Work, University of Applied Sciences and Arts Northwestern Switzerland, 4053 Basel, Switzerland; E-Mails: tanja.kloeti@fhnw.ch (T.K.), simone.tappert@fhnw.ch (S.T.), matthias.drilling@fhnw.ch (M.D.)

\* Corresponding author

Submitted: 2 December 2015 | Accepted: 22 January 2016 | Published: 29 February 2016

#### Abstract

In the context of urban densification and central urban areas' lack of open spaces, new forms of small-scale urban gardening practices have emerged. These gardening practices respond to urban pressures and open new modes of green space governance, presenting alternative and multifunctional ways to manage and revitalise cities. Focusing on the case of Geneva, the article unfolds two levels of discussion. On the one hand—and with reference to the theorist Habermas—it examines how multiple actors with different interests interplay and cooperate with each other in order to negotiate over open space, while discussing implications for local politics and planning. On the other hand, it describes how these negotiations result in new, innovative, and hybrid forms of public green space. The main findings indicate emerging forms of collaboration, partnerships, and governance patterns that involve public and private sectors and increase participation by civil society actors. Cooperation amongst several interested groups and the collective reinvention of public urban spaces increase these spaces' accessibility for multiple users and actors, as well as present possibilities for alternative and diversified uses and activities. This might underline the hypothesis that future cities will be governed in less formalised ways, and that urban forms will be created through spontaneous, temporary, mobile, and adaptive negotiation processes.

#### Keywords

collaborative planning; green space governance; hybrid space; open green space; urban gardening

#### Issue

This article is part of the issue "Urban Forms and Future Cities", edited by Luca D'Acci (Erasmus University Rotterdam, The Netherlands), Tigran Haas (KTH Royal Institute of Technology, Sweden) and Ronita Bardhan (Indian Institute of Technology Bombay, India).

© 2016 by the authors; licensee Cogitatio (Lisbon, Portugal). This article is licensed under a Creative Commons Attribution 4.0 International License (CC BY).

#### 1. Introduction

Political and urban restructuring processes since the late 1960s have caused city transformations on different levels (Soja, Morales, & Wolff, 1983). Concerning the form and fabric of urban settlements, new sociospatial configurations have emerged, framed within the planning paradigm of urban growth and densification. These processes imply a change in planning approaches and in the meaning of urban open spaces, both of which are seen as highly important for sustainable urban growth (Ward Thompson, 2002). Open space, which embraces both public and private lands, has been intrinsically associated with the 'undeveloped' nature of open pieces of land—vegetated or not (e.g. green spaces, playgrounds, vacant lots, etc.)—and with a regular accessibility to the public. However, traditional open space strategies have generally related to publicly owned/managed open space that has been formally laid out for leisure and recreation. In light of new urban configurations and the changing social dynamics of urban space, conceptual and analytic attention has been given to the "access to space as a product of negotiations" (Hackenbroch, 2013, p. 38). On the socio-political level, this characterization of space as a product of negotiations indicates a shift towards collaborative space and land management decisions through civic participation and increased public-private partnerships. Thus, new practices of urban politics treat open space as a ground for diverse uses and forms of coalition amongst several stakeholders, putting it at the core of participatory governance and collaborative planning.

Urban gardening spaces—as one type of open space asset—are considered to promote civic engagement, collective empowerment, and communitybuilding (Glover, 2004; Rosol, 2010; Saldivar-Tanaka & Krasny, 2004; Tan Leon & Harvey, 2009). They are also considered productive spaces for sustainable agricultural activities (Drescher, Holmer, & laquinta, 2006; Pothukuchi & Kaufman, 1999). Because they combine city and nature, as well as the social and environmental aspects of gardening, urban gardening spaces have become increasingly recognised as productive and socially inclusive uses of open green spaces in cities (Firth, Maye, & Pearson, 2011; Holland, 2004). Consequently, urban gardening initiatives have been strongly advocated and supported by many public and private actors. Due to a scarcity of space, open green spaces compete with other potential uses of urban space like housing and business zones (Jim, 2004). They are treated as a valuable way to maintain and enable high quality densification of urban settlements, enhancing the attractiveness of the city within the context of increasing city competition. Alternative attempts to facilitate neighbourhood greening and nature within the city have been either temporary (Kulke et al., 2011), or have developed formal and informal green sites in all possible, remaining enclaves within compact areas (Jim, 2004). Further, postmodern lifestyles and "attitudes to nature and sustainability" (Ward Thompson, 2002, p. 59) are generating new and diversified demands for open green space. This suggests that the meaning of open green space is expanding; increasingly, open green space is recognised as central not only to the ecosystem, but also in the amelioration of urban living conditions (Arnberger, 2012), which it does by offering social services, fulfilling psychological needs of citizens (Chiesura, 2004; Germann-Chiari & Seeland, 2004), and developing and maintaining the quality of life in the city.

#### 2. Urban Space in Planning Paradigms

Thus far, urban planning-framed mainly by Rational

Theory—has been oriented towards the conventional, top-down model of comprehensive planning. Its most important function has been "to create a master plan which can guide the deliberations of specialist planners" (Altshuler, 1965, p. 186) and to systematically analyse, predict, and control urban development (Allmendinger, 2009). This rather planner-centric planning model has been widely criticised as rational and objective, anti-democratic, exclusive, and-in the positivist logic of cause and effect—apolitical, and, therefore, as neglecting the influence of society, as well as the values and meanings of the planning process. Moreover, its critics claim that it further disempowers stakeholders and ignores or exacerbates major societal problems, even creating new problems by not taking into account the social consequences of planning (Shannon, 1999).

In order to overcome these problems, emergent planning theories (for an overview, see Allmendinger, 2009; Fainstein & Campbell, 2012) were expected to become more inclusionary and consensus-based rather than expert-driven (McCann, 2001). The collaborative planning approach is one of these emergent theories, defining planning as an interactive and communicative process in which space utilisation and design issues are negotiated between different stakeholders (Harris, 2002). Its ideas are framed by Habermas' idea of communicative rationality, which seeks to realise objective decisions not through formal rationality, but through communication and agreement between individuals. Therefore, reason can be formed only through the negotiation of equally empowered and fully informed stakeholders in a free and open discourse (Habermas, 1981). Ideally, this negotiation leads to an intersubjective, mutual understanding, also referred to as consensus. Thus, all plans are a result of negotiation about values. Therefore, planning should stem from an open debate that achieves mutual understanding and, if possible, results in consensus (Innes, 1996). This collaborative turn emphasises the political aspects of planning, and sets forward a normative agenda for a more democratic, socially just, and sustainable urban planning. The foremost means to achieve these goals are public participation and deliberation in order to better link the system's logic (e.g. of the planning administration) with citizen's lifeworlds (Healey, 1992).

Collaborative planning originated in a time when society experienced a changing relationship between the state, economy, and civil society. Referred to as the shift from government to governance, political processes, structures, and actors were fundamentally transformed (Heeg & Rosol, 2007), as seen in the redistribution of political power from the state to private actors. Economic as well as civic stakeholders gained more influence, responsibility, and competency in planning processes (Swyngedouw, Moulaert, & Rodriguez, 2002) because collaborative planning pictures planning as a collaboration between state, economy, and civil society in the management of collective affairs. This development includes a broad opening of planning processes to non-state actors, as well as a turn towards local partnerships; the approach encourages participation of community organisations, local businesses, and residents, and transcends the separation between top-down and bottom-up activities (Elwood, 2002; Ghose, 2005). Therefore, according to Geddes (2006), this local partnership governance presents a new approach to democratic legitimacy and new possibilities for enhancing the capacity of local governance.

However, a critical approach to the so called democratisation of planning addresses the role of neoliberal policies and the repression of the state, which present a number of barriers to and complexities of participation (Elwood, 2002; Ghose, 2005). As Sullivan (2001) and McCann (2001) state, collaborative planning empowers, not only citizens, but also private capital, which often leads to a reproduction of the dominant model of economic development. This also includes the devolution of state responsibilities to citizens (Ghose, 2005), although not "accompanied by a parallel expansion in community organisations' power and influence in urban governance" (Elwood, 2002, p. 123). In this context, the outsourced provision and maintenance of urban green spaces to civil organisations and individuals illustrates how neoliberal policies influence planning processes. As Perkins (2009) shows, these organisations depend heavily on voluntary civic engagement since processes are characterised by state control over resources and reduced planning responsibilities. Furthermore, questions about interests and who controls the planning process are crucial (McCann, 2001) since those in power often reproduce social inequalities in terms of access to and power over spaces, especially when supporting informal and uneven decision-making processes. Although labelled "inclusive planning", collaborative and participative processes are often framed by an expert-driven agenda and their arrangement is pre-set by organising agencies. According to Geddes (2006), informal governance structures may profit civil organisations, but exclude local communities or nonorganised people who lack the necessary resources to participate (Elwood, 2002; Ghose, 2005). In this sense, the informality of the planning process reproduces existing inequalities (Swyngedouw et al., 2002) and seems to undermine democracy, legitimacy, and accountability (Geddes, 2006; Sullivan, 2001).

## 3. Urban Gardening in Transforming Cities: Changing Meanings, Hybrid Functions, and New Actors

Urban gardening is representative of this shift in the meaning and conception of planning practices, as well as the strategic importance of open green space in compact cities. It can be defined as a spatial concept that promotes small-scale open green spaces that are close to or within residential areas and characterised by their multifunctional uses. Its planning process is often determined by collaborations between public and civil society actors.

Two major, complementary issues arise from the emergence of urban gardening within the city, urging us to consider the changing conditions under which urban planning practices take place:

- New, adaptive, and flexible forms of urban gardening represent a shift in the meaning and function of open green space; these forms create new open green spaces of hybrid character (Nissen, 2008) that are characterised by:
- The temporary nature, flexibility, and adaptability of urban space. Urban gardening initiatives are often installed temporarily "on vacant lots and formerly or future built-up sites" (Fuhrich & Goderbauer, 2011, p. 53), where they serve recreational purposes and build green corridors, especially in areas with high structural density that lack open green space. They adapt to current spatial developments, represent social demands, and adjust to a site's existing physical conditions and local characteristics. They represent a flexible use of urban space that corresponds to dynamic and multiple activities as well as to the actual needs of the gardeners. Urban gardening initiatives constitute new ways to re-appropriate land through community, collective reactivation, and novel forms of governance (Altés & Serra, 2012).
- New, multiple functions are recognised and implemented. It is widely acknowledged that—apart from its contribution to food provision, biodiversity, nature, and related ecosystem services within the urban fabric—urban gardening can enhance socially sustainable urban development by supporting local capacity building and providing the possibility for a development that is socially inclusive (Fritsche, Klamt, Rosol, & Schulz, 2011).
- It creates economic value by contributing to the quality of a city's landscape (its location, scenic setting, built environment, quality of life, recreational value, image, and level of identification) and by qualitatively improving urban areas or upgrading neglected areas. As such, urban gardening initiatives may also influence real estate prices (Lossau & Winter, 2011). By realising different potential uses in a small area through civil engagement and public accessibility, urban gardens represent a new form of open green space in the city. However, urban gardening initiatives that aim to improve the liveability of an urban area or to upgrade it may also reinforce social inequalities in cities. Although urban gar-

dening initiatives adopt an environmental ethic, they implement a sustainable planning agenda of urban greening that may result in environmental gentrification, excluding politically and economically vulnerable groups from negotiations on access to urban green spaces (Checker, 2011; Hagerman, 2007). Thus, urban gardening initiatives to make the city greener through collaborative planning approaches may not produce benefits "that are universally enjoyed by all urban inhabitants" (Dooling, 2009, p. 630).

2) Collaborative planning practices in urban gardening projects reflect and enable new forms of urban governance and collaboration. According to Fritsche et al. (2011), slow real estate development or municipality budgetary difficulties open up possibilities for interim, temporary uses and new, collaborative partnerships. Since many urban gardening sites are on land that is not public property, and/or because the state lacks essential resources (such as professional knowhow, time, financial capital, etc.), development of these areas is highly dependent on the resources and engagement of non-state actors. Therefore, instead of state-led planning of urban garden sites, collaborative planning practices that involve various stakeholders in all levels of planning, design, use, and maintenance of the garden site have been applied. Andres (2013) argues that the weaker the planning authorities due to political, financial, or economic crises, the greater the possibilities for non-state actors to-at least temporarily-access and control urban spaces. In such situations, planning processes are more informal and disordered, and power relations are more fluid and complex. In this context, actors follow opportunistic as well as cooperative approaches to achieve their goals.

#### 4. Research Questions and Method

This examination of newer urban gardening initiatives in Geneva is embedded in a collaborative planning framework that incorporates negotiation-based interactions among stakeholders with participative forms of governance. Therefore, this research poses the following questions about current gardening practices and their impact on the production and re-appropriation of urban open green space: 1) How do emerging collaborative processes on new urban gardening initiatives affect the negotiation, functions, and governance of green space? 2) How are power and interests distributed amongst the different public and civic participants involved in the process? 3) To what extent are these initiatives linked to Geneva's current planning practices and urban open space policies? First, a literature review and document analysis were conducted in order to understand the general context of urban development and approaches towards open green spaces in Geneva. A broad definition of documents was applied, ranging from administrative documents (such as legal acts and spatial planning documents) to documents published by or circulated amongst particular gardening initiatives.

Second, to grant an in-depth understanding of current trends, several gardens were visited. For the aim of this small-scale, qualitative research project, the 'Jardins du Centre horticole Beaulieu' was chosen as a case-study representation of two current trends in Genevan urban gardening: municipal and bottom-up initiatives. It depicts new forms of cooperation between civil society, economic, and political-administrative actors, influencing new urban planning and green space governance.

Third, nine semi-structured interviews (and various informal conversations) were conducted with a total of eight interviewees. Of these interviewees, five were public actors who represented the municipality of Geneva (Service of Green Spaces, Unit of Community Action, Service Agenda21 for Sustainable Development, Department of Urban Planning), three represented civil society organisations involved in urban gardening projects (Equiterre, an association for sustainable development; Utopiana, an artistic non-profit organisation), and one represented the Jardins potagers de Beaulieu (Collective Beaulieu/Association les Artichauts). In order to identify initial themes and concepts from the data, as well as move from raw data to evidence-based interpretations, a thematic analysis was conducted. This was undertaken in two stages. The first stage dealt with the management, sorting, and synthesising of the data. The second with systematically interpreting the data in order to move from descriptive to explanatory accounts (Rubin & Rubin, 2005).

#### 5. Gardening Initiatives in the City of Geneva: Emerging Forms and Practices

## 5.1. Urban Gardening and Space Scarcity: Changing Forms and Conceptual Shifts

Ranked amongst the most competitive and economically attractive cities in the world, Geneva is an important city for international organisations and the banking sector. In its highly globalised context, the city seeks to attract not only capital and enterprises, but also new inhabitants. However, despite its abundant employment opportunities, strong migration, and population growth, the housing market's visible failure explains the imbalance in Geneva between the high number of jobs and the relatively low number of flats (Quincerot & Weil, 2009, pp. 13-15). In the midst of its most acute housing crisis, one of Geneva's top priori-

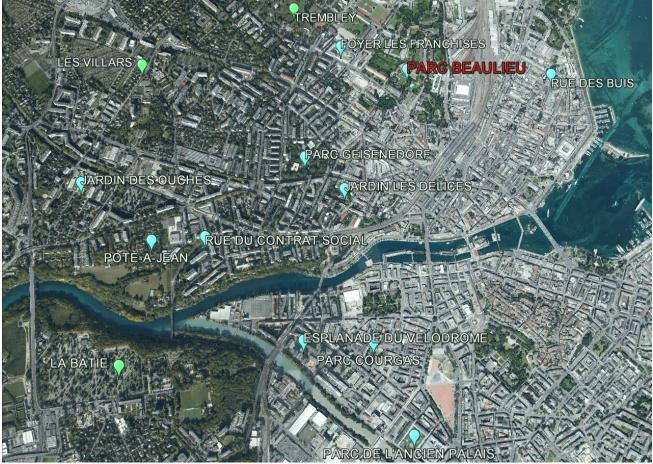


ties is the construction of new housing areas, which the city hopes to achieve through urban expansion and 'qualitative densification' of existing, built-up areas. Therefore, its dominant city-planning strategy aims to increase urban density while integrating green spaces into the urban landscape (Quincerot & Weil, 2009, p. 17). Under these circumstances, new forms of smallscale urban gardening practices have emerged as alternative methods for making dense urban cores greener; these practices have been labelled jardins potagers, plantages, or potagers urbains. Though these terms are not clarified as concepts or in practice, they are widely used to describe many of the urban gardening projects that have been reported in Geneva and neighbouring municipalities. They usually refer to small plots in inner, dense areas, located on private or cityowned land (vacant/unused plots or existing open green spaces) that can be easily and quickly reused.

The Geneva municipality contains around eleven new urban gardening projects; most of these projects have developed within the last 2–3 years (see Figure 1). Two main types of *jardins potagers* should be distinguished: municipal gardens that have developed on the local, neighbourhood scale within the framework of municipal social policies (mainly initiated by the Units for Community Action—UAC), and several bottom-up initiatives that have been widely supported by public action through new forms of participation and cooperation between civil society and political-administrative actors.

Whether as top-down or bottom-up initiatives, they appear to be new and flexible forms of urban gardening, for they respond to the long waiting lists for traditional allotment sites (family gardens) as well to the scarcity of open green space. Their general characteristics can be summarised as followed:

- a) small plots in inner areas (6–10m<sup>2</sup>)
- b) on public or private land (vacant/unused plots or existing green/open spaces—lawn front yards, parks etc.)
- c) accessible to all people from the surrounding areas (5–10 minutes by foot)
- allocated without rent or for a small, symbolic participation fee
- e) under a generally non-renewable one-two year contract
- f) long waiting lists for a plot, selection in order of preference (i.e. proximity to gardening site)



**Figure 1.** Urban gardening initiatives in the city of Geneva. Source: Google Maps, Nikolaidou, 2014. Green bullet: Family gardens (Jardins familiaux); Blue bullet: New urban gardening projects (Jardins potagers).

#### 5.2. Integration in the Local Policy Agenda: Urban Greening and Social Cohesion

Even though the jardins potagers are not at the centre of the municipal policy agenda, the city supports new forms of urban gardening initiatives, granting the initiatives some political recognition. Though not clearly specified, the term jardin potagers has been introduced more at the cantonal and less at the municipal level through strategic development plans and the policy agenda (Plan Directeur Cantonal 2030, Plan Directeur Communal 2020). Thereby, two main public action priorities, with a particular relevance to new urban gardening trends, can be distinguished. The first can be seen through promotion of the social dimension of public space policy. Perceived as part of the larger concept of social space, potagers urbains are considered part of the general development of collective and reappropriated spaces in the city that aim to foster proximity, social cohesion, and conviviality while also diversifying uses of unused space in the neighbourhood (Canton de Genève, 2013). Situated around housing areas, they may help improve quality of life and enhance urbanite social interaction and cohesion. The second priority is linked to nature and biodiversity. In order to support the city's goal to be a green city, the contemporary concept of "Nature in the city and biodiversity" (Quincerot & Weil, 2009, p. 175) is being developed in a wider territorial context in which new forms of territories and networks of open spaces unite nature, gardening, and urban development (Daune & Mongé, 2011). Among other uses, municipalities can use gardening spaces to develop a network of green open spaces through green wedges that penetrate urban core areas (pénétrantes de verdure) (Quincerot & Weil, 2009). Gardening spaces' multifunctional role of providing corridors for the preservation of nature, agriculture, and recreation in a diversified manner may especially help protect and improve the natural environment; this protection and improvement occurs in the context of increasing inner-city densification.

However, although the Neighbourhood Land Use Plans call for these aspects to be integrated, this intention has not been realized. Apart from the above mentioned strategic orientations at a cantonal level, jardins potagers have not been integrated in the land use plans. They've usually become spaces for negotiation, as well as for temporary and less formalised planning practices. The land is often used on a temporary basis, and projects are created on constructible land. The municipality's approach adapts to citizens' existing demands instead of imposing top-down initiatives. Therefore, the city examines each possible case and creates separate demands for each of them, following opportunistic and short-term strategies to recover unused land. In this context, urban gardening is conceived as a low-cost way to reactivate and maintain unused

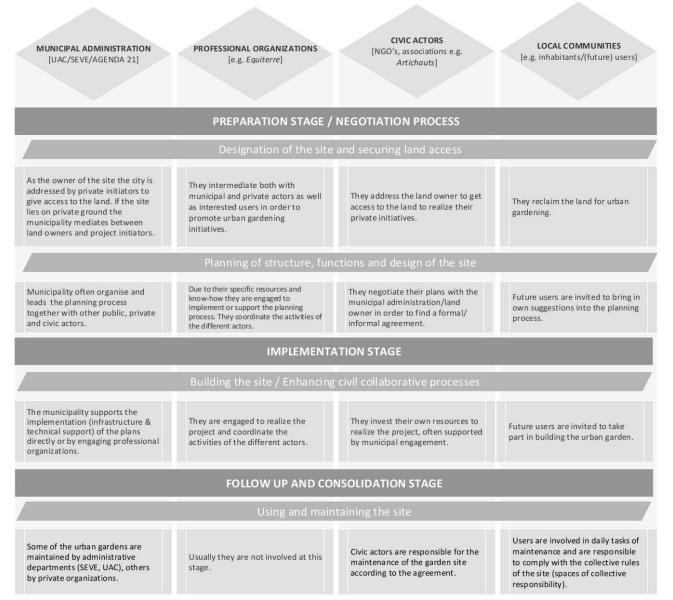
space in a way that carries a low risk of failure and can also be seen as an ad hoc 'upcycling' process of space (a reuse of the space by adding new value).

### 5.3. Increasing Collaborative Processes in the Negotiation of Space

The city of Geneva aims to increase citizen participation and collaborative planning in different forms and on various spatial levels. With its so called *contrats de quartiers* (district contracts), the city has implemented new forms of governance through stronger collaboration with civil organisations in order to meet the needs of its inhabitants (Quincerot & Weil, 2009). In the case of urban gardening, local partnerships and new collaborations have been developed in order to negotiate open space and increase participation. Such collaborative processes can involve public actors from different services in municipal administration, as well as non-state actors like non-profit associations, grassroots movements, and other civil society representatives or private actors.

The City of Geneva usually structures public involvement in urban gardening projects through the different units and services of municipal administration: Units for Community Action that are mainly in charge of municipal gardens (UAC-Unité d'Action Communautaire, Département de la Cohésion Sociale), Service of Green Spaces (SEVE-Service des espaces verts, Département de l'environnement urbain et de la sécurité), Service Agenda 21-Sustainable City (Ville Durable), and Municipal Property management (Gérance immobilière municipal) of the Department of Finance and Housing (Département des finances et du logement). In addition, the municipality seeks external help to implement urban gardening initiatives; nonprofit organisations are becoming major channels for the development of participative urban gardening projects. They advise and support the municipality in developing and actively promoting urban gardening projects. This feeds directly into the municipal approach of adapting to the existing demands of citizens by embracing a participatory approach. Future users are encouraged to rethink their roles in a co-modified collective space and to establish a cooperative structure among users; while the municipality makes use of the knowledge and expertise of non-profit organisations. The range of stakeholders and the roles these stakeholders play in the negotiation of space are shown in a three-stage collaborative process (see Figure 2).

Nevertheless, in a context of space scarcity, where access to land is most important, the negotiation of space and governance patterns often takes place through informal processes. According to the municipal administration, there is an infinite potential to support urban gardening projects in the inner-city area because land can be made available by re-activating and maintaining unused space (front yards of block of flats, parks,



**Figure 2.** The different collaborative processes in urban gardening and negotiation of space in Geneva: Building consensus among actors. Source: Authors.

and vacant land). However, no accurate policy document or inventory of vacant land sets out the potential land available for urban gardening. Existing documents managed by the municipal property service (*Gérance immobilière*) do not point out the overall possibilities for open green space; there is a wide variety of unused land. For example, front yards of private buildings may be vacant land that has not necessarily been registered. Therefore, the city examines each possible case and demand for urban gardening separately and rather haphazardly, following opportunistic and short-term strategies that align with densification strategies.

Thus, urban gardening initiatives are considered flexible and barely formalised forms that adapt to the lack of open green space in the dense urban core with a more temporal land-use dimension. New projects are often created on land that is classified as constructible, but is still undeveloped. The land might be informally classified as agricultural in order to create short-term urban gardens (2-3 years), but also be constructible until used for residential or other urban projects. Some urban gardening projects are not based on contracts. Instead, deals are based on mutual trust between users and land owners for the municipal services (contracts of confidence with private owners, NGOs, and/or municipalities as intermediates to guarantee that there will be no conflicts-i.e. in regards to noise, dirt, a healthy and safe living environment, etc.). The municipality gives priority to the front yards of flats (pelouses) and unused urban spaces rather than parks or other green areas that already have a public use. Though land can be either private or public (municipal), front yards are mainly privately owned, which complicates negotiation processes; attempts to reach a contract of confidence become time-consuming. Here, the municipality mediates to facilitate negotiation processes and guarantee the safe use of the space. Urban gardening is considered a short-term and low-cost land management approach that optimises vacant land use through production and greening and reduces the risk of failure.

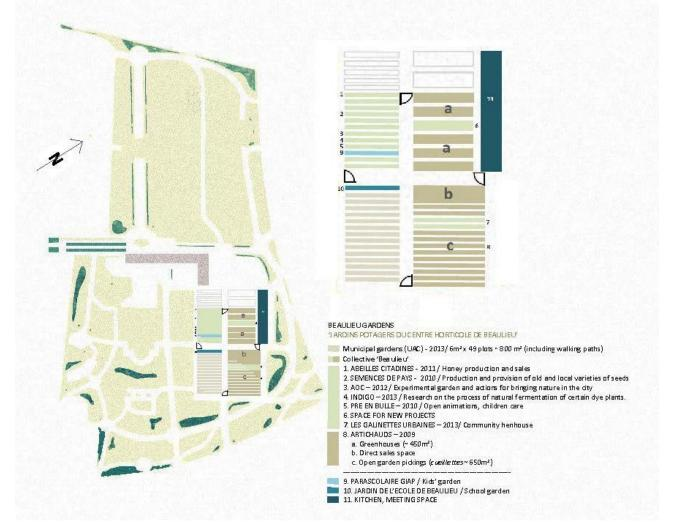
#### 6. The Case of 'Jardins Potagers de Beaulieu': Emerging Public and Civic Partnerships and Hybrid Forms of Green Space Governance

#### 6.1. Food Re-Localisation and Social Connectivity

The Beaulieu project is situated in the former horticultural centre of the Municipal Service of Green Spaces, which was transformed into an urban gardening site after the Municipal Service of Green Spaces moved its operations to another area. Located in a central and densely populated residential district (between the districts of *Cropettes* and *Grand Pré*), the site has a total surface of approximately 9,300m<sup>2</sup>, and is part of a greater park that extends over 65,300m<sup>2</sup> of land (Ville de Genève, 1993).

This particular case is illustrative because it combines two different types of urban gardening initiatives, involving multiple users and actors from the municipality and civil society/business who collaborated to resurrect the abandoned public land and its existing resources for urban gardening. More specifically, some of Beaulieu's abandoned, ground-level beds and greenhouses have been allocated to citizens who participate in a *Municipal garden initiative*, as well as to several associations and external users—like schools—that take part in the *Collective Beaulieu* (see Figure 3).

Municipal gardens are developed under the authority of the Units for Community Action UAC and the framework of neighbourhood-oriented social policies. This type of garden, also called citizens' gardens (*potagers citoyens*), is open to all inhabitants of the district who are interested in applying for a plot. All users have



**Figure 3.** The Beaulieu Gardens: Multiple actors and functions. Source: Nikolaidou, 2014 (based on a map image layer of the park, Ville de Genève, 1993, p. 27).

their own plot (49 parcels of 6m<sup>2</sup> in a total of 800m<sup>2</sup> including pathways), receive all the necessary water, tools, and support to start and maintain their garden. Plots are allocated only to neighbourhood residentsthose who live within a close distance-under a nonrenewable contract for two years. Residents pay no rent, only a reimbursable participation fee that guards against any damages that may occur in the garden. The plots have no fencing, and can be used by an individual, a family, or shared between more than one person. The UAC is responsible for the operation and surveillance of the site. According to UAC representatives, the gardens are highly diversified in terms of the social mixture of caretakers (e.g. high, middle, and lowincome residents, multi-ethnic, intergenerational etc.). The UAC's main aims are 'strengthening community life and creating a social space for interaction, contact and creativity for the inhabitants of the nearby neighbourhoods' (Interviews with Municipal Service UAC) through the gardens. The project's growing popularity has created a long waiting list; approximately 200 residents wish to join Beaulieu gardens.

Gardens run by bottom-up initiatives combine educational, food-activist, and market-oriented activities towards Community Supported Agriculture (CSA or ACP—Agriculture Contractuelle de Proximité) and short food chain networks. These initiatives are currently represented by the Collective Beaulieu and one school (School of Beaulieu). The Association Artichauts, the most important actor in Beaulieu, occupies the largest amount of land, including greenhouses and hotbeds. The association produces certified organic plants (200,000 seedlings per year), which are sold to 9-10 bigger farms and cooperatives in the agglomeration. All of their clients are working with CSA bio baskets, which are delivered to urban dwellers. At the same time, Artichauts provide local, organic, fresh vegetables on the local neighbourhood-scale through open garden pickings. During the sale, all residents and passers-by are welcome to collect vegetables straight from the plant, weigh them, and leave payment in a box. The garden also serves as a green meeting space, which hosts several activities and neighbourhood events and supplies gardening information and materials. The association Artichauts, together with Pré en Bulle, works regularly with schools and community centres to put on educational events that enhance public awareness, knowledge, and participation in nature conservation.

## 6.2. Negotiation Process, Space, and Governance Patterns: The Power of Informality

Since the relocation in 2008 of the Beaulieu horticultural site of SEVE to another area, and shortly after the evacuation of the site, several civil-society actors involved themselves in the area's re-vitalisation, all claiming the empty and unused space to perform their activities. In 2009, SEVE (which manages the former horticultural centre) allocated *Artichauts* some of the site's old greenhouses in response to the non-profit's request for space in which to grow plants. Shortly thereafter—in 2010—*Artichauts* and *Pré en bulle*, in cooperation with other cooperatives, co-founded the *Collective Beaulieu* without official direction from the municipal authorities. In the context of anticipated renovations of the abandoned park, this group proposed to the municipality a collaborative project that would aim to foster urban garden development and related diversified activities in the former horticultural centre.

Though the municipality initially reacted with disbelief and scepticism, the project was fated to succeed. Municipal support was finally obtained in 2010, primarily because the general public seemed to favor the Collective's proposal because it would enrich the surrounding neighbourhoods. Using the existing infrastructure, the project aimed to provide a green and versatile space for neighbourhood residents, integrate relations with nature, and meet the needs of sustainable local food production by promoting proximity farming activities and food sovereignty (Collectif Beaulieu, 2010; Pré en Bulle, 2008). SEVE and UAC were the two major municipal actors that actively supported the establishment of urban gardening in the Beaulieu Park, which they demonstrated by contributing financially. SEVE embraced the idea because the "proposed activities were consistent with the goals of preserving the agricultural history and the horticultural heritage (greenhouses) of the Park Beaulieu. At the same time it was considered as a way to penetrate greenery in the urban fabric" (Interview with SEVE). Likewise, according to UAC, the proposal was compatible with the municipal community gardens that already existed nearby, and could "steer a society's demand for urban gardening by improving the quality of life of the surrounding neighbourhood". Therefore, after a slow decision-making process, the UAC municipal garden was integrated into the site in 2013.

Beaulieu depicts new forms of space governance through collaboration and partnerships between public and private actors. Examining the Beaulieu negotiation process, several characteristics of planning through debate (Healey, 1992) can be revealed. The involved actors have different perceptions of proximity and different motivations about urban agriculture and urban gardening; they also have different organisational and governance models. On the one hand, the municipality seeks proximity with citizens and to promote social contact and cohesion. On the other, associations in Beaulieu are linked with proximity agriculture networks, community-supported agriculture farms, cooperatives, and customers. Though driven from different conceptions of locality and proximity, experience shows that both initiatives (Collective Beaulieu and the UAC gardens) can be successfully related, and that both parties can agree on a collective vision about sharing a common space. From a perspective of communicative rationality (Habermas, 1981), the actors established a mutual understanding about how to use the site; they promoted the normative ideas of sustainable production, protection of nature, and social cohesion as a consensual ground for their various actions. Thus, Beaulieu is a place where multiple and diverse user groups with compatible and complementary uses coexist, reclaim, co-modify, and revive an abandoned horticultural centre by installing various gardening projects and creating community space. It shows that mobilising various non-state stakeholders with the support of public authorities can produce a successful combinationsuccessful in the sense of linking the logic of the planning administration with the lifeworlds of activists, as well as surrounding neighbourhood (Healey, 1992).

The deliberative approach adapted in the Beaulieu case is embedded in a governance mode of collaboration: though primarily derived as a bottom-up initiative, the strong inter-dependence between public and civic actors questions the dichotomy between bottomup and top-down approaches. It allows the utilisation of the different potentialities and capabilities of various stakeholders (Elwood, 2002; Ghose, 2005). In this sense, Beaulieu may be characterised not as a struggle between the 'ones above and the others below', but rather as a collaboration between state, economy, and civil society in the management of their collective affairs. However, both parties depend on each other: the Collective Beaulieu's cooperation with public actors, under the active support of municipal administrative actors, is a win-win situation—the project would likely have failed without this synergy. But when this synergy is added to the already existing monetary connections between the Collective and the municipality (Ernwein, 2014), the Collective and its associations clearly cannot be pictured as financially autonomous. This means that the Collective relies on municipal support, which might jeopardise (or marginalise) Collective members' roles and interests in the decision-making process. On the other hand, the municipality's negotiations must end in mutual benefit in order for the municipality to make use of public land. Therefore, this project is also a way "to maintain and manage the communal land with minimal cost" (interview with SEVE). In other words, the local partnership governance (Geddes, 2006) allows the state to prove its democratic legitimacy and its capacity for administrative control in a context of urban challenges (Quincerot & Weil, 2009). However, the municipality collaborates via informal processes that are based on mutual commitment rather than on official contracts. The administration of garden operations typically requires the SEVE to partner with local community groups, giving them permission to access the land. These informal contracts of confidence reveal an alternative governing structure that links several actors, interests, and perspectives through multi-actor decision-making.

As many critiques of Habermas' communicative theory have stated, there is no such thing as a discourse that is free of power (Flyvbjerg, 1998). Therefore, the result of the deliberative process in Beaulieu must be considered the outcome of power struggles. The Collective Beaulieu substantially widened its influence, responsibility, and competencies through the process, and was able to claim the status of a powerful actor. Contrarily, the other gardeners cannot exercise power, neither through debate nor structure. The restriction of gardeners' contracts to two years creates a constant flux of gardeners; additionally, gardeners' interests are not organised, but only represented by UAC. While access to the site is widely distributed to all Genevan residents, actors with institutional, personal, and financial capital have exclusive power over the space.

#### 6.3. The Shifted Meanings and Functions of Open/Green Space

As discussed in the theoretical part of this article, new forms of urban gardening can mainly be described within the framework of re-using and re-appropriating open green space and vacant land. These new, adaptive, and flexible forms of green space governance represent a shift in the meanings and functions of urban open green space, presenting new possibilities for urban development. In a compact urban context that lacks open spaces, green spaces can be re-configured and readjusted to serve multiple and diversified uses while the size and location of urban gardens are debated. The temporariness, flexibility, and adaptability that characterise these emerging garden types contribute to the formation of the hybrid character of open spaces. This hybridisation of space opens the accessibility and usability of public resources (Nissen, 2008) to a variety of new uses and users, as well as the interactions between them. Based on the Beaulieu example, we've noticed that a formerly derelict public green space to which persons have limited access, such as the Beaulieu's empty horticultural centre prior to creation of the collective gardens, can be transformed from a single-use (horticultural and nursery production) and single-actor space (SEVE managed the space) to a free-access, multi-user, multi-actor, and multi-functional space.

Since they have different perceptions, interests, and motivations, the various actors involved use different terms for urban gardening. Thus, the negotiation of space is also a negotiation of the space's meaning. Notwithstanding the differences and sometimes the divergence of views among actors and users, the gardening space displays complementary perceptions of urban gardening's role and its multiple functions. By combining social, economic, and ecological aspects with alternative agri-food networks, this public garden-

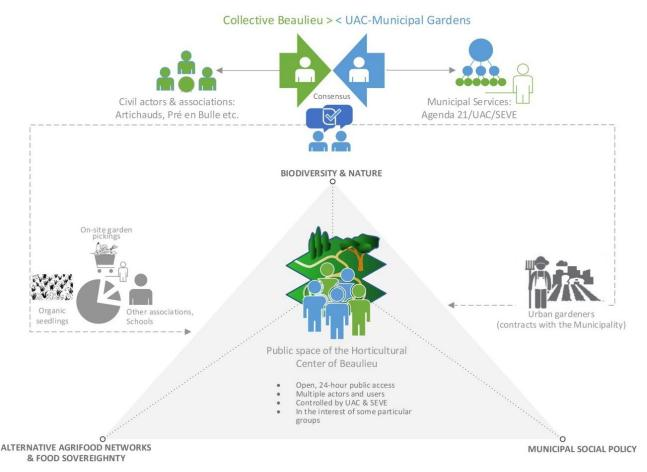


ing space represents the diversified role of a shared public space (see Figure 4). Through the threefold interest that was realised in Beaulieu (ecological, social, and economic), an agenda of sustainable and integrated development can be identified. This hegemonic discourse of urban development frames the activities on site while excluding those ideas that do not suit the dominant agenda. The common perception that Beaulieu, a formerly derelict horticultural site, has been transformed into a sustainable project of urban development must therefore be challenged, particularly through concerns of environmental gentrification. We should ask the questions, "What could have been done instead of the actualized garden project (e.g. an autonomous youth centre, allotment garden site, or an industrial use-or even no use at all), and who is allowed to access the urban space or has been excluded through informal negotiation processes on urban green space (Checker, 2011; Dooling, 2009)?"

#### 7. Conclusion

The research shows that current trends in urban gardening initiatives reflect a shift in the terms and concepts of emerging forms of urban gardening. As a consequence of evolving social conditions and urban restructuring processes (densification), changing and more adaptive forms of urban gardening are emerging through the use (re-use) of remnant or derelict public spaces at the local neighbourhood level. Thus, spacious forms of urban gardening are not supported, giving rise to small-scale, more flexible, informal, and adaptive forms. These initiatives spring from the city's broader efforts to improve sustainability and social inclusion in neighbourhoods through green space governance.

The main findings show that weaknesses can be found mainly in the long-term viability of the projects and their integration in planning practices. Although the Genevan city administration supports these initiatives and broad collaborations with bottom-up actors, there exists no clear, specific strategy or overall plan to promote urban gardening through concrete policies or explicit regulations. Apart from some strategic orientations, a long-term vision for these initiatives could be seriously obstructed by reluctance to designate urban gardening as a special land use in zoning plans and other planning documents. Thus, these initiatives are small-scale, sporadic projects that involve informal



**Figure 4**. The Beaulieu example for new collaborative planning practices and the creation of hybrid forms of public space. Source: Authors.

practices of negotiation and access to land. Urban gardening appropriately depends on urban density, and adapts to a given situation of low land availability and slow real-estate development; it is also a quick way to re-activate public space. At the same, as short-term land management practices, urban gardening preserves the attractiveness of vacant land for any kind of future real estate or alternative development while impeding a long-term use of space for food-growing. Therefore, urban gardens provide the means to adaptively reuse temporary open/green space as long as they can be removed for future development of the land.

Whether as top-down, bottom-up, or mixed initiatives, regulated or less formalised, these new forms of urban gardening depict new forms of participation and cooperation between civil society and politicaladministrative actors in urban governance. Beaulieu provides a vivid example of an innovative and alternative area of experimentation that has created hybrid forms of urban gardening and green space governance. New socio-economic functions and transactions take place under emerging collaborative governance structures and changing planning practices. It offers the possibilities of synergies, exchange platforms, and meeting spaces when occasional on-site product collection and sales are permitted-an active way to gather surrounding residents and engage them in participation. It presents a new, multifunctional way to manage and revitalise vacant open space while still giving citizens-through a consensus-orientated approach to urban planning and governance-the right to re-use the public space.

In one way, through their more informal and ad hoc negotiation processes, these gardens represent a new form of citizen participation and a less actively engaged public sector. From a governance perspective, the distinction between top-down and bottom-up approaches is not a suitable one; practices must be conceived as a two-way collaborative process. However, although the municipalities aim to strengthen citizens' involvement and responsibility by allowing them to access land and by granting diversified activities to multiple users, they maintain a certain degree of municipal control in the decision-making process. Therefore, two contradictory trends emerge: the governance of urban space is characterised by less state responsibility and activity. The space is no longer fully managed by the municipality, yet it is still controlled by a range of municipal services. In this way, the municipality presents the possibility of interim, temporary uses; citizen participation; and grassroot involvement "quick and non-bureaucratically" (Kulke et al., 2011, p. 222). It builds a consensus and a winwin situation for all stakeholders, but still regulates/controls the (temporary) use of vacant spaces. Besides, the temporary nature of these initiatives may be exclusive and provide short-term benefits for a few people instead of long-term outcomes for society.

Therefore, rather than insisting on the dualism of either top-down or bottom-up strategies, a special significance should be placed on how new modes of open space governance on new urban gardening initiatives depend on informal collaboration amongst different actors. This means that the governance debate should take into account inherent power relations between different actors when negotiating governance principles.

Even in the absence of prolonged planning procedures, these changing forms of urban gardening initiatives can influence future landscapes and synergies; they may be a promising area for cooperation on the local and policy level. They merge the social and environmental aspirations of several users and stakeholders with new forms of green or innovative, temporary use of the land. Yet the economic perspective on market-oriented possibilities for the site should not be underestimated; special attention should be given to food security aspects of the initiative that are associated with alternative, local food distribution networks. Cooperation amongst interested groups and collective reinvention of public urban space can increase the space's accessibility to multiple users and actors, as well as its alternative uses, activities, and perspectives. Collective practices that stimulate the use of public and private space should be encouraged so that urban environmental management may be enhanced and so that a more permanent and sustainable use of vacant lots may be facilitated. It is a question for further research how sustainable, new forms of urban gardening can influence policies at the local and national level, and whether these new governing structures are central in shifting new urban gardening and urban agriculture paradigms in urban planning paradigms.

#### Acknowledgments

This article is based on original fieldwork that was conducted by Sofia Nikolaidou during a short term scientific mission, partially funded by a STSM Grant from the COST Office (COST Action-TU 1202: Allotment Gardens in European Cities). Supported by the Institute for Social Planning in Basel (University of Applied Sciences and Arts, Northwestern Switzerland), the overall research is part of the project within the COST-Action entitled, "Future Scenarios of Allotment Gardens in the context of increasing urban densification and urban open space policies", which is financed by the State Secretariat for Education, Research and Innovation SE-RI. The authors would also like to thank all the people who were interviewed in the field and the anonymous referees who provided constructive comments that improved the manuscript.

#### **Conflict of Interests**

The authors declare no conflict of interests.



#### References

- Allmendinger, P. (2009). *Planning theory* (2nd ed.). Houndsmill and New York: Palgrave Macmillan.
- Altés, A., & Serra, M. (2012). Latent spaces in the city: Hybrid practices in the urban realm. In D. Babalis (Ed.), Chronocity: Sensitive interventions in historic environment (pp. 24-26). Firenze, Italy: Alinea editrice, s.r.l.
- Altshuler A. (1965). The goals of comprehensive planning. *Journal of the American Institute of Planners*, *31*(3), 186-195.
- Andres, L. (2013). Differential spaces, power hierarchy and collaborative planning: A critique of the role of temporary uses in shaping and making places. *Urban Studies*, *50*(4), 759-775.
- Arnberger, A. (2012). Urban densification and recreational quality of public urban green spaces: A Viennese case study. *Sustainability*, 4(4), 703-720.
- Canton de Genève. (2013). Plan directeur cantonal 2030. A14: Promouvoir de nouvelles formes de jardins familiaux et encourager la création de plantages. Geneva, Switzerland: République et Canton de Genève.
- Checker, M. (2011). Wiped out by the "greenwave": Environmental gentrification and the paradoxical politics of urban sustainability. *City & Society, 23*(2), 210-229.
- Chiesura, A. (2004). The role of urban parks for the sustainable city. *Landscape and Urban Planning*, *68*(1), 129-138.
- Collectif Beaulieu. (2010). *Projet Beaulieu*. Retrieved from www.preenbulle.ch/files/projet\_collectif\_beau lieu\_2010.pdf
- Daune, L., & Mongé, N. (2011). L'agriculture urbaine, un fondement dans le projet de territoire. *Urbia—Les Cahiers du développement urbain durable, 12,* 85-106.
- Dooling, S. (2009). Ecological gentrification: A research agenda exploring justice in the city. *International Journal of Urban and Regional Research*, *33*(3), 621-639.
- Drescher, A., Holmer, R., & laquinta, D. (2006). Urban homegardens and allotment gardens for sustainable livelihoods: Management strategies and institutional environments. In B. M. Kumar & P. K. R. Nair (Eds.), *Tropical homegardens: A time-tested example of sustainable agroforestry* (pp. 317-338). Dordrecht, The Netherlands: Springer.
- Elwood, S. (2002). Neighborhood revitalisation through 'collaboration': Assessing the implications of neoliberal urban policy at the grassroots. *GeoJournal, 58,* 121-130.
- Ernwein, M. (2014). Framing urban gardening and agriculture: On space, scale and the public. *Geoforum*, *56*, 77-86.
- Fainstein, S., & Campbell, S. (2012). Introduction: The structure and debates of planning theory. In S. Fain-

stein & S. Campbell (Eds.), *Readings in planning theo*ry (pp. 1-20). West Sussex: Wiley-Blackwell.

- Firth, C., Maye, D., & Pearson, D. (2011). Developing "community" in community gardens. *Local Environ*ment, 16(6), 555-568.
- Flyvbjerg, B. (1998). *Rationality and power: Democracy in practice*. Chicago: University of Chicago Press.
- Fritsche, M., Klamt, M., Rosol, M., & Schulz, M. (2011). Social dimensions of urban restructuring: Urban gardening, residents' participation, gardening exhibitions. In W. Endlicher, P. Hostert, I. Kowarik, E. Kulke, J. Lossau, J. Marzlff, E. Van der merr . . . G. Wessolek (Eds.), *Perspectives in urban ecology* (pp. 261-296). London: Springer.
- Fuhrich, M., & Goderbauer, E. (2011). Urban restructuring: Making 'more' from 'less'. In B. Müller (Ed.), *Urban regional resilience: How do cities and regions deal with change* (pp. 49-58). Berlin: Springer.
- Geddes, M. (2006). Partnership and the limits to local governance in England: Institutionalist analysis and neoliberalism. *International Journal of Urban and Regional Research*, *30*(1), 76-97.
- Germann-Chiari, C., & Seeland, K. (2004). Are urban green spaces optimally distributed to act as places for social integration? Results of a geographical information system (GIS) approach for urban forestry research. *Forest Policy and Economics*, *6*(1), 3-13.
- Ghose, R. (2005). The complexities of citizen participation through collaborative governance. *Space and Polity*, 9(1), 61-75.
- Glover, T. (2004). Social capital in the lived experiences of community gardeners. *Leisure Sciences*, *26*(2), 143-162.
- Habermas, J. (1981). *Theorie des kommunikativen handelns*. Frankfurt: Suhrkamp Verlag.
- Hagerman, C. (2007). Shaping neighbourhoods and nature: Urban political ecologies of urban waterfront transformations in Portland, Oregon. *Cities*, 24(4), 285-297.
- Harris, N. (2002). Collaborative planning: From theoretical foundations to practice forms. In P. Allmendinger M. & Tewdwr-Jones (Eds.), *Planning futures: New directions in planning theory* (pp. 21-43). London: Taylor & Francis.
- Hackenbroch, K. (2013). Negotiating public space for livelihoods: About risks, uncertainty and power in the urban poor's everyday life. *Erdkunde*, *67*(1), 37-47.
- Healey, P. (1992). Planning through debate: The communicative turn in planning theory. *The Town Planning Review*, *63*(2), 143-162.
- Heeg, S., & Rosol, M. (2007). Neoliberale Stadtpolitik im globalen Kontext. Ein Überblick. Prokla: Zeitschrift für kritische Sozialwissenschaft, 37(4), 491-509.
- Holland, L. (2004). Diversity and connections in community gardens: A contribution to local sustainability. *Local Environment*, 9(3), 285-305.
- Innes, J. E. (1996). Planning through consensus building:

A new view of the comprehensive planning ideal. *Journal of the American Planning Association*, *62*(4), 460-472.

- Jim, C. Y. (2004). Green-space preservation and allocation for sustainable greening of compact cities. *Cities*, 21(4), 311-320.
- Kulke, E., Brammer, M., Otto, B., Baer, D., Weiß, J., & Za-kirova, B. (2011). Urban economy. In W. Endlicher, P. Hostert, I. Kowarik, E. Kulke, J. Lossau, J. Marzlff, E. Van der merr . . . G. Wessolek (Eds.), *Perspectives in urban ecology. Studies of ecosystems and interaction between humans and nature in the metropolis of Berlin* (pp. 196-230). London: Springer.
- Lossau, J., & Winter, K. (2011). The Social construction of city nature: Exploring temporary uses of open green space in Berlin. In W. Endlicher, P. Hostert, I. Kowarik, E. Kulke, J. Lossau, J. Marzlff, E. Van der merr... G. Wessolek (Eds.), *Perspectives in urban ecology. Studies of ecosystems and interaction between humans and nature in the metropolis of Berlin* (pp. 333-346). London: Springer.
- McCann, E. J. (2001). Collaborative visioning of urban planning as therapy? The politics of public-private policy making. *Professional Geographer*, *53*(2), 207-218.
- Nikolaidou, S. (2014). Emerging forms of urban gardening in Geneva (STSM Report). Basel, Switzerland: Urban Allotment Gardens. Retrieved from www.urban allotments.eu/fileadmin/uag/media/STSM/STSMRep ort\_SN.pdf
- Nissen, S. (2008). Urban transformation from public and private space to spaces of hybrid character. *Sociolog-ickyčasopis*, 44(6), 1129-1149.
- Perkins, H. A. (2009). Out from the (green) shadow? Neoliberal hegemony through the market logic of shared urban environmental governance. *Political Geography, 28*(7), 395-405.
- Pothukuchi, K., & Kaufman, J. L. (1999). Placing the food system on the urban agenda: The role of municipal institutions in food systems planning. *Agriculture and Human Values*, *16*, 213-224.

- Pré en Bulle. (2008). *Projets enfants: Volet 2 du projet Beaulieu*. Geneva: Pré en Bulle. Retrieved from www.preenbulle.ch
- Quincerot, R., & Weil, M. (2009). Genève 2020: *Plan directeur communal de la Ville de Genève*. Genève: Ville de Genève.
- Rosol, M. (2010). Public participation in post-Fordist urban green space governance: The case of community gardens in Berlin. *International Journal of Urban and Regional Research*, *34*(3), 548-563.
- Rubin, H. J., & Rubin, I. S. (2005). *Qualitative interview-ing: The art of hearing data*. London: Sage.
- Saldivar-Tanaka, L., & Krasny, M. (2004). Culturing community development, neighborhood open space, and civic agriculture: The case of Latino community gardens in New York City. *Agriculture and Human Values*, *21*, 399-412.
- Shannon, M. A. (1999). Moving from the limits and problems of rational planning toward a collaborative and participatory planning approach. In P. Glück, G. Oesten, H. Schanz, & K. R. Volz (Eds.), *EFI Proceedings 30: Formulation and implementation of national forest programmes* (pp. 139-151). Finland: European Forest Institute.
- Soja, E., Morales, R., & Wolff, G. (1983). Urban restructuring: An analysis of social and spatial change in Los Angeles. *Economic Geography*, 59(2), 195-230.
- Sullivan, H. (2001). Modernisation, democratisation and community governance. *Local Government Studies*, 27(3), 1-24.
- Swyngedouw, E., Moulaert, F., & Rodriguez, A. (2002). Neoliberal urbanisation in Europe: Large-scale urban development projects and the new urban policy. *Antipode*, *34*(3), 542-577.
- Tan, L. H. H., & Harvey, N. (2009). "Community in bloom": local participation of community gardens in urban Singapore. *Local Environment*, 14(6), 529-539.
- Ville de Genève. (1993). *Les parcs de Genève. 125 ans d'histoire*. Genève: SEVE.
- Ward Thompson, C. (2002). Urban open space in the 21st century. *Landscape and Urban Planning*, *60*, 59-72.

#### About the Authors



#### Dr. Sofia Nikolaidou

Sofia Nikolaidou is an urban and regional planner and research associate at the Centre of Social Morphology and Social Policy (Panteion University). She received her PhD in 2012 from the School of Architecture, Department of Urban and Regional Planning (National Technical University of Athens). Her research and teaching topics cover spatial planning and new approaches to sustainable urban development, with particular focus on urban sprawl, urban-rural relationships, local development, and green space governance.



#### Tanja Klöti

Tanja Klöti studied at the University of Fribourg (Switzerland), and concluded 2014 with a Masters in Social Sciences. Currently, she is employed at the Institute for Social Planning, Organizational Change and Urban Development as a junior researcher and teacher. Her research focus lies in social urban development, participative urban planning, and urban spatial policy.



#### Simone Tappert

Simone Tappert holds a master degree in Social and Cultural Anthropology (University of Vienna) and Applied Social Research (Trinity College Dublin). Since 2012 she has worked as a researcher at the University of Applied Sciences Northwestern Switzerland in the field of social planning and urban development. Her research interest is in urban and social planning in European cities, with a particular interest in gender and qualitative research methods.



#### Dr. Matthias Drilling

Matthias Drilling is Head of the Institute Social Panning, Organisational Change and Urban Development. He studied Geography and finished a Master in Spatial Planning at the Swiss Federal Institute of Technology (ETH) in Zürich. His research and teaching focuses on sustainable urban development and urban democratic action. He is reviewer for the DFG, Swiss National Foundation SNF, German Academic Exchange DAAD and several Ministries and Departments in Switzerland and Germany. He is also head of the neighbourhood research network of the German Geographical Society.



#### Commentary

### Planning for Planet or City?

#### Mark Davidson

Geography Department, Clark University, MA 01610, Worcester, USA; E-Mail: mdavidson@clarku.edu

Submitted: 17 February 2016 | Accepted: 18 February 2016 | Published: 3 March 2016

#### Abstract

If we now live with a planetary urban process (Brenner & Schmid, 2015a), the very idea of "future cities" must be brought into question. Indeed, we might ask whether urban planning has morphed into planetary planning, with its primary charge being the construction of vast networks of urban systems coordinating a global capitalist process. This commentary cautions against such over-extended theories of urbanization and related planning practices. Although global capitalism has engendered profound spatial changes, the concept of the city remains a crucial social and political idea. By outlining the continued centrality of the city to social and political life, the commentary argues for a democratic evaluation of the urban form in order to plan for, and realize, more just cities.

#### Keywords

future cities; urban forms; urban planning; urbanization

#### Issue

This commentary is part of the issue "Urban Forms and Future Cities", edited by Luca D'Acci (Erasmus University Rotterdam, The Netherlands), Tigran Haas (KTH Royal Institute of Technology, Sweden) and Ronita Bardhan (Indian Institute of Technology Bombay, India).

© 2016 by the author; licensee Cogitatio (Lisbon, Portugal). This article is licensed under a Creative Commons Attribution 4.0 International License (CC BY).

#### 1. No More Cities on Planet Earth?

"Society has been completely urbanized. This hypothesis implies a definition: An *urban society* is a society that results from a process of complete urbanization. This urbanization is virtual today, but will become real in the future" (Lefebvre, 1970/2003 1)

The concept of "planetary urbanization" has become popularized across the urban studies literatures (e.g. Brenner & Schmid, 2015a; Harvey, 2014; Merrifield, 2013). The concept is drawn from Lefebvre's (1970/2003) prophetic theorizations in *The Urban Revolution*. In this slim book, Lefebvre somewhat ironically claims (Merrifield, 2013) that society is becoming completely urbanized: talk of cities could be replaced by talk of urban societies. If we fast-forward some forty years, it is perhaps unsurprising to find some urbanists claiming that Lefebvre's provocative thesis has been realized. Since the 1970s, a whole set of social, political and economic changes, often collected up under the term globalization, have reshaped the capitalist landscape. On almost all measures, the prominence of cities, and their inter-relations, have become more significant to life across the globe. For example, since 1980 goods and commercial services, produced principally within city-regions, exchanged across the globe have grown in value from \$2.31tn to \$22.27tn in 2011 (World Trade Organization, 2013). The planet is also enmeshed in a communication network that currently has 40% of the global population hooked up to the internet.<sup>1</sup>

The documenting of urbanization's very own globalization provides a stimulus for Brenner and Schmid's (2015a, 2015b) recent rethinking of urban theory. In their "new urban epistemology" they present a significant challenge to all urban scholars:

"If the urban is no longer coherently contained within or anchored to the city—or, for that matter, to any other bounded settlement type—then how can a scholarly field devoted to its investigation continue to exist? Or, to pose the same question as a challenge of

<sup>&</sup>lt;sup>1</sup> Such statistics and associated geographical transformations are central to the work conducted at Harvard University's Urban Theory Lab (http://www.urbantheorylab.net).

intellectual reconstruction: is there—*could* there be—a new epistemology of the urban that might illuminate the emergent conditions, processes and transformations associated with a world of generalized urbanization?" (Brenner & Schmid, 2015a, p. 155)

In their subsequent attempt to develop a new urban epistemology, they generate a toolbox of concepts that attempt to capture the "moments" and "dimensions" of urbanization. Moments of urbanization include "concentrated", "extended" and "differential" urbanization. Dimensions of urbanization are "spatial practices", territorial regulation" and "everyday life" (Brenner & Schmid, 2015a, p. 171). The resultant matrix of urbanization offers a powerful analytical device with which to generate an understanding of contemporary urbanization processes. Provocatively, it also enables us to drop the term "city" from the urban studies lexicon, since references to such a bounded entity are replaced by a conceptual framework that sees an unbounded, but differentiated, urban landscape.

The extent to which Brenner and Schmid's (2015a) new urban epistemology transforms our thinking about cities and urbanization depends on which version of their theory you wish to engage with. There is both a modest and a more strident version of this new urban epistemology (see Davidson & Iveson, 2015a). In the modest version, Brenner and Schmid's epistemology warns against the city-centrism of urban theory and, in doing so, urges us to pay more attention to the dimensions of urbanization that are not contained or conditioned by the "city" (also see Harvey, 2014). In the stronger version of their epistemology Brenner and Schmid (2015a) seek to dispense of the concept of the city altogether, principally by arguing that there is nothing like a "non-city" space outside of the urban fabric. The city is therefore replaced by "concentrated urbanization' and agglomeration" in which there are no "distinct morphological conditions, geographical sites or temporal stages" but rather they are wrapped up in a process of sociospatial transformation that is both without borders and inherently urban (Brenner & Schmid, 2015a, p. 169 cited in Davidson & Iveson, 2015a, p. 651).

If we take the stronger version of Brenner and Schmid's (2015a) argument and apply it to questions of urban planning, its implications are extensive. It would mean, for example, that urban planning would certainly supersede any remaining notions of city planning. It would also mean that urban planning for defined urban spaces (i.e. the city) becomes a very limited activity—if not completely irrelevant—since the constitutive properties and processes of "city" space extend far beyond any identifiable boundaries. Although this line of argument remains important in the context of an ongoing social and politico-economic transformation of the city, the over-extension of idea of planetary urbanization brings with it significant dangers. In particular, the fundamental connection between politics and the city can get lost within attempts to conceptualize the implosions and explosions of planetary urbanization.

#### 2. City and Politics

Within a world of global communications, international trade and increased (for some) mobility, the persistent relevance of the city to theory and practice does require explanation. On the one hand, you might explain a persistent concern with "the city" as a manifestation of out-dated theory (Brenner & Schmid, 2015a), the remains of previous forms of city-based collectivism or stubborn institutions of governance. On the other hand, there are compelling reasons why the city remains crucial to contemporary social life. Most significantly, the city remains important today since it continues to serve as an entity that constitutes and is constitutive of politics.

I am defining politics in the restrictive sense set out by Jacques Rancière (1999, p. 5): "The political begins precisely when one stops balancing profits and losses and worries instead about distributing common lots and evening out communal shares and entitlements to these shares, the axiai entitling one to community". For Rancière, politics happen when the equality of all within a community-the foundational premise of democratic societies; and the only philosophically legitimate form of government (Rancière, 1999, p. 1)-is tested by the enunciation of an inequality claim. Rather than politics being about social conflict per se, politics occurs in those conflicts that question how the parts of any order are distributed: "For political philosophy to exist, the order of political identities must be linked to some construction of city "parts", to a count whose complexities may mask a fundamental miscount, a miscount that may well be the blaberon, the very wrong that is the stuff of politics" (Rancière, 1999, p. 6). Rancière's reference to city parts is important because it helps to signal to the close relationship between politics and the city.

Of course, the idea of planetary urbanization can pose a significant challenge to the relationship between urban community and politics: if city life no longer corresponds to urban life, how does the city provide any foundation for politics? And yet, a cursory look across the contemporary political landscape reveals how the idea of "the city" remains critical to politics today. For example, across the flash points of the Arab Spring, revolutionary moments were formed when peoples claimed a right to their cities (Davidson & Iveson, 2014); where forms of political equality were claimed (and, in many places, subsequently denied). A similar urbanizing of political concerns can be found in debates over growing social and income inequality. Although this corrosive trend is evidently a global phenomenon, more often than not, related protests and reform agendas are presented within the context of cities. It is not that the debate participants simply have the wrong urban epistemology, but rather it is the case that politics very often play out within certain, and with reference to, (urban) political communities. Rather than seeing the city as less important to politics, the challenge has become concerned with what Doreen Massey calls a politics of place beyond place (2007): how can our communally-based political actions reach beyond the immediacy of the community?

One possible solution is to view the (bounded) city as always in dialectical relations with the (planetary) urban (see Davidson & Iveson, 2015a, 2015b). Politics can transcend particularities of space and time not only through a tracing out of the global processes that constitute them, they can also become more-than-citycentric through an identification of the universal qualities of politics; namely the philosophical foundations of democratic politics (Rancière, 1999). While subjectification and social conflicts will always be particular, the organization of particularities with regards to the universal foundations of politics makes it possible to transcend the context within which subjects and conflicts emerge (Davidson & Iveson, 2015a, p. 662).

#### 3. City Form and the Future

If the city remains central to politics, it means we should remain concerned with the processes that construct the city and its citizens. The current attempt to develop an understanding of the planetary urbanization process (Brenner & Schmid, 2015a) should therefore be supplemented and mediated by a philosophical and theoretical (re)engagement with city politics. We must develop methods which make it possible to differentiate political claims from other types of claims within the places that they emerge (see Davidson & Iveson, 2015b) and begin a process of re-installing politics within city life. Without such an effort, any political insights generated from the study of planetary urbanization will likely remain academic abstractions. Of course, a concern about the decline of certain forms of politics has been with us for some time (e.g. Sennett, 1974). In recent years, this concern has been manifest in arguments about the purely technocratic scope of contemporary politics and government (see Swyngedouw, 2010). And although these recent arguments about the absence of politics can seem to divert attention from attempts to reignite politics, the latter should be considered the urgent task.

Here a dialog between urban theorists and urban planners can play an important role. If today we witness an overwhelming technocratic form of governance that denies people the right to articulate those types of disagreements that constitute politics, the ways in which we approach questions of city form and urban planning can become tools through which we support the enactment of (democratic) politics. The possible types of contribution are numerous, so I will briefly offer a couple of illustrative examples.

If the bounded thing we call "the city" still matters to urban theory and politics, we should be concerned with the common lots of the city. Since politics revolve around a concern with what is held in common, and political equality defines how these commons are allocated, then urban planners themselves have a criteria with which to access the democratic efficacy of their activities. Although Rancière (1999) discusses equality principally in terms of democratic/political equality, there is important work to be done in accessing how the contemporary urban form enables or restricts the political equality of citizens. Rancière himself discusses how the categorization of certain peoples and places can serve to deny them a political voice. In places like Paris, this has often been achieved through the governmental designation and characterization of places like the banlieues (Dikec, 2007). This carving up of the city and categorization of spaces and peoples has often served to erase the political equality of peoples. The particularities of identity and neighborhood can here be used to make claims about social inequality (i.e. politics) the subject of targeted and un-relational state interventions. By this, I mean to say that state intervention is framed in such a manner that the city-wide constitutive processes that generate the social inequality are never themselves subject to politics. The designations that define and identify such placesregeneration, renewal, slum clearance, problem estates and so on-likely need to be replaced with other forms of spatial understanding and visualization. We could perhaps here learn something from utopians like Ebenezer Howard, where the prescription of city form provided a powerful basis for political representation/subjectification. In the likes of the Garden City Movement you find foundational images of city form providing a standard by which to assess and critique existing designations (i.e. how everyone relates to the general purpose of the city).

Finally, it is crucial to recognize that in democratic societies, politics are possible in all places and all times. That is to say, an equality claim (i.e. a claim that some part of the city/community is unequal) can emerge at any time and in any space. Politics are therefore not reserved for government chambers or even public spaces. When Rosa Parks refused to move seats on the number 2857 Montgomery city bus, her actions transcended the confines of the bus precisely because her actions presented a powerful equality claim (Rancière, 1999). This act of politics did not rely on a public space or meeting hall. Rather, an expression of (democratic) equality required all of the particularities of the bus seat. If urbanists of all stripes make ourselves aware of how political claims can constitute themselves in this way, the implications for urban planning and urban COGITATIO

theory are extensive. They include the acknowledgment that politics cannot be assigned to any one part of the city, even if certain spaces can act as symbolic sites of politics (see Davidson & Iveson, 2015b).

A concern with city form might therefore be pivotal to how we tackle the overwhelming nature of planetary urbanization.

#### Acknowledgments

The arguments developed in this paper have benefitted immensely from my ongoing collaboration with Kurt lveson.

#### **Conflict of Interests**

The author declares no conflict of interests.

#### References

- Brenner, N., & Schmid, C. (2015a). Towards a new epistemology of the urban? *City*, *19*(2/3), 151-182.
- Brenner, N., & Schmid, C. (2015b). Combat, caricature & critique in the study of planetary urbanization. Retrieved from http://www.soziologie.arch.ethz.ch/ \_DATA/90/BrennerSchmid2.pdf
- Davidson, M., & Iveson, K. (2014). Occupations, mediations, subjectifications: Fabricating politics. Space and Polity, 18(2), 137-152.

Davidson, M., & Iveson, K. (2015a). Beyond city limits.

*City, 19*(5), 646-664.

- Davidson, M., & Iveson, K. (2015b). Recovering the politics of the city. *Progress in Human Geography*, 39(5), 543-559.
- Dikec, M. (2007). *Badlands of the republic*. Oxford, UK: Blackwell.
- Harvey, D. (2014). The crisis of planetary urbanization. Retrieved from http://post.at.moma.org/content\_ items/520-the-crisis-of-planetary-urbanization
- *Lefebvre, H. (2003). The* urban revolution. Minneapolis, MN: University of Minnesota Press. (Original work published 1970)
- Massey, D. (2007). *World city*. Cambridge, UK: Polity Press.
- Merrfield, A. (2013). The urban question under planetary urbanization. *International Journal of Urban and Regional Research*, *37*(3), 909-922.
- Ranciere, J. (1999). *Disagreement: Politics and philosophy*. Minneapolis, MN: University of Minnesota Press.
- Sennett, R. (1974). *The fall of public man*. New York: W.W. Norton.
- Swyngedouw, E. (2010). Apocalypse forever? Postpolitical populism and the spectre of climate change. *Theory, Culture & Society, 27*(2/3), 213-232.
- World Trade Organization. (2013). World trade report 2013. Location: World Trade Organization. Retrieved from https://www.wto.org/english/res\_e/ booksp\_e/wtr13-2b\_e.pdf

#### About the Author



#### Dr. Mark Davidson

Mark Davidson is an Associate Professor of Geography at Clark University. He is an urban geographer whose research interests span gentrification, urban policy, society and community and metropolitan development, planning and architecture. His current research is examining the impacts of municipal bankruptcies in the United States and includes an attempt to re-theorize critical urban theory. He has held fellowships at the Nelson A. Rockefeller Centre for Public Policy and Social Science, Dartmouth College, and the Urban Research Centre, University of Western Sydney. He holds a BA (Hons) and PhD in Geography from King's College London.



#### Article

# Urban Structure, Energy and Planning: Findings from Three Cities in Sweden, Finland and Estonia

Juliane Große \*, Christian Fertner and Niels Boje Groth

Department of Geosciences and Natural Resource Management, University of Copenhagen, 1958 Frederiksberg, Denmark; E-Mails: jg@ign.ku.dk (J.G.), chfe@ign.ku.dk (C.F.), nbg@ign.ku.dk (N.B.G.)

\* Corresponding author

Submitted: 12 November 2015 | Accepted: 18 February 2016 | Published: 4 March 2016

#### Abstract

Transforming energy use in cities to address the threats of climate change and resource scarcity is a major challenge in urban development. This study takes stock of the state of energy in urban policy and planning and reveals potentials of and constraints to energy-efficient urban development. The relationship between energy and urban structure provides a framework for discussing the role of urban planning to increase energy efficiency in cities by means of three in-depth case studies of medium-sized cities in Northern Europe: Eskilstuna in Sweden, Turku in Finland and Tartu in Estonia. In some ways these cities go ahead when it comes to their national climate and energy policies and aim to establish urban planning as an instrument to regulate and influence the city's transition in a sustainable way. At the same time, the cities are constantly facing goal conflicts and limitations to their scope of action, which creates dilemmas in their strategic orientation and planning activities (e.g. regional enlargement and increased commuting vs. compact urban development). Finally, considering urban form and spatial structure along with the policy context as well as regional drivers and functional relations is suggested as a suitable approach for addressing the challenges of energy-efficient urban development.

#### Keywords

climate change; energy efficiency; Northern Europe; sustainable development; urban form; urban planning

#### Issue

This article is part of the issue "Urban Forms and Future Cities", edited by Luca D'Acci (Erasmus University Rotterdam, The Netherlands), Tigran Haas (KTH Royal Institute of Technology, Sweden) and Ronita Bardhan (Indian Institute of Technology Bombay, India).

© 2016 by the authors; licensee Cogitatio (Lisbon, Portugal). This article is licensed under a Creative Commons Attribution 4.0 International License (CC BY).

#### 1. Introduction

In 2008, the European Union (EU) published the 2020 climate and energy package which contained three key objectives: a 20% reduction in EU greenhouse gas emissions from 1990 levels, an increase in the share of EU energy consumption produced from renewable resources to 20% and a 20% improvement in the EU's energy efficiency. Following these "20-20-20 targets", energy has been high on the agenda in urban development issues. Energy is an important element in many visions of future urban development, including sustainable and CO<sub>2</sub>-neutral cities, self-sufficiency, regeneration and resilience, but also in more general

concepts such as a smart city (Girardet, 2015).

The first planning responses to climate change in urban areas date from the late-1980s/early-1990s. However, an analysis of urban climate change experiments revealed that they are mainly rather recent phenomena and showed that the experiments in Europe were predominantly conducted in the fields of the built environment, urban infrastructure (energy, waste, water) and transport, whereas urban form/planning, adaptation and carbon sequestration played only a minor role accounting for less than 25% of the experiments (Bulkeley & Castán Broto, 2013).

Recently, the proliferation of climate change experiments was reasserted by the European coopera-

tion movement *Covenant of Mayors,* whose signatory cities, almost 6,500 by 2015, voluntarily commit to meet and exceed the EU's 20% CO<sub>2</sub>-reduction target by 2020. Relevant examples of local initiatives ('Benchmark of Excellence') from the signatories show a focus on the public sector (municipal buildings, equipment/facilities, public lighting) as well as on local electricity production and transport (Covenant of Mayors, 2015), i.e. much in line with the findings of Bulkeley and Castán Broto (2013).

Hence, cities are already taking an active role in climate change policies. The interrelations between urban structure and energy are a key aspect of these urban climate policies. For decades, thus, development principles in urban planning for urban infrastructure and urban form were influenced by a concern for energy saving and efficiency. Related to these efforts concerning urban structure are initiatives to increase sustainable transport and the share of renewable sources in local energy generation, enhance energy efficiency in buildings, the use of combinedheat-power (CHP) generation and regional product cycles.

This study contributes to the scientific discussion of energy and urban structure by establishing a linkage between the known beneficial influence of urban structure to increase energy efficiency and the role of urban planning to affect urban structure purposefully. Starting point is that urban structure can facilitate efficient use of energy in cities. But, what we observe from the scientific literature and the case studies is that the possibilities of urban planning to influence or change urban structure are limited and that urban structure adapts only slowly to planning measures. However, optimising urban structure by complementing policies, such as the transport system or incentives, is crucial to influence travel behaviour. In our study we, thus, look for 'complementing' policies and aim to conceptualise the scope (fields of action) and key framing conditions (potentials and constraints) for municipal urban planning with an energy-efficiency agenda, especially in transport planning.

Section 2 provides a brief overview of the scientific literature focusing on the relationship between urban structure and energy use, which serves as a framework and 'stepping stone' for the empirical analysis. Section 3 summarises the applied empirical methods and introduces the multiple-case study of three Northern European cities: Eskilstuna in Sweden, Turku in Finland and Tartu in Estonia. The cases are separately investigated in sections 4–6; elaborating on the question, what role can cities—urban planning—play in increasing energy efficiency by working with urban structure? In section 7, we discuss the case study findings from the perspective of three interrelated dimensions of urban energy policy, which leads to the final conclusions in section 8.

#### 2. Urban Structure and Energy—Providing a Framework

The relationship between urban structure and energy use in cities has been investigated by researchers for more than three decades and is being increasingly incorporated in policy-oriented documents from the EU and other institutions. Research ranges from studies which only focus on urban form-related aspects to broader approaches which also consider, for example, socio-economic factors.

This study uses the relationship between energy use and urban structure, with respect to its relevance for urban planning, as a framework for discussing the role of urban planning to increase energy efficiency by affecting urban structure. Urban structure itself is a disputed term. We focus on urban form and the transport system as we consider these to be two major components of urban structure when discussing energy efficiency.

#### 2.1. Urban Form

One of the first in-depth studies to investigate urban structure and its implications for urban energy supply and consumption was conducted by Susan Owens (1986). Owens argues that energy supply, price and distribution shape urban and regional systems (spatial structure); but that in turn, the spatial structure (e.g. land use) determines energy demand and consumption (e.g. transport and district heating) and opportunities for alternative energy systems (feasibility). Owens identifies the energy-efficient characteristics of the spatial structure. The most influential characteristics are compactness, integration of land uses, clustering of trip ends and, at least to some degree, self-contained urban units of variable size and number. Owens describes the 'compact city', the 'archipelago pattern' and the 'linear grid structure' as the basic types of energy-efficient spatial structure.

An adaptation of the pure compact city concept is polycentric spatial structures (decentralised concentration) that appears to provide an answer to the tradeoffs of a single compact city (e.g. disadvantages of high density) while keeping its advantages (Holden & Norland, 2005). Also, polycentric spatial structures provide an alternative spatial principle for regions where compact city development is hardly feasible (e.g. sparsely populated regions). Sparsely populated regions such as Estonia or Finland are characterised by dispersed urban settlements and long commuting distances. Polycentric urban regions, however, favour shorter commuting distances (Grunfelder, Nielsen, & Groth, 2015). A review of empirical studies from the Nordic countries (Næss, 2012, p. 41) also shows that "decentralized concentration may be the most energy-efficient settlement pattern at a wider regional scale".

In summary, dense and concentrated cities are considered to contribute reduce travel needs by car (Næss, Sandberg, & Røe, 1996). Newman and Kenworthy (1988) provide empirical evidence that locational factors have a greater impact on energy (fuel) consumption than congestion. Næss and Jensen (2004, p. 37) state that "urban structure makes up a set of incentives facilitating some kinds of travel behaviour and discouraging other types of travel behaviour" and, thus, the structural conditions have relevant potential to influence people's travel behaviour (Næss, 2006). Compact urban structures and concentrated development facilitate and favour the efficient use of energy in cities (Fertner & Große, in press).

#### 2.2. Transport System as a Complement to Urban Form

Studies on the interrelations between urban form and travel behaviour embrace a number of urban concepts ranging from the 'compact city' stressing "the merits of urban containment" (Breheny, 1995, p. 82) to 'decentralisation' referring "to all forms of population and industrial growth taking place away from existing urban centres" (Breheny, 1995, p. 87). This definition of urban structure is related to the conceptualisation of cities in the regional context (e.g. Kunzmann, 2003) and stresses the importance of mobility as an integral part of the urban phenomenon: Urban form not only shapes mobility, mobility also shapes urban form. Mobility as an independent driver is revealed by a study by Rickaby and Steadman (1991) who show that differences in urban form between different compact city models do not have significant implications for energy use in transport; only competitive public transport systems and accompanying policies could induce reductions in energy use. Also Næss (2006) recognises the need to complement transport reducing urban planning with accompanying instruments to achieve significant changes. Likewise, public transport needs to be accompanied by land use and transport planning to restrict car use and direct development towards transit nodes (Anderson, Kanaroglou, & Miller, 1996).

Therefore, it is difficult to clearly verify the relationship between urban structure and travel behaviour. Some critics even consider it as 'weak' or 'uncertain', also due to the importance of socio-economic factors and people's attitudes (Næss & Jensen, 2004). Breheny (1995), for instance, considers the present high mobility levels as a relevant obstacle to inducing significant changes in travel patterns through changes in urban form. Certainly, socio-economic factors influence the effectiveness of energy efficient urban structures, such as actual travel patterns. But the consideration of socio-economic factors implies also the potential to carry out customised and, thereby, effective energy policies (Stead & Marshall, 2001; Stead, Williams, & Titheridge, 2004).

#### 2.3. Energy and Urban Structure

Despite uncertainties, the literature persistently reveals that energy consumption corresponds with urban structure (e.g. Næss, 2006; Newman & Kenworthy, 1988). Accordingly, principles of urban development, notably urban structure, are crucial for energy efficiency. Consequently, policies on urban structure are preferable as an energy conservation strategy. However, tapping the full potential of these policies requires knowledge on how to optimise urban structure by accompanying policies (e.g. transport planning) since functional relations (e.g. transport system, mobility) and policy context (e.g. efficiency of local and national policies) are essential complements in order to constitute energy savings.

The literature, though, provides evidence that the implementation of energy efficiency policies is often limited by the policy context. This frames the potential and constraints for urban planning to affect and facilitate the development of energy efficient urban structure—and is also the issue we particularly look into by means of the case studies.

#### 2.4. The Planning System, National and Local Policies as Complements

In energy planning, a particular role is accorded to municipalities. Brandoni and Polonara (2012) see the importance of municipal energy planning processes especially in identifying the crucial aspects in energy consumption as well as assessing the most suitable energy-saving initiatives and identifying renewable sources that can be more properly exploited in a given local area.

Williams (1999), however, questions the power of the (local) planning system to ensure urban 'intensification' and manage its consequences. Williams considers the process of policy implementation as responsible for the divergence between theory and planning practice. Local policy making takes place within policy regulations from higher tiers of government that determine the range of local options (van Stigt, Driessen, & Spit, 2013). Additionally, the prerequisite of administrative boundaries induces a problem whenever functional relations exceed these boundaries. Thus, decision-making in line with the established government levels is insufficient in, for instance, transport policies since transport widely exceeds administrative boundaries while responsibility for action is likewise contested (Marsden & Rye 2010). A case study of the Gothenburg Metropolitan Area (Lundqvist, 2015) illustrates how the jurisdictional fragmentation of a metropolitan area counteracts the coordination of planning processes and that coordination which is built on administrative boundaries is not sufficient to achieve climate change adaptation.

However, according to Bulkeley and Betsill (2005), solutions remain tied to the local level instead of exceeding the local frame due to the neglect of interactions of economic, social and political processes across different governance levels and systems as well as gaps in cooperation at the regional level and among constituent municipalities (Geerlings & Stead, 2003). Furthermore, Brandoni and Polonara (2012) consider coordination at the regional level as fundamental to enable municipalities to concentrate their efforts on their agenda.

To conclude, ambitious and purposeful municipal energy planning requires, on the one hand, policy-wise backup from the national level and, on the other hand, coordination at the regional level. This implies examining governance structures and their influence on urban form in more depth to identify and establish "helpful governance structures" (Schwarz 2010, p. 44).

#### 3. Methods and Introduction to the Cases

The empirical core of this study is conducted as indepth, multiple-case study (Yin, 2014) of three Northern European cities, which were part of the European project PLEEC—"Planning for Energy Efficient Cities" (Kullman et al., 2016): Eskilstuna in Sweden, Turku in Finland and Tartu in Estonia (see Figure 1). The selected cases are all medium-sized cities (see Table 1), which function as regional centres and each is striving to increase its energy efficiency. In some respects, the cases are therefore representative of medium-sized cities in Europe. They also face similar challenges such as urban sprawl and regional commuting, which are related to their urban structure and their position within the regional urban system. At the same time, the cities are faced with similar potential and constraints to addressing urban structure and increasing their energy efficiency. This supports the intention of this paper to draw some transferable conclusions by using "analogous generalization", which Neergaard (2007, p. 271) defines as the extrapolation of a researched insight (role of urban planning in the three case cities) to new contexts (other medium-sized cities in Europe).

As we look at the role of urban planning in influencing urban structure and energy efficiency, it was important for the choice of the cases that the role of municipal planning in the planning system of each country was comparable. The countries' planning systems are to a certain extent similar as the main competences in spatial planning are allotted to the municipal level, whereas planning on the regional level is rather weak (COMMIN Project Co-ordination, Academy for Spatial Research and Planning, 2015; Smas & Fredricsson, 2015). Also in terms of their planning culture and stylebased on a general classification of major traditions of spatial planning in Europe (European Commission, 1997)—all three countries adopt the comprehensive integrated approach, while Sweden also shows elements of the regional economic approach (ESPON, 2007). The comprehensive integrated approach is described as 'framework management' with a "very systematic hierarchy of plans from national to local level" (European Commission, 1997, pp. 36-37). The regional economic approach is characterised by wide social and economic objectives (European Commission, 1997). Accordingly,

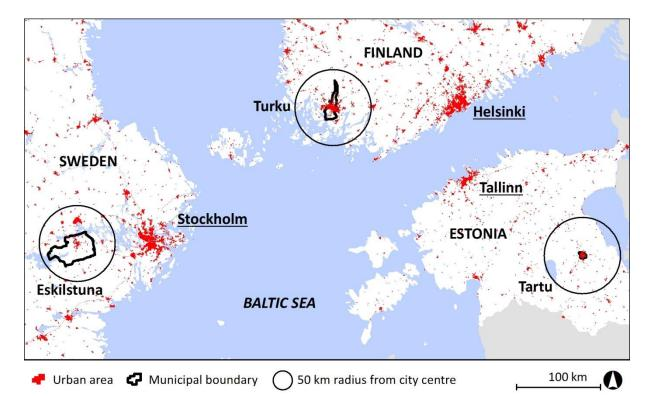


Figure 1. Urban areas in Northern Europe and the three case study cities. Source: European Environment Agency, 2015.

**Table 1.** Key figures of Eskilstuna, Turku and Tartu. Source: Eurostat, 2016; Giffinger, Hemis, Weninger, & Haindlmaier,2014).

	Eskilstuna	Tartu	Turku
Inhabitants in the municipality	99,804	97,847	180,225
Inhabitants in the urban region	(99,804*)	150,528	316,634
Administrative area of the municipality in km <sup>2</sup>	1,100	39	245
Urban area of the municipality in km <sup>2</sup>	51	29	75
Population density in inhabitants per km <sup>2</sup> urban area	1,945	3,396	2,403
Average number of persons per household	2.2	2.3	1.9
GDP per capita in NUTS 3-region in Euro (2012)	35,500	9,300	33,800
PPS per capita in NUTS 3-region in % of EU average (2012)	101%	50%	106%
Final energy consumption per capita in MWh	26.5	13.0	35.3
share of transport in final energy consumption	16%	20%	9%
Level of motorisation - Registered cars per 1,000 inhabitants	450	250	420
GHG emissions reduction target 2020 (SEAP**)	(base 2009)	(base 2010)	(base 1990)
	25%	20%	20%
tons CO₂ equivalent/year by 2020	40,873	108,159	293,400
Required average annual GHG emissions reduction baseline—2020 (CO₂ equivalent)	-3,716	-10,816	-9,780

Notes: \* The administrative area of Eskilstuna can be considered as its urban region (see also Figure 1); \*\* According to the cities' Sustainable Energy Action Plans (City of Tartu, 2015; City of Turku, 2009; Municipality of Eskilstuna, 2013a).

the *level of comprehensiveness* differs between the three countries; Finland and Estonia show both vertical and horizontal coordination, whereas the Swedish planning system shows mainly horizontal and only weak vertical coordination (ESPON, 2007).

The investigation of the cases is based on the review of related scientific publications and national, regional and local planning documents, as well as field visits and interviews with civil servants and stakeholders in urban development and energy planning in each city.

The reviewed planning documents (see Appendix I) comprise current local planning documents (and selective previous versions or drafts) that address issues of spatial development, transport, climate and energy planning. Planning documents of superordinate levels (regional, national) were included if relevant for local planning.

The fieldwork was conducted between March and June 2014 as part of the EU-FP7 project PLEEC. The interviews were semi-structured; the interviewees were asked about their perception of framing conditions and national energy regulations, the evolution of spatial planning, current transport planning as well as national and local energy policy and the role of regional planning. One to three individuals from the respective department or institution (see Appendix II) participated in each interview. All interviews were recorded and transcribed. The interview transcripts were coded manually or with the assistance of software by using keywords (e.g. "compact", "commuting", "land use") and split into analytical categories (e.g. urban structure, municipal planning, cooperation) (Further information can be found in Fertner, Christensen, Große, & Hietaranta, 2015; Große, Groth, Fertner, Tamm, & Alev, 2015;

Groth, Große, & Fertner, 2014).

For each case, we provide an overview of status and practice of urban form and transport. Consequently, we discuss potentials of and constraints on urban planning, while also addressing factors for success such as scope of action, local power relations and leading principles as the baseline for municipal actions to integrate energy issues in urban development.

The effort required to reach their 2020-target for GHG emissions reduction varies according to each city's current baseline: Turku and Tartu need to reduce their annual GHG emissions on average by about 10,000 tons CO<sub>2</sub>-equivalent each year, whereas Eskilstuna only needs to reduce by less than 4,000 tons CO<sub>2</sub>-equivalent each year (see Table 1).

At first glance, the figures in Table 1 suggest a negative correlation between population density and energy consumption. Tartu shows the highest density and by far the lowest energy consumption per capita, whereas Eskilstuna and Turku show lower densities of the urban area but significantly higher energy consumption per capita. However, a closer look at the figures reveals that other factors, e.g. purchasing power standards per capita (PPS) or car ownership, which is considerably lower in Tartu, also appear to be relevant.

Figure 1 and Table 1 also reveal the differences between the administrative boundaries and the actual urban area of the cities. While the total area of Eskilstuna municipality is much larger than just its urban area, the urban area of Turku significantly exceeds its municipal boundary. In Tartu, the municipal boundary corresponds more or less to the urban area, but signs that it is exceeding its boundaries are already visible.

By means of the case studies, we investigate the

question, what role can cities—urban planning—play in increasing energy efficiency by working with urban structure? In particular, we look at the role of urban planning, and its potential and possible constraints to facilitating the development of energy-efficient urban structure.

#### 4. Energy and Planning in Eskilstuna

The Swedish municipality of Eskilstuna, with almost 100,000 inhabitants in 2013 (Eurostat, 2014) and a size of 1,250 km<sup>2</sup>, is located about 100 km west of Stockholm and is within Stockholm's commuter belt. Eskilstuna is situated in the county of Södermanland, which is part of the Stockholm-Mälar Region, a polycentric region with about 3 million inhabitants. Eskilstuna marks a former major industrial location in Sweden; since the 1970s, its population has been rather stable at between 90,000 and almost 100,000 inhabitants. Deindustrialisation in the 1970s caused a pronounced decline in the number of jobs, making the city ripe for urban restructuring.

#### 4.1. Urban Form and Transport

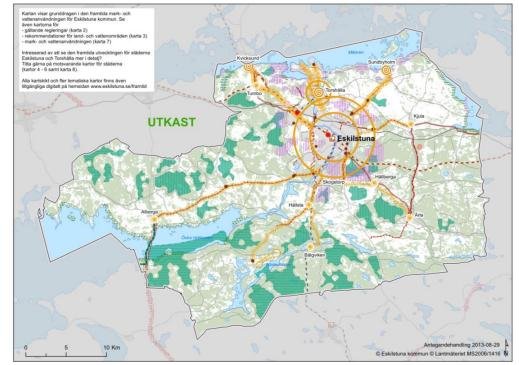
Urban densification and connectivity to transport routes facilitated by public transport are generally acknowledged as two main principles of energyefficient urban development in Eskilstuna. With the current Comprehensive Plan (Översiktsplan 2030, Municipality of Eskilstuna, 2013b), a radical decision was made to abandon the former settlement planning in the attractive coastal area of lake Mälaren (see Figure 2). Furthermore, future urban development will be concentrated within or close to the existing urban cores as well as in connection with public transport links between these cores (Figure 2). Currently, two thirds of the inhabitants live within 3 km of Eskilstuna city centre.

However, with few exemptions, transportation depends on fossil fuels. The design of effective incentives to reduce fossil fuels remains the key challenge, also at the national level. The main transport mode for commuting—as far as to Stockholm—is the private car (Municipality of Eskilstuna, 2012, p. 6).

A key observation in this regard is that energy efficiency policies in Eskilstuna have been developed subordinate to the basic drivers of economic development. Regional enlargement and the chance to enter Stockholm's labour market offered the municipality a way out of a long economic downturn, which lasted from the mid-1970s to the late 1990s, but is also facilitated by increased commuting.

#### 4.2. Potential of and Constraints on Urban Planning— Factors of Success

The main legislative foundations for municipal urban planning are the Planning and Building Act, the Swedish Environmental Code and Sweden's 16 environmental quality objectives (Swedish Environmental Protection Agency, 2013). The latest Planning and Building Act from 2011 gave the municipal Comprehensive Plan a stronger strategic role so that it became



**Figure 2.** Development concept of Eskilstuna Comprehensive Plan emphasising urban development in the core of Eskilstuna City and along selected transport axes. Source: Municipality of Eskilstuna, 2013b).

a key instrument of sustainable development. The Comprehensive Plan applies a broader perspective including topics such as economic development, regional aspects of transportation and water supply.<sup>1</sup> The core planning documents, Comprehensive Plan, Climate Plan and Transport Plan (Municipality of Eskilstuna, 2012, 2013a, 2013b), as well as the interviews provide evidence that energy efficiency has become an almost omnipresent issue, integrated across sectors and between levels in the municipal organisation.

However, energy and climate policy is carried out in the following two policy arenas in Eskilstuna, which is also emphasised by different planning documents: the municipality acting as a concern ('planning') and the municipality acting as a stakeholder of energy initiatives ('strategy') (Municipality of Eskilstuna, 2013a). The concern is in charge of all decisions regarding municipal planning, services and infrastructure. The municipal climate plans and projects are carried out with a high level of effectiveness by the Eskilstuna municipal concern (municipal services, energy supply, public enterprises, e.g. Eskilstuna Energi & Miljö AB), due to omnipresent 'sustainability thinking'. This is also supported by an annual ranking of all Swedish municipalities in regards to their climate ambitions and plans in which Eskilstuna achieved top positions (MiljöAktuellt, 2015).

The more comprehensive climate strategies that include energy initiatives outside the municipal concern have, however, much greater potential regarding, e.g. CO<sub>2</sub>-savings. The concern's share of potential CO<sub>2</sub>emission reductions accounts for only 7% of the city's total. However, the development and implementation of such comprehensive strategies relies on the establishment of partnerships between the municipality and, e.g. private companies, organisations and the public, which operate outside the direct influence of the municipality.

Thus, although the municipal area of Eskilstuna corresponds to its urban region, which provides a much larger territorial scope than in Tartu or Turku, the distinction between the two policy arenas is very relevant for the operational preparation of plans, projects and strategies as well as their final practical effectiveness. Furthermore, particularly in regional transport planning, the municipality depends on the National Traffic Authority due to its responsibility for investments in regional transport networks, whereas the municipality can regulate local public transport by contracting the public transport operators.<sup>2</sup>

However, policies of energy efficiency remain 'sec-

ond-order' compared to the economically driven 'firstorder' development of the regional urban system that comes along with increased transport. The development of the regional urban system with its orientation towards Stockholm's labour market is not questioned by the city authorities; it is taken as a starting point for policies that aim to compensate the effects of commuting such as policies to enhance commuting by train rather than car and the development of a dense urban structure in hub-and-spoke patterns adjacent to public transport lines.

Thus, although the Transport Plan (Municipality of Eskilstuna, 2012) and the Climate Plan (Municipality of Eskilstuna, 2013a) contain measures for sustainable transport, these remain "mild answers to strong trends". This twofold planning strategy—first, matching trends in the outside world and second, setting up hierarchies of sustainability visions (strategy) and goals (plans and projects)—is a major constraint on urban planning in Eskilstuna.

#### 5. Energy and Planning in Tartu

Tartu is the second largest city in Estonia with 98,000 inhabitants (2014) and a municipal area of roughly 40 km<sup>2</sup>. The city is located about 180 km southeast of the capital Tallinn. Tartu has no relevant big industries; the main employers are the municipality (incl. hospital) and the university.

#### 5.1. Urban Form and Transport

Estonia is characterised by a generally low population density with only a few dispersed urban centres. The National Spatial Plan (NSP) "Estonia 2030+" (Ministry of the Interior, 2013) implemented a concept called "Lowdensity urbanised space", which combines the concept of sustainable (compact) urban space with the lowdensity settlement characteristics of Estonia. The concept aims to match people's daily activity spaces by applying a polycentric spatial strategy, which is supposed to favour shorter commuting distances (Grunfelder et al., 2015; Ministry of the Interior, 2013). The concept is also adopted in the previous and current Master Plan of Tartu (City of Tartu, 2006).

Although the core city is rather compact, Tartu is facing ongoing urban sprawl and car-dependent commuting from the surrounding suburbs as well as long distance commuting, e.g. to the capital Tallinn, which provides diverse employment opportunities.<sup>3</sup> The modal split shows significant differences between journeys within Tartu and journeys between Tartu and its surroundings. While the former shows a high share

<sup>&</sup>lt;sup>1</sup> Interview with Eskilstuna Municipality, Town Planning Department, Planavdelningen (översiktsplanerare), comprehensive planning, 07.05.2014.

<sup>&</sup>lt;sup>2</sup> Interview with Eskilstuna Municipality, Town Planning Department, Planavdelningen (trafikplanerare), Transport and bicycle plan, 08.05.2014.

<sup>&</sup>lt;sup>3</sup> Interview with City of Tartu, Department of Urban Planning, Land Survey and Use, city planner, planning documents and comprehensive planning, 05.06.2014.

of public transport and walking, the latter involves a high share of car use, especially for work-related journeys. A strong driver for this development is a continuous increase in the number of registered cars in Tartu towards European levels of car ownership (Eurostat, 2014; Tartu City Government, 2011).

#### 5.2. Potential of and Constraints on Urban Planning— Factors of Success

The outlined challenges of regional commuting and urban sprawl require coordinated cross-municipal efforts at the regional level. The Estonian planning system delegates the main responsibility for planning to the 215 municipalities. In the case of Tartu, this implies that the municipality's planning competences are limited to the core city area and do not cover the urban region. This is also reflected in the city's planning documents such as the Master Plan and the Transport Development Plan as they are limited to the municipal boundaries. Similarly, demands for regional positioning and integrated planning within the functional urban area as mentioned in, e.g. the Development Strategy "Tartu 2030" (Tartu City Government, 2006) can be hardly addressed.

However, planning at the regional level (county) is rather weak in Estonia (Roose, Kull, Gauk, & Tali, 2013). Addressing problems that exceed the city scale requires voluntary cooperation between municipalities to, e.g. connect the surrounding settlements by a bus service. But as the municipalities' interests reasonably exceed their municipal borders and may be in conflict, such as the assignment of residential areas in the urban fringe, suburban areas develop dispersed and contradicting.

Regulating urban sprawl requires coordinated action by Tartu and its surrounding municipalities as, both, city planning documents assign new residential areas on the outskirts of the city (City of Tartu, 2006); and zoning for suburban housing in the five surrounding municipalities of Tartu significantly exceeds real demand (Gauk & Roose, 2011). Roose et al. (2013) consider the local governments' lack of experience in land use planning as one reason for urban sprawl.

A planned reform to merge local governments (municipalities) to form geographically and demographically logical entities with a minimum of 5,000 inhabitants may be an opportunity to improve regional and cross-border coordination. The reform, which is supposed to be implemented in 2017, also emphasises the need for cooperation at the county level. Furthermore, a new county plan, the intention of which is to apply a more comprehensive perspective, is currently being developed and is supposed to be approved in late 2016 or early 2017.<sup>4</sup>

A further constraint on municipal energy planning in Estonia concerns a different national commitment to energy efficiency or sustainability than for example in Sweden. In Estonia, energy production is responsible for the highest share of emissions. Estonia is highly dependent on oil and gas imports and more than 90% of its electricity production is based on oil shale (Rudi, 2010). In order to achieve the GHG-reduction target for 2020, the main challenge for Estonia lies in reducing this high share of oil shale, which is responsible for almost 70% of GHG emissions from the energy sector (Roos, Soosaar, Volkova, & Streimikene, 2012). At the same time, local oil shale and peat resources are considered an important replacement for imported resources. Thus, although regional energy production and increasing the share of renewable and local fuels are generally considered relevant measures, national efforts to achieve greater energy efficiency are driven by an ambition to decrease fuel dependency (e.g. Russian gas) and secure energy supply rather than sustainability objectives (Ministry of the Interior, 2013).5

#### 6. Energy and Planning in Turku

Turku is the centre of the region of Southwest Finland with a population of about 180,000 inhabitants (2014) in the municipality and 316,000 inhabitants in the urban region. The city is situated on the southwest coast of Finland about 150 km west of Helsinki. It is an important university city with about 40,000 resident students.

Since industrialisation, Turku has also been an important industrial centre. Today, after considerable restructuring of the industrial sector, 79% of the jobs in the city are in the service sector. However, the region still has a significant industrial sector (Hanell & Neubauer, 2005). Approximately a third of the 150,000 jobs in Turku's urban region are located in the centre of the city.

#### 6.1. Urban Form and Transport

The traditional low-density settlement structure in Finland represents a key challenge. Like Estonia, urban settlements are dispersed and long commuting distances are usual.

Turku has experienced extensive urban growth since the 1950s. While the municipality of Turku has been stagnating since the 1970s, the city region has continued to grow resulting in a large urban area with a dispersed settlement structure on the fringe. In recent decades, sustainable urban development has been actively promoted and the city region has densified, albeit with several growth centres at the regional scale

<sup>&</sup>lt;sup>4</sup> Interview with City of Tartu, Department of Urban Planning, Land Survey and Use, city planner, planning documents and comprehensive planning, 05.06.2014; see also haldusre-

form.wordpress.com, accessed 15.01.2016.

<sup>&</sup>lt;sup>5</sup> Interview with Fortum Tartu, Management board and development management, 06.06.2014.

(Vasanen, 2009). Thus, like many other Finnish cities, Turku is urbanising, but is experiencing urban sprawl at the same time, which is inducing regional and cardependent commuting to as far as Helsinki. This urbanisation trend needs to be taken as a chance towards more energy-efficient urban structures.

According to a study of 240 European cities, Turku is in the group of cities which "are characterised by a higher number of patches, a lower compactness index of the largest patch and a higher area of discontinuous urban fabric" (Schwarz, 2010, p. 41). This kind of urban structure generally implies a greater need for transportation (Clark, 2013; Næss, 2006) and, therefore, increased energy use for transportation.

The case of Turku exemplifies the importance of a regional dimension in terms of urban structure<sup>6</sup>, which is at odds with a focus on the local level, particularly in Finland with its comprehensive local self-government and participatory planning (Hentilä & Soudunsaari, 2008). Regional coordination is, therefore, dependent on voluntary collaboration between municipalities. An example of regional coordination for urban development is the "Regional structural model 2035" (City of Turku, 2012), which was set up by Turku and 13 neigh-

bouring municipalities as a common land-use strategy. The Structural model 2035 aims to establish common objectives for all significant land-use activities and focuses on more compact urban development along public transport corridors.

The 'Regional development and commuting structure' map ('Yössäkäyntialueen aluerakenne ja seudullinen kehity') depicts different centres (see Figure 3), proposing—despite the strong urban core—a polycentric structure. Densification takes place at the regional scale with several growth centres. The challenge for Turku is to connect growth policies, such as attraction of population and industries, with energy efficiency policies.

#### 6.2. Potential of and Constraints on Urban Planning— Factors of Success

Finland has a fragmented municipal structure, especially in urban areas, and extensive municipal self-government competencies. In the beginning of the 1990s, Finland experienced a deep economic recession, which became a turning point in Finnish planning. Municipalities started to review their relationship with the private sector and their administration and organisation methods in favour of incremental, project-based planning. This turned local land-use planning into a reactive

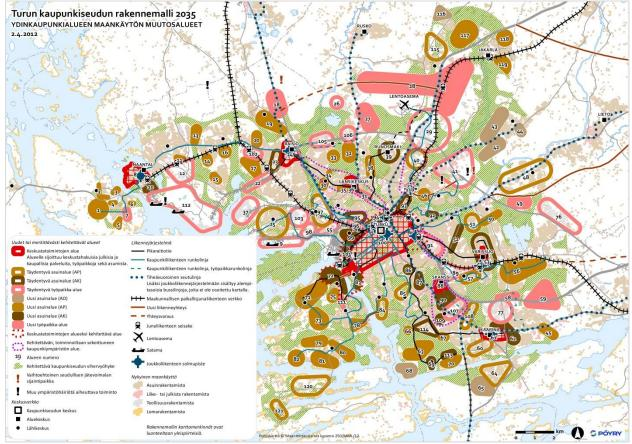


Figure 3. Regional structural model 2035. Source: City of Turku, 2012.

<sup>&</sup>lt;sup>6</sup> Interview with City of Turku, Climate, Environmental Policy and Sustainable Development, City Development Group, City Administration, 24.03.2014.

COGITATIO

instrument to primarily provide the "judicial legitimation for development decisions made elsewhere" (Mäntysalo, 1999, p. 179).

The Regional structural model 2035 shows that even though the city of Turku aims to limit urban sprawl and focus on developing the central areas (the aim is 80% of the growth within the core), the fragmented municipal structure around Turku represents a major constraint because the surrounding municipalities simply have other interests than pursuing this strategy of densification. Furthermore, for practitioners, energy is, in general, of less interest compared to other planning-related topics.<sup>7</sup> This is also obvious in Turku's "Resource wisdom roadmap", the follow-up programme to the "Climate and Environment Programme 2009–2013" (City of Turku, 2009), which explicitly focuses on economic growth, but intends to combine this with the climate and environmental goals under the headline of 'green growth'.

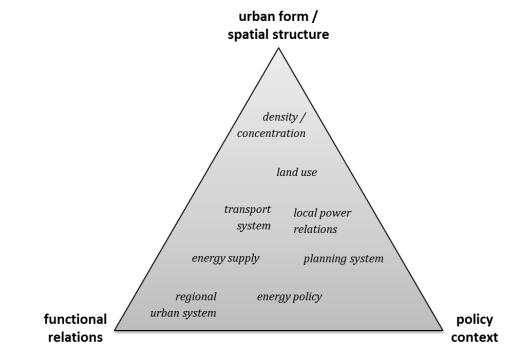
#### 7. Discussion: Urban Planning towards Energy Efficiency—Addressing Three Dimensions

The literature provides evidence that specific characteristics of urban form promote energy efficiency, but this does not constitute savings or generate specific energy consumption patterns. Increasing energy efficiency requires complementing urban form by accompanying policies, such as organisation of the transport system, which is also illustrated by the case studies.

The cases illustrate the options for and limitations to urban development regarding increasing energy efficiency. In all three cases, a major challenge is to address regional, especially car-dependent commuting, which is a consequence of urban sprawl and regional enlargement, in order to connect with more distant labour markets; also, to prevent further sprawl and stimulate compact and concentrated development of the urban core. An essential similarity and framing condition for the role of urban planning in all three cities is that the main spatial planning competences are allocated to the municipal level, whereas the regional level is rather weak. However, the territorial scope—municipal area compared to respective urban region—differs considerably.

Consequently, in all three cases the urban planning strategy is to focus rather on complementing and optimising the given urban structure by considering those functional relations as well as the policy context than substantially altering urban form, which is not only a difficult but also a long-lasting procedure.

Therefore, based on the knowledge from the scientific literature and the findings from the case studies, we can position urban planning as acting with and within the interrelated dimensions of urban form/spatial structure, functional relations and policy context (see Figure 4). *Functional relations* includes all kinds of urban flows and interactions between the physical urban areas such as the transportation and energy system as well as a city's position in the regional urban system. The *policy context* includes the relevant organising principles such as the planning system, the local power relations and national and local energy policy.





<sup>&</sup>lt;sup>7</sup> Interview with City of Turku, Climate, Environmental Policy and Sustainable Development, City Development Group, City Administration, 24.03.2014; Interview with City of Turku, Urban Planning/Environmental Division, Traffic & Transportation office, 25.03.2014.

Energy and climate planning is characterised by the interplay of these dimensions; they determine the potentials of and constraints on urban planning and comprise fields of action of urban energy planning.

# 7.1. Urban Form and Policy Context

All three case studies illustrate how a municipality's scope of action is determined by the policy context:

- through the allocation of planning competences to the national, regional and local level;
- the territorial scope of a municipality, as defined by the municipal boundaries or
- the policy arena in which energy and climate policy is carried out (e.g. coverage of a municipal concern as in Eskilstuna).

The differences between the three cases regarding their municipal area in relation to their actual urban area exemplify the interrelation between urban form and policy context. Eskilstuna municipality comprises its urban region and municipal planning can address urban form in relation to the core urban area and the surrounding regional urban system. Turku and Tartu municipality, however, hardly comprise their urban area. Moreover, municipal planning is bound to the municipal concern. Eskilstuna exemplifies how these boundaries can be purposively adopted in plans of the municipal concern and strategies that are carried out with stakeholders in the entire municipality but outside the municipal concern.

However, strong planning competencies at the local level combined with an urban area that stretches beyond the administrative boundaries, as in Tartu and Turku, constrain municipal planning and imply challenges for coordination at the regional level. Development tasks that exceed municipal borders have to be addressed on a voluntary basis by municipalities.

Consequently, the options for and constraints on urban energy planning are further framed by local power relations—the interplay between municipal planning competences, the involvement of stakeholders as well as coordination between neighbouring municipalities and regional planning bodies. Although these relations are not discussed in-depth in the case studies, their importance is obvious as exemplified by Eskilstuna municipality acting as a stakeholder of energy initiatives that relies upon partnerships, as well as by voluntary regional cooperation as a necessary strategy in Turku and Tartu.

# 7.2. Urban Form and Functional Relations

The way people travel is not sufficiently explained by the characteristics of urban form. This is confirmed by the case studies, which show that travel patterns are strongly influenced by the position of a city in the regional urban system and the distribution of labour markets. Eskilstuna, for instance, is a small and compact city, which facilitates environmentally friendly transport modes such as public busses or cycling; but the functional relations—regional commuting to Stockholm-go far beyond its urban area. Obviously, functional relations do not necessarily correspond to spatial structure; the high and increasing mobility levels have initiated an ongoing detachment of mobility from the city boundaries (Breheny, 1995). In all three cases, problems of regional and long-distance commuting confirm that energy efficient urban development is not just about 'urban containment,' but is increasingly related to the wider regional urban system. However, the outlined challenges are particularly at odds with the scope of energy policies in Tartu and Turku, which is framed by extensive municipal self-government in combination with restrictive administrative boundaries.

# 7.3. Functional Relations and Policy Context

Constraints on addressing energy efficiency in urban development may also originate in contradictory leading principles in national or local policies as well as the need to react to trends in the outside world.

The case of Tartu illustrates that the level of commitment to sustainability or the driver behind energy efficiency (e.g. decrease fuel dependency) in national or urban policies determines both the content and the total effect of established objectives and measures either energy efficiency is a subordinate or a leading principle. Also Jørgensen and Ærø (2007) attest the state a still strong role in urban policy ('national urban policy'). Solving urban problems at the local level requires backing from the state, but the state requires strong stakeholders at the local level in order to conceive and implement its urban policy (Uitermark, 2005).

In the case of Eskilstuna, the problem is not a lack of commitment to sustainability, but a twofold strategy in urban policies, following first-order economically driven policies and downgrading energy efficiency as a second-order policy. This strategy is partly a reaction to trends from the outside world, but this order of priority is also taken for granted and its negative effects are compensated by second-order 'sustainability' policies. Moreover, regional transport planning as compensation policy depends on the National Traffic Authority in Sweden, which constrains efficiency policies even more.

Both cases provide examples of policy trade-offs that originate from goal conflicts, either due to subordinate commitment to energy efficiency or ambiguities in the development strategy. The cases also reveal common discrepancies between functional relations and policy context.

The outlined interrelations between the dimensions of urban form/spatial structure, functional relations

and policy context disclose potential areas where to put complementing policies, e.g. organisation of the transport system, purposefully in place to complement urban structure.

# 8. Conclusion

The aim of this paper is to examine the role cities can play in increasing energy efficiency. The relationship between urban structure and energy use provides a suitable framework for discussing the potential of and constraints on urban planning to increase energy efficiency.

Research provides evidence that compact urban structures and concentrated development facilitate efficient energy use. However, urban structure must not only be viewed from an urban form perspective, but should include considerations of functional relations and the policy context. Thus, urban planning has to act with and within these dimensions.

For example, mobility is a phenomenon that is not sufficiently explained by urban form, but underlies further conditions. Transport patterns are interwoven with land-use, distribution of functions and the positioning of a city in the regional urban system. In terms of sustainable transport, cities encounter their limitations at their borders. Municipal transport planning addresses inner city transport. Increasing (energy intensive) mobility beyond municipal boundaries emphasises, however, the relevance of regional transport planning.

The case studies illustrate that cities have a lot of potential with regards to addressing climate change; but there are quite different possibilities for action, including voluntary cooperation, improved institutionalised regional plans, or even 'soft' regional strategies on climate and energy, which may be important as a benchmarking instrument. Moreover, creative use of available tools and instruments as well as providing space for innovative initiatives implies significant potential, but requires concerted interplay between these efforts by engaging the relevant actors and steering by the municipality.

Urban planning can play an influential role, but a major crux lies in acknowledging, enabling and promoting innovations as well as necessary partnerships and cooperation involving stakeholders, local and regional authorities and private actors for long-term strategic policy making and implementation. Besides a (planning) system backing up such strategies, political commitment to sustainable energy development and entrepreneurial spirit of the relevant stakeholders play a crucial role; something the three investigated cities, despite challenges due to the administrative structure, seem to be good examples of.

#### Acknowledgements

We would like to thank all our PLEEC co-workers in the

case studies who do not appear as co-authors in this paper. In addition, we are grateful to the civil servants and stakeholders that participated in the research project. The research was partly conducted in the frame of the project PLEEC (Planning for energy efficient cities), GA no. 314704, www.pleecproject.eu, funded by the European Commission's 7<sup>th</sup> Framework Programme.

#### **Conflicts of interests**

The authors declare that there is no conflict of interest.

#### References

- Anderson, W. P., Kanaroglou, P. S., & Miller, E. J. (1996). Urban form, energy and the environment: A review of issues, evidence and policy. *Urban Studies*, *33*(1), 7-35.
- Brandoni, C., & Polonara, F. (2012). The role of municipal energy planning in the regional energy-planning process. *Energy*, *48*(1), 323-338.
- Breheny, M. (1995). The compact city and transport energy consumption. *Transactions of the Institute of British Geographers*, 20(1), 81-101.
- Bulkeley, H., & Betsill, M. (2005). Rethinking sustainable cities: Multilevel governance and the 'urban' politics of climate change. *Environmental Politics*, 14(1), 42-63.
- Bulkeley, H., & Castán Broto, V. (2013). Government by experiment? Global cities and the governing of climate change. *Transactions of the Institute of British Geographers*, *38*(3), 361-375.
- City of Turku. (2009). City of Turku's Climate and Environment Programme 2009–2013. Turku, Finland: City of Turku.
- City of Turku. (2012). *Turku Master Plan 2035* [Turun kaupunkiseudun rakennemalli 2035]. Turku, Finland: City of Turku.
- City of Tartu. (2006). *Master plan of Tartu* [Tartu linna üldplaneering]. Tartu, Estonia: City of Tartu.
- City of Tartu. (2015). Action plan for sustainable energy management 2015–2020 for the city of Tartu (draft). Tartu, Estonia: City of Tartu.
- Clark, T. A. (2013). Metropolitan density, energy efficiency and carbon emissions: Multi-attribute tradeoffs and their policy implications. *Energy Policy*, *53*, 413-428.
- COMMIN Project Co-ordination, Academy for Spatial Research and Planning. (2015). COMMIN: The Baltic Sea Conceptshare, BSR INTERREG III B project 'Promoting spatial development by creating COMon MINdscapes'. Retrieved from http://www.commin.org
- Covenant of Mayors. (2015). Benchmark of excellence. *Covenant of Mayors*. Retrieved from www.covenant ofmayors.eu/actions/benchmarks-of-excellence\_en. html
- ESPON. (2007). ESPON project 2.3.2. Governance of terri-

torial and urban policies from EU to local level. Final report. Luxembourg. Retrieved from http://www. espon.eu/export/sites/default/Documents/Projects/ ESPON2006Projects/PolicyImpactProjects/Governan ce/fr-2.3.2\_final\_feb2007.pdf

- European Commission. (1997). *The EU compendium of spatial planning systems and policies*. Luxemburg: European Commission.
- Eurostat. (2014). Cities (Urban audit). *Eurostat.* Retrieved from http://ec.europa.eu/eurostat/web/ cities
- Eurostat. (2016). Eurostat database. *Eurostat.* Retrieved from http://ec.europa.eu/eurostat/data/database
- European Environment Agency. (2015, August). CORINE land cover version 18. *European Environment Agency*. Retrieved from http://land.copernicus.eu
- Fertner, C., & Große, J. (in press). Compact and resource efficient cities? Synergies and trade-offs in European cities. *European Spatial Research and Policy*, 23(1).
- Fertner, C., Christensen, E. M., Große, J., & Hietaranta, J. (2015). Urban energy planning in Turku (PLEEC Report D4.2/Turku). Copenhagen: EU-FP7 project PLEEC.
- Gauk, M., & Roose, A. (2011). Urban energy consumption patterns in Estonia—a mandate of master plans. *Proceeding of the the life cycle management (LCM) conference: Towards life cycle sustainability management*. Berlin: Technische Universität Berlin.
- Geerlings, H., & Stead, D. (2003). The integration of land use planning, transport and environment in European policy and research. *Transport Policy*, *10*(3), 187-196.
- Giffinger, R., Hemis, H., Weninger, K., & Haindlmaier, G. (2014). Energy efficiency indicators WP2. Part of deliverable 2.3 'Energy smart city profiles' and deliverable 2.4. 'methodology for monitoring'. Wien, Austria: EU-FP7 project PLEEC.
- Girardet, H. (2015). *Creating regenerative cities* (1st ed.). Abingdon, UK: Routledge.
- Große, J., Groth, N. B., Fertner, C., Tamm, J., & Alev, K. (2015). *Urban energy planning in Tartu* (Deliverable 4.2/Tartu). Copenhagen, *Denmark*: EU-FP7 project PLEEC.
- Groth, N. B., Große, J., & Fertner, C. (2014). *Urban energy planning in Eskilstuna* (Deliverable 4.2/Eskilstuna). Copenhagen, *Denmark*: EU-FP7 project PLEEC.
- Grunfelder, J., Nielsen, T. A. S., & Groth, N. B. (2015). Changes to urban form and commuting patterns: trends in two Danish city regions. *Geografisk Tidsskrift-Danish Journal of Geography*, *115*(2), 73-87.
- Hanell, T., & Neubauer, J. (2005). *Cities of the Baltic Sea region—Development trends at the turn of the millennium*. Stockholm, Sweden: Nordregio.
- Hentilä, H. L., & Soudunsaari, L. (2008). Land use planning systems and practices Oulu–Skanderborg– Umeå. Oulu, Finland: University of Oulu.

Holden, E., & Norland, I. T. (2005). Three challenges for

the compact city as a sustainable urban form: Household consumption of energy and transport in eight residential areas in the greater Oslo region. *Urban Studies*, *42*(12), 2145-2166.

- Jørgensen, G., & Ærø, T. (2007). Urban policy in the Nordic countries—National foci and strategies for implementation. *European Planning Studies*, *16*(1), 23-41.
- Kullman, M., Campillo, J., Dahlquist, E., Fertner, C., Giffinger, R., Große, J., Groth, N. B., Haindlmaier, G., Kunnasvirta, A., Strohmayer, F., & Haselberger, J. (2016). Note: The PLEEC project—Planning for energy efficient cities. *Journal of Settlements and Spatial Planning*, *5*, 89-92.
- Kunzmann, K. R. (2003). Creative planning in cityregions. The European city between globalisation, local identity and regional governance. In Ministry of the Environment, Spatial Planning Department (Ed.), European cities in a global era. Urban identities and regional development: Messages and conclusions (pp. 44-55). Copenhagen, Denmark: EU2002.
- Lundqvist, L. J. (2015). Planning for climate change adaptation in a multi-level context: The Gothenburg metropolitan area. *European Planning Studies*, 24(1), 1-20.
- Mäntysalo, R. (1999). Learning from the UK: Towards market-oriented land-use planning in Finland. *Housing, Theory and Society, 16*(4), 179-191.
- Marsden, G., & Rye, T. (2010). The governance of transport and climate change. *Journal of Transport Geography*, *18*(6), 669-678.
- MiljöAktuellt. (2015). *Miljöaktuellts municipality ranking* 2015. MiljöAktuellt Retrieved from http://miljo aktuellt.se/kommunrankingen
- Ministry of the Interior. (2013). *National Spatial Plan Estonia 2030+.* Tallinn, Estonia: Ministry of the Interior.
- Municipality of Eskilstuna. (2012). Transport Plan for Eskilstuna Municipality. Strategy. Adoption proposal.
- Municipality of Eskilstuna. (2013a). Climate Plan for Eskilstuna.
- Municipality of Eskilstuna. (2013b). Comprehensive Plan 2030. Adopted by the City Council 2013-08-29.
- Næss, P. (2006). Urban structure matters, residential location, car dependence and travel behaviour (1st ed.). London and New York: Routledge.
- Næss, P. (2012). Urban form and travel behaviour: Experience from a Nordic context. *Journal of Transport* and Land Use, 5(2), 21-45.
- Næss, P., & Jensen, O. B. (2004). Urban structure matters, even in a small town. *Journal of Environmental Planning and Management*, 47(1), 35-57.
- Næss, P., Sandberg, S. L., & Røe, P. G. (1996). Energy use for transportation in 22 Nordic towns. *Scandinavian Housing and Planning Research*, 13(2), 79-97.
- Neergaard, H. (2007). Sampling in entrepreneurial settings. In H. Neergaard & J. P. Ulhøi (Eds.), Handbook of qualitative research methods in entrepreneurship

(pp. 253-278). Cheltenham, UK: Edward Elgar.

- Newman, P. W. G., & Kenworthy, J. R. (1988). The transport energy trade-off: Fuel-efficient traffic versus fuel-efficient cities. *Transportation Research Part* A - Policy and Practice, 22(3), 163-174.
- Owens, S. E. (1986). *Energy, planning and urban form*. London: Pion Ltd.
- Rickaby, P., & Steadman, P. (1991). Patterns of land use in English towns: implications for energy use and carbon dioxide emission. In *Regional science association British section, twenty-second annual conference*. Oxford, UK: Mansfield College.
- Roos, I., Soosaar, S., Volkova, A., & Streimikene, D. (2012). Greenhouse gas emission reduction perspectives in the Baltic States in frames of EU energy and climate policy. *Renewable and Sustainable Energy Reviews*, 16(4), 2133-2146.
- Roose, A., Kull, A., Gauk, M., & Tali, T. (2013). Land use policy shocks in the post-communist urban fringe: A case study of Estonia. *Land Use Policy*, *30*(1), 76-83.
- Rudi, U. (2010). The future of power generation in Estonia. *International Journal of Global Energy Issues*, *34*(1), 68-77.
- Schwarz, N. (2010). Urban form revisited—Selecting indicators for characterising European cities. *Landscape and Urban Planning*, *96*(1), 29-47.
- Smas, L., & Fredricsson, C. (2015). Changes and inherent tensions in the Nordic planning systems. Nordregio. Retrieved from http://www.nordregio.se/en/Meta meny/Nordregio-News/2015/Tensions-in-Nordicurban-planning/Changes-and-inherent-tensions-inthe-Nordic-planning-systems
- Stead, D., & Marshall, S. (2001). The relationships between urban form and travel patterns. An interna-

tional review and evaluation. European Journal of Transport and Infrastructure Research, 1(2), 113-141.

- Stead, D., Williams, J., & Titheridge, H. (2004). Land use, transport and people: Identifying the connections. In
  K. Williams, E. Burton & M. Jenks (Eds.), *Achieving* sustainable urban form (pp. 174-186). London and New York: E. & F. N. Spon.
- Swedish Environmental Protection Agency. (2013). Sweden's environmental objectives. An introduction. Swedish Environmental Protection Agency. Retrieved from http://www.swedishepa.se/About-us/Publikati oner/ISBN/8600/978-91-620-8620-6
- Tartu City Government. (2006). *Development strategy Tartu 2030*. Tartu, Estonia: Tartu City Government.
- Tartu City Government. (2011, November 14). *Tartu city transport development plan 2012–2020*. Tartu, Estonia: Tartu City Government.
- Uitermark, J. (2005). The genesis and evolution of urban policy: a confrontation of regulationist and governmentality approaches. *Political Geography*, 24(2), 137-163.
- van Stigt, R., Driessen, P. P. J., & Spit, T. J. M. (2013). Compact city development and the challenge of environmental policy integration: A multi-level governance perspective. *Environmental Policy and Governance*, 23(4), 221-233.
- Vasanen, A. (2009). Deconcentration versus spatial clustering: changing population distribution in the Turku urban region, 1980–2005. *Fennia*, 187(2), 115-127.
- Williams, K. (1999). Urban intensification policies in England: problems and contradictions. *Land Use Policy*, 16(3), 167-178.
- Yin, R. K. (2014). *Case study research, design and methods* (5th ed.). Los Angeles, USA: SAGE.

#### About the Authors



# Juliane Große

Juliane Große is PhD student at the University of Copenhagen, with an MSc in urban and regional planning from the Vienna University of Technology. Her PhD project deals with energy efficient urban development in Northern Europe. Her research interests include sustainable urban structure, energy considerations in urban planning and development, interactions between national and local energy policies, and questions of sustainable energy systems. She has worked in the EU-FP7 project PLEEC and is currently visiting researcher at Chalmers University of Technology.



#### **Dr. Christian Fertner**

Christian Fertner is Assistant Professor in urban and regional planning, with an MSc from the Vienna University of Technology and a PhD from the University of Copenhagen. His main research interests include spatial planning, land use change, sustainable urban development, resource and energy efficient cities, smart cities, urban competitiveness, functional urban regions, small towns and GIS. He has worked in several international research projects, including EU-FP6 PLUREL and FP7 PLEEC.





#### **Niels Boje Groth**

Niels Boje Groth is Senior Researcher, MSc (civil engineering) & Art. (cultural sociology). Fields of research include contemporary life-forms and planning, urban systems, urban networking, regional development and local restructuring strategies. He has been coordinator of several international research projects, visiting professor at Strathclyde University, chairman of the council of experts at Nordic Centre for Spatial Development (Nordregio), head of the Danish ESPON Contact Point and member of the board of the Danish Town Planning Institute and worked in the EU-FP7 project PLEEC.



Appendix I. Reviewed planning documents.

#### Eskilstuna

Eskilstuna kommun, 2005, Översiktsplan and Fördjupad Översiktsplan för Mälarstranden 2005 (comprehensive plan) Eskilstuna kommun, 2013, Översiktsplan 2030. Antagen av kommunfullmäktige 2013-08-29 (comprehensive plan, application draft) Eskilstuna kommun, 2012, Trafikplan för Eskilstuna Kommun. Strategidel. Antagende Förslag (transport plan, application draft) Eskilstuna kommun, 2013, Klimatplan för Eskilstuna (climate plan) Länsstyrelsen Södermanlands län, 2012, Klimat- och Energistrategi för Södermanlands Län. Länsstyrelsen Södermanlands län, Nyköping Regeringskansliet, 2014, The Swedish Energy System

#### Tartu

City of Tartu, 1999, Master plan of Tartu 2012 (Tartu linna üldplaneering aastani 2012) Tartu City Government, 2006, Development Strategy Tartu 2030 City of Tartu, 2006, Master plan of Tartu (Tartu linna üldplaneering) Tartu City Government, 2011, Tartu City Transport Development Plan 2012-2020 City of Tartu, 2015, Action Plan for Sustainable Energy Management 2015-2020 for the City of Tartu (draft) Ministry of the Environment, 2007, Estonian Environmental Strategy 2030 Ministry of the Interior, 2013, National Spatial Plan Estonia 2030+

#### Turku

City of Turku, 2009, Climate and Environment Programme 2009-2013 City of Turku, planned for 2015, Resource wisdom roadmap 2040 City of Turku, 2001, General Plan for Turku 2020 City of Turku, 2012, Master Plan for Turku 2035 City of Turku, planned for 2017, General Plan for Turku 2029 City of Turku, 2010, Transport Plan for Turku City-region of Turku, 2012, Regional Structural Model 2035 Southwest Finland, 2014, Southwest Finland Regional Strategy 2035+ (Programme for 2014-17) Southwest Finland, 2014, Southwest Finland Transport Strategy 2035+ Ministry of Employment and the Economy, 2014, Energy and Climate Roadmap 2050 Ministry of the Environment, 2009, The future of land use is being decided now - The Revised National Land Use Guidelines of Finland, retrieved from http://www.ym.fi/en-US/Latest\_news/Publications



### Appendix II. List of interviews.

#### Eskilstuna, 7/8<sup>th</sup> May 2014

Eskilstuna Municipality, Town Planning Department, Planavdelningen (översiktsplanerare), Comprehensive Plan, 1,5 h

Eskilstuna Municipality, Cultural Heritage, Culture and Leisure Department, Arkiv och muséer (arkivarie), history of Eskilstuna, 1 h

Eskilstuna Municipality, Municipal Board, Kommunledningskontoret (project manager), Climate Plan, 1 h Eskilstuna Municipality, Town Planning Department, Planavdelningen/Trafikavdelningen (trafikplanerare), Transport and Bicycle Plan, new parking norms, 2,5 h

Eskilstuna Energi & Miljö AB, district heating, 1,5 h

Eskilstuna Energi & Miljö AB, water and sewage water, 1 h

WSP Environmental, building certification, Eskilstuna indoor swimming hall and arena, 1,5 h

#### Tartu, 5/6<sup>th</sup> June 2014

City of Tartu, Department of Urban Planning, Land Survey and Use, city engineer, energy and transport planning, 1,5 h

City of Tartu, Department of Urban Planning, Land Survey and Use, city planner, planning documents and comprehensive planning, 1 h

City of Tartu, Department of Municipal Property, 1 h

Fortum Tartu, Management board and development management, energy supply, 1,5 h

# Turku, 24/25<sup>th</sup> March 2014

City of Turku, Climate, Environmental Policy and Sustainable Development, City Development Group, City Administration, Development Manager, general urban development, 1,5 h

City of Turku, Urban Planning/Environmental Division, City Planning Architect, urban planning and Skanssi project, 1,5 h

City of Turku, Urban Planning/Environmental Division, Traffic & Transportation office, transport planning, 1 h Regional Council of Southwest Finland, Natural resource planner, regional planning and development, 1 h Oy Turku Energia - Åbo Energi AB, Development manager, energy production and supply, district heating, electricity grid, 1 h



Urban Planning (ISSN: 2183-7635) 2016, Volume 1, Issue 1, Pages 41-54 Doi: 10.17645/up.v1i1.532

#### Article

# From Ephemeral Planning to Permanent Urbanism: An Urban Planning Theory of Mega-Events

### Eva Kassens-Noor

School of Planning, Design and Construction & Global Urban Studies, Michigan State University, 48824 East Lansing, USA; E-Mail: ekn@msu.edu

Submitted: 15 December 2015 | Accepted: 1 March 2016 | Published: 10 March 2016

#### Abstract

Mega-events like the Olympic Games are powerful forces that shape cities. In the wake of mega-events, a variety of positive and negative legacies have remained in host cities. In order to bring some theoretical clarity to debates about legacy creation, I introduce the concepts of the mega-event utopia, dystopia and heterotopia. A mega-event utopia is ideal and imaginary urbanism embracing abstract concepts about economies, socio-political systems, spaces, and societies *in* the host *during* events. The mega-event utopia (in contrast to other utopian visions other stakeholders may hold) is dictated by the desires of the mega-event owners irrespective of the realities in the event host. In short, a mega-event utopia is the perfect event host from the owner's perspective. Mega-event utopias are suggested as a theoretical model for the systematic transformation of their host cities. As large-scale events progress as ever more powerful transformers into this century, *mega-event dystopias* have emerged as negatives of these idealistic utopias. As hybrid post-event landscapes, mega-event heterotopias manifest the temporary mega-event utopia as legacy imprints into the long-term realities in hosting cities. Using the Olympic utopia as an example of a mega-event utopia, I theorize utopian visions around four urban traits: economy, image, infrastructure and society. Through the concept of the *mega-event legacy utopia*, I also provide some insight toward the operationalization of the four urban traits for a city's economic development, local place marketing, urban development, and public participation.

#### Keywords

heterotopia; legacy; mega-event; Olympic; place; planning theory; society; transformation; urban theory; utopia

# Issue

This article is part of the issue "Urban Forms and Future Cities", edited by Luca D'Acci (Erasmus University Rotterdam, The Netherlands), Tigran Haas (KTH Royal Institute of Technology, Sweden) and Ronita Bardhan (Indian Institute of Technology Bombay, India).

© 2016 by the author; licensee Cogitatio (Lisbon, Portugal). This article is licensed under a Creative Commons Attribution 4.0 International License (CC BY).

# 1. Introduction

Large-scale events such as the Olympic Games are temporary celebrations of creativity, athleticism, and excellence. They attract millions of people and have international media coverage. Mega-events permanently transform their hosts in the processes of bidding, planning, and staging (Essex & Chalkley, 1998; Grix & Carmichael, 2011; Hiller, 2000; Horne, 2007; Müller, 2015c). A critical comparison of the many recent publications on urban transformations through mega-events indicates a series of tensions and discrepancies in planning for mega-events and their impacts (also called legacies) for host nations: mega-events can accelerate existing urban plans (Essex & Chalkley, 1998) or create new ones (Kassens-Noor, 2012); revitalize urban areas (Cashman, 2011; Smith, 2012) or create structures burdening hosts (Gaffney, 2010); are able to produce temporary legacies (Gratton & Preuss, 2008) or leverage legacies long-term (Grix, 2014; Smith, 2014). Amidst this uncertainty about legacies, I attempt to develop a theoretical model for understanding why these dualities exist by introducing the concepts of the megaevent utopia, dystopia and heterotopia.

A *Mega-event utopia* is ideal, imaginary, and grand urbanism embracing abstract concepts about econo-



mies, socio-political systems, spaces, and societies in the host during mega-events. The term "grand" urbanism is leaning on Bishop and Williams (2012, p. 7) definition of temporary mega-events that permanently change urban fabrics. While the mega-event utopia is theorized as a temporary state (only present during mega-event staging), the temporary concept also encapsulates the idea of a mega-event-legacy utopia that is the visioning of idealistic long-term consequences and possibilities mega-events enable and, indeed, which make them so attractive to host cities. Megaevent utopias are dictated by the desires of megaevent owners<sup>1</sup> irrespective of the realities in the host city. In short, a mega-event utopia is the perfect megaevent host from the owner's perspective; in planning and conceiving of mega-events, mega-event owners, planners and bidders have utopian visions about megaevents, including a strong sense of what an ideal host will be like during the event and which legacies the event is able to leave in the host. Such utopian visions, however, ignore the specific conditions that exist within the bidding city or nation and disregard possible negative legacies their utopias could leave in hosts. This counter-concept, the mega-event dystopia, is completely flawed urbanism. In mega-event dystopias, urban problems are exacerbated. Most recently, this concept has evolved through advocacy of anti-Olympic groups around narratives of forced evictions, displacements, and failed mega-projects built for mega-events.

Introducing the mega-event utopia and dystopia concepts suggests a model that can explain the wellknown discrepancy of problematic legacies post-event. Because different utopian and dystopian visions by various stakeholders encounter each other and the realities in hosts, heterotopian legacies are created. Because the mega-event utopia is a powerful force that shapes cities, a mega-event heterotopia as a hybrid post-event landscape manifests the temporary megaevent utopia as legacy imprints (for better or worse) into the long-term realities in hosting cities. It is not my intent to explain how mega-event heterotopias form when utopias and dystopias encounter the mega-event utopia and consequently adapt, change or reject each other during the stakeholders' planning and decisionmaking process (this shall be left to another paper). Instead, I introduce one very powerful utopia, the megaevent utopia, as a stepping stone towards a planning theory on mega-events, which the founders of megaevent legacy research, Stephen Chalkley and Brian Essex (1999, p. 391), have been advocating for almost two decades.

Theorizing mega-events and their contribution to urban change, is a critical but missing piece in the

evolving mega-event literature. The core of my theoretical work is the conceptualization of *one* utopia as an idealistic idea about what mega-events can be (mega-even utopia by owners) and what they can achieve (the mega-event legacy utopia operationalized by bidders). Conceptualizing one mega-event utopia thereby suggesting the existence of others—is a potential sensitizing device to orient legacy research in an attempt to bring some theoretical clarity to debates of the significance mega-events have in cities. As utopian visions increasingly find their way into mega-event bids, this theoretical grounding of urban change through mega-events is of high importance.

The novelty of the mega-event utopia concept lies in its approach to understanding, studying, interpreting and ultimately leveraging legacies. This concept is a deductive approach for studying legacies by exploring pre-disposed desires, expectations, and requirements mega-event owners set on hosts in contrast to the frequently-used inductive approach for studying legacy outcomes after they emerged. Not only does the deductive view provide a new lens to interpret legacies, but also to predict legacy developments as event requirements continue to evolve and change. If future hosts can foresee such legacies before they bid, they can efficiently leverage desirable ones (Grix, 2014; Smith, 2014). I develop the Olympic utopia as an example of the mega-event utopia concept. I do so through grounded theory using primarily empirical evidence collected as a staff member of Boston's 2024 Olympic bid. Boston's bid is a representative case, because it reflected utopian ideals through bidding and encountered dystopian vision that prematurely ended the bid. It is in interview-reflections of staff members post-bid that a heterotopian framework evolved.

# 2. The Urban Planning Aspiration of Utopias and the Beginning of the Olympic Utopia

To ground the mega-event utopia concept in theory, the merging of two research streams is of particular relevance. The first is the utopian concept in planning theory; the second is mega-events as an increasingly sought-after tool for urban change. The word U-topia has its origins in Greek, formed by the words "ou" or "ευ" (non or good) and "τοπος" (place). Utopia is a fictional place that portrays an ideal, yet unrealizable, setting in space, time, and society. Historically, the first proposal for an utopian society was written by Plato, a Greek philosopher (380 BC), in "The Republic." Coincidentally, the Olympic utopia is rooted in the same place and time of origin. The ancient city of Olympia is located on a Greek plain in the northwestern Peloponnese. In Olympia, the ancient Olympic Games were held every four years between 776 BC-394 AD (Clarysse, Remijsen, Haiying, Jing, & Xiang, 2012).

Reintroducing the concept of "Utopia", Thomas

<sup>&</sup>lt;sup>1</sup> Mega-event owners are overseeing bodies for mega-events, e.g. the International Olympic Committee (IOC) for the Olympic Games.

More (1516) philosophically described an ideal sociopolitical system and the spatial configuration of a fictional island nation. The utopian concept was reborn some centuries later in the USA and Europe, as a response to extraordinary urban change. The industrial revolution had brought an unprecedented acceleration of growth, raising living standards of the wealthy but creating numerous urban problems, including air and water pollution, overcrowding, inadequate sanitation, and race and class inequity. In response to these new problems, urban utopians developed uncompromising ideals on how to change the new misery of city living. Across the western world, utopian planners like Le Corbusier (the Radiant City), Daniel Burnham (the City Beautiful), Ebenezer Howard (the Garden City), and Frank Lloyd Wright (the Broadacre City) sought to remove the filth and squalor that accompanied the exponential growth of cities. Even though the utopians differed in their visions of how cities should be, all proposed radical and comprehensive changes to the physical layout of cities to permanently resolve concurrent problems of the industrial society.

Around the same time, mega-event owners were founded such as the International Olympic Committee (IOC) in 1894. Over time, the IOC just like other megaevent owners (FIFA founded in 1904) developed visions for their events reaching far beyond showcasing athleticism. These include building a better world through peace, education, friendship, solidarity and fair play. Similar to the evolution of the mega-event owner visions, the Olympic Games, the World Cup, and the World's Fair have advanced from needing small scale urban interventions to large scale transformations (Chalkley & Essex, 1999; Essex & Chalkley, 1998; Gold & Gold, 2011; Hiller, 2006; Liao & Pitts, 2006). These transformations now require billions of dollars in investments to produce an impressive legacy (Cashman, 2011; Short, 2008), while the widely advertised developmental effect of mega-events for much-needed urban projects is a highly anticipated benefit for hosts (Cashman, 2006, 2011; Hiller, 2006). For an Olympic host, these projects must include sporting, media, transport, tourism and accommodation features (Wilson, 1996) that are presentable on the world stage (Roche, 2003).

Leveraging positive legacies through mega-events has long been an aspiration of bidding cities. Megaevents are primarily regarded as powerful catalysts that can transform metropolises within a few years rather than several decades (Chalkley & Essex, 1999; Gold & Gold, 2016). Despite this knowledge, leveraging megaevents to the advantage of their hosts has been a challenge as competing mega-event demands have required a reorientation of resources for long-term endeavors in favor of more pressing short-term needs (Broudehoux, 2007; Jago, Dwyer, Lipman, Daneel van, & Vorster, 2010; Smith & Fox, 2007). The key in successfully leveraging legacies is early anticipation, strategic planning for local stakeholder aims, and wholesome integration into longterm plans of the host (Grix, 2014; Smith, 2014).

Mega-events are good for governmental leaders, elites and boosters, because they are perceived to bring positive legacies such as economic growth, world-city status, urban regeneration, and positive memories (Cornelissen, Bob, & Swart, 2011; Gratton & Preuss, 2008; Malfas, Theodoraki, & Houlihan, 2004; Preuss, 2015, 2016; Ritchie, 1984). Their rigorous pursuit to bid, the mega-event strategy (Burbank, Andranovich, & Heying, 2001), has sacrificed planning means over planning outcomes. In contrast, planning a good city entails not only planning outcomes of human flourishing and multipli/city but also planning means in form of good governance on the merits of transparency, public accountability, inclusiveness, responsiveness, inspired political leadership, and non-violent conflict resolution (Friedman, 2012).

# 3. Methodology

My analysis focuses on the mega-event owners' concept of the mega-event utopia. I will develop a megaevent utopian concept based on the criteria explicitly laid out by the mega-event owners in writing or during interviews and implicitly derived from their actions taken during bidding and candidacy (Table 1). Through grounded theory, I identify the four most prominent urban vision and legacy traits that perceivably define hosts' transformations through mega-events: Economy, image, infrastructure, and society.

To emphasize, mega-event utopias are imaginative, planning-theoretic and visionary with limited reference to reality. They entail creating the perfect host for staging mega-events. In practice, the idea of an ideal host has been proposed repeatedly. For example, Andreff (2012) and Goslett (2012) suggest one Olympic city or Platini suggests a continent-wide UEFA cup with 12 hosts (Bond, 2012). Through the conceptualization of mega-event utopias, I explain the legacy creation process as a systematic pattern that can be derived.

#### 4. Mega-Event Utopias

Mega-event utopias exist because of idealism, imagination, and flights of fancy. They cater to the aspirational sportsmanship of citius, altius, fortius (swifter, higher, stronger). During a mega-event the dream to break a world-record must come to reality. Consequently, the mega-event utopia (Figure 1) creates a type of temporary environment *in* the host *during* the event to stage perfectionism. This includes an all-gain, no-risk economic strategy ensuring the mega-event takes place, an athlete experience in a dream-like atmosphere, and perfect built environments through venue, access and accommodation infrastructures. All of this enjoys 100% public support.

#### Table 1. Data sources and methods. Elite interviews with IOC Ethnography as staff member of Content analysis of members and bidding committee Boston 2024 bidding corporation members (26 total) (3 months) 1) Which considerations about a 1) Topics dominant in meetings bidding questionnaires from the IOC, bid take center stage? with US NOC, members of the intermittent bidding negotiations and 2) What role does the IOC play in mayoral office, city interest agreements, charters, requests for bid creating legacies? groups, public hearings and alterations made by the mega-event 3) Where do you see the internal staff meetings on legacy owners, presentations given by bidding requirements for legacies evolve? 2) Topics dominant in personal cities and mega-event owners, and interactions with CEO and the technical manuals that lay out minimum three VPs of Boston 2024 benchmarks that specify necessary and desired conditions during mega-event staging. Visioning of the mega-event utopia Used to define traits of the mega-event utopia Grounded-theory used to conceptualize and contextualize the four Details on mega-event (legacy) utopia urban traits **UTOPIA:**

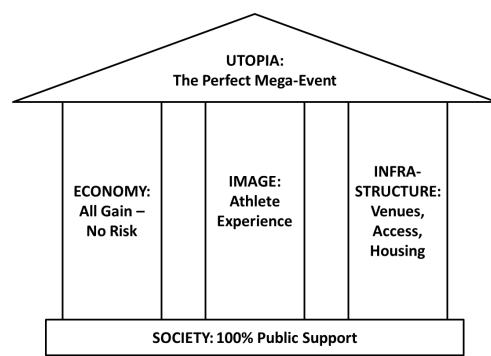


Figure 1. The mega-event utopia.

Bidders localize these mega-event utopias through mega-event legacy utopias. It is in the intersect of public acceptance and the temporality of the event that the mega-event-legacy utopia is placed, by envisioning the temporary mega-event utopias as stepping stones for the creation of longer-term 'goods'. In the megaevent discourse, these envisioned goods have been branded as expected positive legacies and have since then become an integral part of pursuing the megaevent strategy (Andranovich, Burbank, & Heying, 2001). It is this visioning of the long-term ideal, the mega-event-legacy utopia (though I fold it into the term mega-event utopia in the following analysis), that connects the temporality to permanence: the vision for continuous economic development of the region, for becoming or remaining a world destination city, for accelerated urban regeneration, and for engaged citizens. These ideals are good urban planning. A planning process with high formal citizen participation, and decision-making has become the hallmark of good urban planning (Fischler, 2012), so have neoliberal outcomes such as economic growth, world city status, and urban regeneration projects that in turn are perceived to make cities livable and attractive places.

Exemplary for the mega-event utopia, I theorize the concept of the Olympic utopia. Staging the perfect Olympic Games in a host city creates economic benefits, provides the perfect athlete experience that spurs



competitors to achieve the best results of their lives on a global stage, allows access to perfect stadia and housing, and enjoys 100% public support. The closer a bid matches the Olympic utopia, the likelier the city is selected for the Games, because "the official discourse is that the Games go to the best technical bid" (Interview IOC legacy consultant and former bidder 2012). The IOC evaluates each bidder against technical benchmarks for 14 bid themes<sup>2</sup> (communicated by the USOC on January 22, 2015). However, the winner of the bidding process is selected through other flights of fancy via a vote casted by individual IOC members that have personal preferences:

"To win the bid, B2024 will have to demonstrate that the Olympic Games experience that will be delivered by Boston will be exceptional, and compelling in comparison to the other candidate cities. This means that B2024 has to show how its Games will be technically superior, meeting or exceeding the criteria of the International Sports Federations, the NOCs, the Media, the Broadcasters, the officials, and the IOC. It must offer a compelling, and thoughtfully developed experience for the athletes and other client groups. It should be innovative, bringing new ideas, new solutions to the Olympic Games. And, it must have the "wow" factor. The IOC describes this as EXCELLENCE, RELEVANCE, IN-SPIRATION and INNOVATION." (Source: Box 2024)<sup>3</sup>

# 4.1. The All-Gain, No-Risk Strategy—The Utopian Economy

The Olympic utopia artificially creates an economic benefit for the IOC at zero risk. The IOC requires all host cities to sign a guarantee, in which the host city assumes all risks associated with the staging of the Olympic Games. While the bid city commits to absorb all cost overruns, broadcasting rights and ticketing revenues of the Olympic Games are slated to become more than half of the IOC's revenue sources (IOC, 2015). Furthermore, the host city must pay fees to the IOC. For example, the application fee for submission of the bid file officially is \$250,000, but unofficially is estimated to be twice as much (Source: Box 2024)<sup>4</sup>.

Bidding cities have until recently signed the host guarantee without questions, because the Olympic

Games have been perceived as an economic motor offsetting associated costs. Projected economic impacts come from tax revenues of the developed lands for retail, hotels, housing, parking and office space, from ticket sales, from broadcasting rights, from sponsorships and from marketing. Boston 2024 described bidding for the Games as a way to "capitalize on one of the largest economic development opportunities in recent history" (Boston 2024 presentation of Bid 2.0 in July 2015, p. 7<sup>5</sup>). This economic growth opportunity would create significant jobs, substantially increase housing, and substantially raise city revenue. The bidding committee promised to channel investments into local communities for workforce development, youth development, and business opportunities.

"You need to build a zero sum process for the operation of your organizing committee, which basically means you have a zero sum budget, you spend what you need, and you are able to work with developers within the city to produce the kind of infrastructure that is required for the Games. What's the benefit of that? If I were to come to you as the mayor of the city and say, look, I've got a proposal for you. I'm going to generate about \$10 billion worth of business over the next 7 years, are you interested? What would your answer be?" (Source: Interview Consultant 2015)

Supported is the argument for the Olympic Games as an economic opportunity based on successful hosting examples, most notably the LA Games in 1984 regarded as the most profitable Games in history. The economic revenues reached into the nine-digits, making Los Angeles a \$200million profit.

#### 4.2. The Athlete Experience—The Utopian Image

The Olympic utopia artificially creates the perfect atmosphere for athletes to compete. In video presentations (headquarters IOC Lausanne, presentations to potential 2024 bidding cities in May 2015<sup>6</sup>), sports victories, gold medalists, and winning teams held center stage. The videos show the most memorable moments in Olympic history. Watching these videos stirs memories and creates hopes for victories causing goosebumps. This excitement translates into bidders:

"There's something magical about sports...it makes the Olympics magic. I think the best day was when we won the domestic bid, and people were so excited for Boston, across the globe, and there was this

<sup>&</sup>lt;sup>2</sup> Candidate file themes: 1. Vision, Legacy and Communications, 2. Overall concept of the Olympic Games, 3. Political and public support, 4. Legal aspects, 5. Environment, 6. Finance, 7. Marketing, 8. Sport and venues, 9. Paralympic Games, 10. Olympic Village(s), 11. Games Safety, Security and Medical Services, 12. Accommodation, 13. Transport, 14. Media Operations.

<sup>&</sup>lt;sup>3</sup> Sources not publicly available, collected during ethnographic research in bidding city.

<sup>&</sup>lt;sup>4</sup> Sources not publicly available, collected during ethnographic research in bidding city.

<sup>&</sup>lt;sup>5</sup> Sources not publicly available, collected during ethnographic research in bidding city.

<sup>&</sup>lt;sup>6</sup> Sources not publicly available, collected during ethnographic research in bidding city.

moment of history in the bid where there was hope and excitement and people were able to think big." (Source: Boston 2024 Chief of staff to CEO and COO)

In conversations with various consultancies on how to win the 2024 Olympic bid, emphasis was placed on how to "wow" the International Olympic Committee. At the center of those discussions was the athlete experience: "the city must demonstrate that it will present an atmosphere that will spur athletes on to the best results of their lives" (Source: Box 2024<sup>7</sup>). Suggestions included permanent housing for athletes in the Olympic Village, an Olympic center dedicated to the Olympic Movement, an Olympic museum displaying the history of the Games, and a symposium series across Massachusetts on Olympic History and Impact: "We could let athletes talk about stories, about legacy and how the Olympics changed their lives" (Interview with Boston 2024 director of athlete engagement and sport legacy 2015).

While the athlete experience centers on the local conditions, it also is important to broadcast this atmosphere to the world. This global visibility has been seen as an opportunity for bidding cities to showcase unique aspects and gain world-city status. For Boston, that meant "highlighting its innovation economy and world-class institutions and raising Boston's profile even higher on the global stage." This in turn was believed to attract more investment, commerce, talent, and tourism (Boston 2024 stakeholder presentation of Bid 2.0 in July 2015, p. 7<sup>8</sup>).

# 4.3. Venues, Access and Accommodation—The Utopian Infrastructure

The ideal form, geometry, and infrastructure siting for athletic competitions is reflected in the space Olympic utopia that artificially creates the perfect built environment for athletes. This includes (a) closely-located venues, (b) minimized travel times for athletes to access the venues, (c) high-quality secured athlete housing, and (d) sufficient spectator crowds that have high-speed, highcapacity access to venues. Consequently, utopias are spatially defined by the functions they have to fulfill during mega-events (Figure 2). Historically, the utopian design of an Olympic city reflects the ancient city of Olympia. All athletes from different Greek tribes competed in the Olympic Park, where the competition venues were grouped together. Next to the adjacent Athlete Village and training facility, an Olympic hotel hosted visitors and public space was available for tents in the shadow of the pine forests near the Alfeios river. The modern Olympic Games would not fit into the ancient utopia "Olympia" due to their increased attendance (from ~50,000 to several million visitors), number of competition venues (from ~3 to ~30) and athletes (from ~200 to ~10,500) (Chappelet, 2012; Clarysse et al., 2012).

The perfect geometry of the built environment is a circle to minimize distances. The main stadium sits in the center of the modern Olympic utopia, circled by 29 venues, whereby each has a minimum seating capacity and for security separate entrances for spectators and athletes. The circular utopian configuration maximizes convenience, security, safety for athletes, and minimizes their travel times to the venues. To optimize locational access, athlete housing is directly adjacent to the venues and holistically integrated into the Olympic Park, which is 24/7 access-secured. The utopian central ring labeled as Olympic Village/Parklands, is surrounded by a secondary ring of hotel clusters outside the Olympic Parklands, where Olympic Family members, the International Broadcast Center (IBC) and Main Press Center (MPC) are located.

Transportation in the Olympic utopia is primarily focused on providing point-to-point high-frequency services for visitors and athletes from the main accommodation areas to the competition and noncompetition venues (IOC, 2008, pp. 67-110). While the IBC, MPC, IOC hotels, and judges' accommodation are located along exclusive bus routes, visitor hotels are at the high-capacity rail stations. Visitor transportation is provided by a looped access ring. Because peakdemands on transportation systems from Olympic visitors are roughly 1-2 million additional travelers per day, rail transport is most efficient (Bovy, 2004).

"Of course the IOC would like every Olympic venue to be connected by high-capacity public transport systems....The London Olympic park is in fact a rail yard. Seven lines are arriving, leaving from, or going through the Olympic park. So, the IOC was happy about it." (IOC legacy consultant and former bidder 2012)

Locating athlete housing close to or integrated with the center of Olympic competition activity, minimizing travel time, and providing high reliability of the transportation system has historically received higher marks from evaluation commissions (IOC, 2009a, 2009b). Especially in early years, many host cities closely resemble the Olympic Utopia by clustering venues in an Olympic Park. Over recent years, different clustering strategies have been explored by hosts, in an attempt to spread economic benefits, integrate historical landmarks, use pre-existing stadia, or pursue ambitious long-term urban plans by using the Summer Olympic Games as a catalyst for urban development (Table 2).

<sup>&</sup>lt;sup>7</sup> Sources not publicly available, collected during ethnographic research in bidding city.

<sup>&</sup>lt;sup>8</sup> Sources not publicly available, collected during ethnographic research in bidding city.

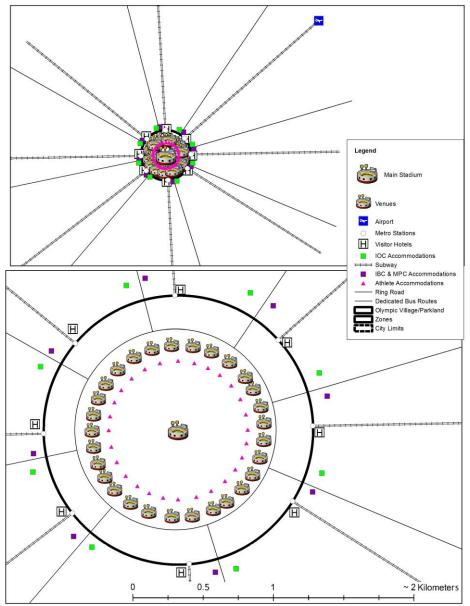


Figure 2. Utopian design of the Olympic city. Source: the author.

# Table 2. Venue Clusters at the Summer Olympic Games

	One venue cluster	Two venue clusters	Three venue clusters	Four venue clusters
Host	Amsterdam (1928), LA (1932),	Rome (1960), Tokyo	Athens (2004)	Barcelona (1992), Rio
City	Berlin (1936), Helsinki (1952), Melbourne (1956), Munich (1972), Montreal (1976), Atlanta (1996), Sydney( 2000), Beijing (2008), London (2012)	(1964), Seoul (1988), Tokyo (2020)		de Janeiro (2016)

Source: the author, Amsterdam 1928 pioneered the clustered event site, building the first Olympic Village on reclaimed land. First, the author classified a cluster as three or more venues within walking distance. Venues were mapped out by identifying their coordinates. Missing location data was excluded, hence cluster percentages were potentially under reported. Excluded are host cities (after 1928) with a dispersed venue structure. Second, the initial cluster was compared to writings in the four volumes of Gold and Gold (2012) and adjusted accordingly.

Bidders respond to urban infrastructure needs by emphasizing that Olympic demands would "catalyze transportation investments and connect neighbor-

hoods". The legacy left behind would be more green space, better connectivity, and more active transportation like biking and pedestrian access (Boston 2024

stakeholder presentation of Bid 2.0 in July 2015<sup>9</sup>). At the same time bidders are thinking about the wowfactor and uniqueness their city could provide to the IOC. For example, the wow-factor that Hamburg intended to offer was making the Olympic Games a permanent and defining feature in the skyline of Hamburg. These included a new urban neighborhood to be called "Olympia city" (renaming the Kleine Grasbrook), an Olympic stadium turned into permanent housing, an Olympic hall turned into a cruise ship terminal, and an Olympic pool turned into a recreational pool and sport center. The new urban neighborhood with its permanent features, so Hamburg's bidding committee believed, would create a competitive advantage over other bidders, like Los Angeles, in which the Games would not be able to leave a permanent mark.

#### 4.4. 100% Public Support—The Utopian Society

An Olympic utopian society supports without any doubt the Olympic Games, the Olympic movement, Olympic values, and their expected legacies.

"To win, Boston must present a compelling case for the voters [the IOC members]. The city must appear excited and welcoming to the Games" (Source: Box 2024<sup>10</sup>).

In order to create support from all local stakeholders, bidders have fostered "unprecedented collaboration across the city" with the legacy goal for "great civic pride, unity and inspiration" (Boston 2024 stakeholder presentation of Bid 2.0 in July 2015<sup>11</sup>). Under the banner of the unifying power of sport, bidders set aspirational goals dove-tailing the mega-event owners' unity aspirations. For example, former chairman of Boston 2024, John Fish, said that this generation was the first one to leave the USA worse off than the one before he added that an American Olympic Games would be able to change this. Previous hosts and bidders describe this unifying power of planning through its ability to bring different stakeholders together who were unable to come to an agreement without the Games.

"The power of unification of the mega-event and its ability to rally so many different aspects of the community around bringing your city on a world stage. That was what was resoundingly clear when we brought in any other host city, you have no idea about the tremendous power of unification when your city is expecting the world for 3 or 4 weeks" (Boston 2024 Chief Marketing and Communications Officer).

To maximize support, the best interests of various stakeholders have to be integrated into the bid. Therefore, Boston 2024 organized a symposium series titled "Boston Futures." It discussed the realm of Boston's possibilities as a city and ultimately how the Olympic Games could support such possibilities. Former Boston Mayor Menino described the entrance of the Olympic bid as a vehicle for conversations that had not happened in the last 30 years. "I enjoy being a part of a big civic initiative that was really going to have a big impact on the city and a long term impact and was bringing a lot of people together from across the city" (Boston 2024 VP of International Strategy). In parallel, new Boston Mayor Walsh inaugurated an ambitious project "Envision Boston 2030" to set the city's agenda for the next decades.

Generalizing, mega-event utopias share certain characteristics, they require specialized infrastructures to be erected in host cities, they create a mega-event society supportive of the event, they enjoy broad political support, and they are used to claim or maintain world-city status. As far as utopias go, the visions of the mega-event owners are global, all-encompassing, and aspirational while the mega-event embodies the proclamation and manifestation of their utopias.

#### 5. Mega-Event Heterotopias and Dystopias

Over the past decade, the term "catalyst" has dominated much of the discussion on mega-events and urban development (Chalkley & Essex, 1999; Coaffee, 2011; Essex & Chalkley, 1998; Hiller, 2000; Kontokosta, 2012; Poynter & MacRury, 2009; Steinbrink, Haferburg, & Ley, 2011). Catalyst is an often-used, incorrect and simplistic term to describe urban transformations in hosting cities; catalysts by definition accelerate processes, but do not alter them. Because mega-events have turned from a tool to an agent that plays a significant role in urban policy (Chalkley & Essex, 1999), a more nuanced definition and understanding that causally connects the planning for legacies to their implementation is essential. It is not my intent to dissect the complex decision-making process leading to local legacies, instead I propose the concept of the mega-event heterotopia as a sensitizing device to orient legacy research.

Mega-event heterotopias are the accumulation of legacies in hybrid post-event urban systems. Heterotopias were originally introduced by Michel Foucault (1967), who considered the consequences when utopias are sought to be put into place. *Mega-event heterotopias* manifest the temporary *mega-event utopia* (just like other utopian and dystopian visions) as legacy imprints into the long-term realities in hosting cities. For example, the Olympic transformation has an IOC legacy pattern:

<sup>&</sup>lt;sup>9</sup> Sources not publicly available, collected during ethnographic research in bidding city.

<sup>&</sup>lt;sup>10</sup> Sources not publicly available, collected during ethnographic research in bidding city.

<sup>&</sup>lt;sup>11</sup> Sources not publicly available, collected during ethnographic research in bidding city.

Through asking for detailed information in the bidding phase, it forces the candidate cities to start implementing what will become the working foundation of their future legacies. The IOC...defines this legacy through the questions on the subject contained within our Candidature documentation. (IOC Head of Sustainability and Olympic Legacy, 2013)

One such legacy-question asks to what extent the expected legacies align with local urban planning goals. Depending on the suitability of the fit between the mega-event utopia, other stakeholder visions, and local conditions, discrepancy of outcomes can be observed. For example, while we saw better alignment in Barcelona between both, in Rio we see a clash between the mega-event utopia and the locale. While the urban visions in Rio's 2016 Olympic bid books (2009) are positively aligned, the heterotopian evolution of legacies we witness in Rio de Janeiro is terrifyingly different due to the locale and other stakeholder visions. Like the history of utopic thinking in urban planning, which is littered with lessons of abject failures, the history of Olympic staging has created dystopias. Dystopia, which also has its origins in Greek δυσ- (bad, hard) and τόπος (place) is an undesirable place and society. As the Olympics transform Rio, they artificially create utopic places to house athletes by forcefully relocating urban slums (Vale & Gray, 2013). Similarly, the utopic notion of public support for the Games (and its legacies) promised in the bid books has been shattered by local protest movements, strategic gentrification, and public-space militarization (Gaffney, 2013, 2015).

The heterotopian mega-event concept proposed here reaches far beyond the notion of Olympic urbanism (Munoz, 2006; Viehoff, Poynter, & Carmona, 2015). The concept of the mega-event heterotopia distinguishes itself from Olympic urbanism as follows: rather than being an ex-ante study of actual impacts, the mega-event heterotopia is deductible as idealistic or worsts from diverse stakeholders through pre-event conceptions, broader scale, and its co-influence, co-dependence, and coexistence of legacies. Exemplary rather than focusing on Olympic infrastructures (most notably the Olympic village), heterotopias consider the city-wide urban "othering" of mega-events as they manifest the variety of uand dystopias as legacies into the economy, image, infrastructure, and society of the host (Table 3).

Table 3. Mega-event utopias.	mega-event dystopias.	and mega-event heterotopias.

	Utopia (temporary & legacy)	Dystopia (temporary & legacy)	Ephemeral Planning for Heterotopias
ECONOMY	All gain: no risk	All risk: no gain	Shared gain, shared pain
	Profit-generating, no risk	Cost-overruns of mega-projects	Economic Development of a
	strategy through guarantees,	and mega-event staging	region: Profit/Cost-sharing
	support by public, increased economic activity, influx of	Ex: Sochi	approach with mega-event owners, insurance, equal
	external capital, increased		distribution of benefits
	tourism		
	Ex: Los Angeles		
IMAGE	Athlete experience	Resident experience	City experience
	World-class city, memories,	Security city/terrorism, grass	Local place-marketing: safe,
	attractiveness, sportive, elitist,	roots	inclusive, visioning exercise for
	cultural amenities, media	Ex: Rio de Janeiro	cities
	attention		
	Ex: London		
INFRA-	Venues & Accessibility	Building & Mobility	Urban System
STRUCTURE	Master planning – large scale	Traffic nightmares due to	Urban Development: existing,
	development projects, eg	construction (during), white	flexible, transformable, multi-
	cleaning up of brownfields, new	elephants (post)	purpose, temporal structures
	city part,	Ex: Athens	
	Ex: Barcelona		
SOCIETY	Silver bullet to solve urban	Bullet to increase urban	Targeted legacies
	problems	problems	
	An event is 100% supported if	Deviation of city resources,	Engaged and informed citizens:
	each individual would benefit	distraction from urban priorities	Fair trade offs, realistic
	from mega-event staging <i>Ex: Atlanta</i>	Ex: Boston	expectations

Ephemeral planning for the mega-event heterotopia must master the challenge to appeal to the hosting city (mega-event legacy utopia), to avoid negative legacies (mega-event dystopia), and to please the mega-event owner (mega-event utopia). In order to create heterotopian visions, "good plans [must] marry idealism and realism" (Fischler, 2012, p. 12).

# 5.1. Economic Development of a Region

Governments of host cities envision the mega-event legacy utopia to align with economic growth of their region. This utopian perception is frequently met by two dystopian visions (1) only elites profit from the Games, and (2) tremendous cost-overruns. There is plenty of evidence for both, most notably Russian mega-events (Müller, 2014, 2015a). Anti-Olympic groups propagate those dystopias along three trains of thought (No Boston Olympics, 2015; Nolympia Hamburg, 2015): 1) a recent failed mega-project that burdened the local regional economy, 2) residents are the only ones paying the bill for no benefits and 3) opportunity costs that will occur because the Games are a distraction from important day-to-day tasks. Dystopias have created powerful local grass-roots oppositions that can stop bidding in its tracks as residents have asked for justifications on why their city should bid for a mega-event and have received non-satisfactory answers.

Good planning has to offer fair risk-sharing between mega-event owners and bidders. A sharing agreement should distribute profits fairly and similarly share burdens like cost-overruns. This approach would result in a more realistic and accurate cost-estimating approach given it is in the best interest of both parties. Second, insurance should be acquired to protect against risks like cost-overruns. Mega-projects associated with mega-events run 350% over budget (Zimbalist, 2015). In sum, economic growth of the region, one of the steady goals of urban planning throughout the industrial, modern, postmodern and sustainable planning eras (Fischler, 2012), should be a secured outcome of good planning for a mega-event rather than a lofty goal.

# 5.2. Local Place Marketing through Image Creation

Branding a city and local place-marketing through the Olympics as a desirable utopian vision has been met by dystopian place-avoiding visions. Those were most notably created through the series of mega-events in Rio de Janeiro that have unleashed negative imagery of protests due to the violation of human rights (Gaffney, 2010, 2013). Social media has become the driving force in broadcasting such imagery as print media has been linked to mega-event proponents, e.g. local press cosponsored Hamburg's 2024 bid. In these dystopian visions, residents have taken the center stage as victims of the mega-event planning process that has turned the city into police states governed through violence, fear, and injustice.

In order to create a local-place marketing strategy, the mega-event must be built on positive imagery and compensate fairly for potential losses. Put simply, cities are unwilling to make the trade-off of three weeks of utopian positive press against the dystopian press years leading up to the event dominated by negative imagery, such as cost-overruns, delays, violated worker rights, evictions, and displacements. Guarantees of none violations of human rights, no rent increases, ensuring minority, women and veteranowned businesses participate equally in business opportunities generated by the Games have to be designed jointly and signed publicly before a bid is submitted. To be considered well-planned, those guarantees have to carry public accountability, be inclusive, responsive, and transparent, assign responsibility and list consequences in case of noncompliance. Such guarantees would also be in the best interest of the mega-event owner, because the prestigious brand that the IOC, FIFA and BIE are selling has taken a serious hit over the last two years, as more and more cities decline to bid for the Olympics.

# 5.3. Urban Development through Infrastructure

Aligning the infrastructure utopias with what a city needs for its development is difficult and has lead some to argue that both should be disjoint (Müller, 2015b). Dystopias of urban development are called white elephant<sup>12</sup> legacies; these legacies are undesirable permanent infrastructures and costly to maintain for the host such as unfilled stadia, empty public spaces, vacant accommodations, or underused transport lines. Athens' deteriorating stadia are traumatic examples.

To use a mega-event for urban development, bidding cities must use existing infrastructures, and design flexible, adaptable, temporal, transformable, or multipurpose structures. Investments must be aligned with good-city planning of material equality, cultural diversity, democratic participation, and ecological sustainability (Fainstein, 1999). Planned carefully, mega-events can provide for the better: more housing, more green space, and better urban transport—all needs cities around the world are seeking to meet. The challenge is that the investments have benefits for society at large for which some individuals are willing to accept a fair trade-off:

<sup>&</sup>lt;sup>12</sup> White elephants are precious animals and sign of the owner's status, prestige, and wealth. At the same time, they are very costly because these animals can not be put to work due to their statue.

Mega-events require for people to think a little bit beyond themselves for it to be successful, and so often I think we heard the question what's in it for me here in Boston. And while I think that's a perfectly legitimate question, a big event has to be more than just that (CEO of Boston 2024 Partnership Inc.)

# 5.4. Public Participation via an Engaged Society

Bidding for the Games in democratic countries has become a decision that the public must make. Dystopian visions have dominated the decision-making process evident through the series of publicly rejected failed bids for the 2022 Winter Olympics and 2024 Summer Olympics.

We're not impacting the priorities of the city and the state, we are aligned with the priorities of the city and the state, and we are that forcing mechanism and that catalyst to get those things done that you the public say that we need to get done. A big part of the challenge we faced was that the public, and certainly the opposition, never believed that that would really be possible. And believed that this bid and subsequent host planning and executing of the Games would consume and overwhelm all other civic priorities at the state and city level. (Source: Boston 2024 Vice president of international Strategy)

In order to assess whether a mega-event can be beneficial to the city for regional development, local place marketing, and urban development, it must be publicly planned, decided on, and evaluated. In short, megaevents must be openly governed. Open governance has to be managed online serving as a knowledge repository, active participation portal, and public decisionmaking tool. Targeted legacies have to be identified that benefit the host and are essential for the Olympics, while burdensome legacies have to be evaluated against the risk and potential benefits the mega-event could bring. In governing openly, Healey (2003) suggests that communicative planning holds the potential to realize a "process dream"—an economically, environmentally, and socially sustainable society that embraced both collaboration and diversity to create a good city.

# 6. Conclusions

Legacies have been perceived as relatively unsystematic, place-specific outcomes of mega-event staging that can be grouped into various categories (Cornelissen et al., 2011; Malfas et al., 2004; Preuss, 2015, 2016; Ritchie, 1984). In contrast, I propose that legacies *economical, pictorial, infrastructural, societal and so forth*—are shaped by an imaginary ideal, the megaevent utopia. Therefore, what has been perceived as a somewhat muddled and messy legacy creation process has a systematic pattern that can be deduced through its mega-event utopia. Consequently, the mega-event utopia can explain the systematic creation of legacies and the reshaping of hosts and are one of the most powerful visions of modern times that can radically restructure urban systems.

As mega-events progress as ever more powerful transformers into this century, mega-event heterotopias as hybrid post-event landscapes continue to manifest the temporary mega-event utopia as legacy imprints into the long-term realities in hosting cities. In the context of globalization, mega-event utopias can therefore also provide a lens of interpreting how global forces shape local outcomes (Swyngedouw, 1992; Whittaker, 2011). As mega-events continue to grow in size, scope, and scale, legacies have become of crucial importance to bidders. Because bidding governments frequently adhere to the long-established mega-event ideals to win the bid, mega-event utopias have become real concepts that intervene in urban planning agendas and consequently deserve acknowledgement by planning theorists and practitioners as powerful utopias that transform contemporary cities.

Introducing the mega-event utopia, dystopia and heterotopia concepts suggests a model that can explain the well-known discrepancy of problematic legacies post-event. While I only introduced one megaevent utopia and exemplified its utopian imprints on hosts, mega-event heterotopias can shed light on how different utopias and dystopias of various stakeholders are negotiated, compromised and adapted. In understanding this legacy creation, the planning process instead of the planning outcomes has to become center-stage (Kassens-Noor, Wilson, Müller, Maharaj, & Huntoon, 2015). Process-focused, the three concepts introduced here direct new thinking in relation to planning policy for grand urbanism plans. They raise new questions around which temporary and legacy utopian and dystopian visions diverse stakeholders hold for mega-events; how these change in the discourse of bidding or staging; how each vision is adapted, negotiated and changed in the heterotopia post mega-event; and how local political, institutional, economic and social setting, stakeholder, leadership, management strategy, economic and financial mechanism play their role in creating the heterotopian legacy landscape? These three concepts also could affect city bids when they start to be conceived around realistic expectations of what a mega-event could and should accomplish in the context of the mega-event utopia and the locale. Understanding the scale of discrepancy of visions of diverse localstakeholders with the mega-event utopia could also influence the IOC's decision making process in realistically judging the legacies their Games will leave in bidding cities.

#### Acknowledgments

I thank Dr. Andrew Smith for his continuous encouragement to publish my theory on mega-events. I am also indebted to the many colleagues that provided constructive feedback to drafts of this article including Professors Janice Molloy, Trixie Smith, Manuel Colunga, Wen Li, Chris Gaffney, Martin Müller, and Mark Wilson.

#### **Conflict of Interests**

The author declares no conflict of interests

#### References

- Andranovich, G., Burbank, M., & Heying, C. H. (2001). Olympic cities: Lessons learned from mega-event politics. *Journal of Urban Affairs*, *23*(2), 113-131.
- Andreff, W. (2012). The winner's curse: Why is the cost of mega sporting events so often underestimated? In W. Maenning & A. Zimbalist (Eds.), *International handbook on the economics of mega sporting events* (pp. 37-69). Northampton, MA: Edward Elgar Publishing, Inc.
- Bishop, P., & Williams, L. (2012). *The temporary city*. London: Routledge.
- Bond, D. (2012, 6 December). European Championship: Uefa to hold 2020 finals across continent, *BBC*. Retrieved from http://www.bbc.co.uk/sport/0/foot ball/20631963
- Bovy, P. (2004). High performance public transport: A must for very large events. *Public Transport International*, 53(2), 20-23.
- Broudehoux, A. M. (2007). Spectacular Beijing: The conspicuous construction of an Olympic metropolis. *Journal of Urban Affairs*, *29*(4), 383-399.
- Burbank, M., Andranovich, G., & Heying, C. H. (2001). Olympic dreams: The impact of mega-events on local politics. Boulder, CO: Lynne Rienner.
- Cashman, R. (2006). *The bitter-sweet awakening: The legacy of the Sydney 2000 Olympic games*. Sydney: Walla Walla Press.
- Cashman, R. (2011). *Sydney Olympic park 2000–2010*. Sydney: Walla Walla Press.
- Chalkley, B., & Essex, S. (1999). Urban development through hosting international events: A history of the Olympic Games. *Planning Perspectives*, *14*, 369-394.
- Chappelet, J. L. (2012). *Have the Olympics become too big?* Paper presented at the The Olympic Games: Meeting New Global Challenges, Oxford University Conference.
- Clarysse, W., Remijsen, S., Haiying, Y., Jing, W., & Xiang, W. (2012). Ancient Olympics. Retrieved from http://ancientolympics.arts.kuleuven.be/eng/TA000 EN.html
- Coaffee, J. (2011). Urban regeneration and renewal. In J. R. Gold & M. M. Gold (Eds.), *Olympic cities, city*

agendas, planning and the world's games, 1896–2012 (pp. 150-164). New York: Routledge.

- Cornelissen, S., Bob, U., & Swart, K. (2011). Sport megaevents and their legacies: The 2010 FIFA world cup. *Development Southern Africa*, *28*(3), 305-306.
- Essex, S., & Chalkley, B. (1998). The Olympic Games: Catalyst of urban change *Leisure Studies*, *17*(3), 187-206.
- Fainstein, S. S. (1999). Can we make the cities we want? In S. Body-Gendrot & R. A. Beauregard (Eds.), *The urban moment* (pp. 249-272). Thousand Oaks, CA: Sage.
- Fischler, R. (2012). Fifty theses on urban planning and urban planners. *Journal of Planning Education and Research*, *32*(1), 107-114.
- Foucault, M. (1967). *Des espace autres*. Paris: Architecture/Mouvement/Continuité.
- Friedman, J. (2012). The good city in defense of utopian thinking. In S. S. Fainstein & S. Campell (Eds.), *Readings in Planning Theory* (pp. 87-104). West Sussex, UK: Wiley-Blackwell.
- Gaffney, C. (2010). Mega-events and socio-spatial dynamics in Rio de Janeiro, 1919–2016. *Journal of Latin American Geography*, 9(1), 7-29.
- Gaffney, C. (2013). Between discourse and reality: The un-sustainability of mega-event planning. *Sustainability*, 5(9), 3926-3940.
- Gaffney, C. (2015). Gentrifications in pre-Olympic Rio de Janeiro. *Urban Geography*, 1-22.
- Gold, J. R., & Gold, M. M. (2011). *Olympic cities—City* agendas, planning, and the world's games, 1896–2012 (2nd ed.). London and New York: Routledge.
- Gold, J. R., & Gold, M. M. (2012). *The making of Olympic cities*. London and New York: Routledge.
- Gold, J. R., & Gold, M. M. (2016). *Olympic Cities—City* agendas, planning, and the world's games, 1896–2020 (3rd ed.). London and New York: Routledge.
- Goslett, M. (2012, 23 July). Instead of disrupting a different city every four years, the Olympics should always be held in Athens, *Mail Online*. Retrieved from http://www.dailymail.co.uk/debate/article-2177650/ Instead-disrupting-different-city-years-Olympicsheld-Athens.html
- Gratton, C., & Preuss, H. (2008). Maximizing Olympic impacts by building up legacies. *International Journal of the History of Sport*, *25*(14), 1922-1938.
- Grix, J. (Ed.). (2014). *Leveraging legacies from sports mega-events: Concepts and cases*. Hampshire, UK: Palgrave Macmillan.
- Grix, J., & Carmichael, F. (2011). Why do governments invest in elite sport? A polemic. *International Journal of Sport Policy and Politics*, 4(1), 73-90.
- Healey, P. (2003). Collaborative planning in perspective. *Planning Theory, 2*, 101-123.
- Hiller, H. H. (2000). Mega-events, urban boosterism, and growth strategies: An analysis of the objectives and legitimations of the Cape Town 2004 Olympic bid. *In*-

ternational Journal of Urban and Regional Research, 24(2), 439-458.

- Hiller, H. H. (2006). Post-event outcomes and the postmodern turn: The Olympics and urban transformations. *European Sports Management Quarterly*, *6*(4), 317-332.
- Horne, J. (2007). The four 'knowns' of sports megaevents. *Leisure Studies*, *26*(1), 81-96.
- International Olympic Committee. (2008). *Games of the XXXI Olympiad 2016 working group report*. Lausanne, France: IOC.
- International Olympic Committee. (2009a). *Report of the 2010 IOC evaluation commission*. Lausanne, France: IOC.
- International Olympic Committee. (2009b). *Report of the 2016 IOC evaluation commission. Games of the XXXI Olympiad.* Lausanne, France: IOC.
- International Olympic Committee. (2015). Revenue sources and distribution. Retrieved from http:// www.olympic.org/ioc-financing-revenue-sourcesdistribution?tab=sources
- Jago, L., Dwyer, L., Lipman, G., Lill, D., & Vorster, S. (2010). Optimising the potential of mega-events: An overview. *International Journal of Event and Festival Management*, 1(3), 220-237.
- Kassens-Noor, E. (2012). *Planning Olympic legacies: Transport dreams and urban realities*. Oxford: Routledge.
- Kassens-Noor, E., Wilson, M., Müller, S., Maharaj, B., & Huntoon, L. (2015). Towards a mega-event legacy framework. *Leisure Studies*, *34*(6), 665-671.
- Kontokosta, C. (2012). The price of victory: The impact of the Olympic games on residential real estate markets. *Urban Studies*, *49*(5), 961-978.
- Liao, H., & Pitts, A. (2006). A brief historical review of Olympic urbanization. *The International Journal of the History of Sport*, *23*(7), 1232-1252.
- Malfas, M., Theodoraki, E., & Houlihan, B. (2004). Impacts of the Olympic games as mega-events. *Proceedings of the Institute of Civil Engineers, Municipal Engineer, 157*(ME3), 209-220.
- Moore, T. (1516). Utopia.
- Müller, M. (2014). How Mega-events capture their hosts: event seizure and the World Cup 2018 in Russia. Social Science Research Network. doi:10.1080/ 01944363.2015.1038292
- Müller, M. (2015a). After Sochi 2014: costs and impacts of Russia's Olympic Games. *Eurasian Geography and Economics*, 55(6), 628-655.
- Müller, M. (2015b). The mega-event syndrome: Why so much goes wrong in mega-event planning and what to do about it. *Journal of the American Planning Association*, *81*, 1-12.
- Müller, M. (2015c). What makes an event a megaevent? Definitions and sizes. *Leisure Studies*, *34*(6), 627-642.
- Munoz, F. (2006). Olympic urbanism and Olympic villag-

es: Planning strategies in Olympic host cities, London 1908 to London 2012. *The Sociological Review*, *52*(s2), 175-183.

- No Boston Olympics. (2015). Why oppose Boston 2024? No Boston Olympics. Retrieved From http://www. nobostonolympics.org/why\_oppose\_the\_games
- Nolympia Hamburg. (2015). Acht Mythen rund um die Hamburger Olympia-Bewerbung. *Nolympia Hambu*rg. Retrieved from http://www.nolympiahamburg.de/mythen.html
- Plato. (380 BC). The Republic.
- Poynter, G., & MacRury, I. (2009). *Olympic cities: 2012* and the remaking of London. Farnham, UK: Ashgate.
- Preuss, H. (2015). A framework for identifying the legacies of a mega sport event. *Leisure Studies*, 1-22.
- Preuss, H. (2016). A theory of mega sport event legacies. In G. B. Cunningham, J. S. Fink & A. Doherty (Eds.), *Routledge handbook of theory in sport management*. New York: Routledge.
- Rio 2016. (2009). *Candidature file for Rio de Janeiro to host the 2016 Olympic and Paralympic Games*. Rio de Janeiro: Rio 2016.
- Ritchie, J. B. R. (1984). Assessing the impact of Hallmark events: Conceptual and research issues. *Journal of Travel Research*, 23(1), 2-11.
- Roche, M. (2003). Mega-events, time and modernity. *Time & Society*, 12(1), 99-126.
- Short, J. R. (2008). Globalization, cities and the summer Olympics. *City: Analysis of Urban Trends, Culture, Theory, Policy, Action, 12*(3), 321-340.
- Smith, A. (2012). *Events and urban regeneration. The strategic use of events to revitalise cities*. Oxford: Routledge.
- Smith, A. (2014). Leveraging sport mega-events: New model or convenient justification? *Journal of Policy Research in Tourism, Leisure and Events, 6*(1), 15-30.
- Smith, A., & Fox, T. (2007). From 'event-led' to 'eventthemed' regeneration: The 2002 Commonwealth games legacy programme. *Urban Studies*, *44*(5/6), 1125-1143.
- Steinbrink, M., Haferburg, C., & Ley, A. (2011). Festivalisation and urban renewal in the Global South: sociospatial consequences of the 2010 FIFA World Cup. South African Geographical Journal, 93(1), 15-28.
- Swyngedouw, E. (1992). The mammon quest: 'glocalization', interspatial competition and the monetray order: The construction of new scales. In M. Dunford & G. Kafkalas (Eds.), *Cities and regions in the New Europe.* London: Belhaven Press.
- Vale, L. J., & Gray, A. (2013). The displacement decathlon. *Places Journal.* Retrieved from https://places journal.org/article/the-displacement-decathlon
- Viehoff, V., Poynter, G., & Carmona, M. (2015). *Megaevent cities*. Farnham, UK: Ashgate Publishing Limited.
- Whittaker, T. (2011). Between the dirty and the pretty: Bodies in utopia in dirty pretty things. *International*

Journal of Cultural Studies, 14(2), 121-132. Wilson, H. (1996). What is an Olympic city? Visions of Sydney 2000. *Media, Culture and Society, 18,* 603-618.

#### About the Author



#### Dr. Eva Kassens-Noor

Eva Kassens-Noor is an Associate Professor of Urban and Transport Planning in the School of Planning, Design, and Construction at Michigan State University. She holds a joint appointment with the Global Urban Studies Program and is an Adjunct Associate Professor in the Department of Geography, Environment and Spatial Sciences. Eva Kassens-Noor is currently on sabbatical (2015/2016) as a Visiting Associate Professor in the Department of Urban Studies and Planning at the Massachusetts Institute of Technology.

Zimbalist, A. (2015). Circus maximus. The economic

gamble behind hosting the olympics and the world cup. Washinton, DC: Brookings Institution Press.



#### Commentary

# Planning in/for/with the Public

# Ulf Strohmayer

School of Geography & Archaeology, The National University of Ireland, H91 TK33 Galway, Ireland; E-Mail: ulf.strohmayer@nuigalway.ie

Submitted: 23 February 2016 | Accepted: 3 March 2016 | Published: 18 March 2016

#### Abstract

This commentary traces key issues attaching to the use of the word 'public' within planning practices and theories. It argues for an alternative, non-binary engagement with public practices that may profit from being cast in a Foucauldian language and epistemology.

#### Keywords

alternative practices; dispositive; Foucauldian language; public sphere

#### Issue

This commentary is part of the issue "Urban Forms and Future Cities", edited by Luca D'Acci (Erasmus University Rotterdam, The Netherlands), Tigran Haas (KTH Royal Institute of Technology, Sweden) and Ronita Bardhan (Indian Institute of Technology Bombay, India).

© 2016 by the author; licensee Cogitatio (Lisbon, Portugal). This article is licensed under a Creative Commons Attribution 4.0 International License (CC BY).

Urban planning in general, and discursively motivated practices attaching to urban form in particular, are beholden in many ways to notions of a 'public'. In fact, it would not be an exaggeration to say that urban planners continue to grapple with the idea and reality of the 'public' in many relevant contexts. It is also one of those terms that are customarily invoked when urban planning makes headlines in different media: from concerns over 'public' access to public consultation processes, from normative practices embedded in a 'public sphere' to public relations, from 'public sector' involvement through 'public' policy to the everyday concerns of 'public' housing and 'public' transport-the notion of something 'public' marks a dimension we as planning practitioners or theoreticians (or both) ignore at our individual and collective peril. This brief intervention aims to illuminate the outer contours of this 'grappling' in an attempt to open up future productive conversations in the pages of Urban Planning. There are at least three aspects of 'the public' that concern us here.

The first of these and arguably the aspect commonly associated with the word 'public' in many presentday contexts emerges within the history of urban planning in Europe. Indeed, it is at the turn of the 17<sup>th</sup> century that we can locate the origins of modern urban planning—as distinct from largely undirected urbanisation processes more generally or earlier notions of the 'ideal city'-in the articulations of concerns for 'a public' in practices associated with Henri IV and his grand commissioner of highways and public works, Maximilien de Béthune, Duke de Sully. In these practices, urban planning began to influence the design of public spaces as key in the improvement of the quality of urban life. A result of such meddling in urban affairs sees a more clearly articulated distinction between 'public' and 'private' spaces emerge, according to both different instruments in the developing practices of urban planning. The urban spaces that remain from such concerns with and for a 'public'-squares, streets, institutional buildings, parks-often serve as material mementos of these 'public' concerns, as do the laws, decrees and ordonnances that regulated the conditions of their possibility and development (see Ballon, 1991; DeJean, 2014; Strohmayer, 2010). However, decades of neo-liberal privatisations attaching to the public realm (broadly construed) have put an end to this historical trajectory: we no longer separate the public from the private realm—or public from private spaces—as readily as our predecessors did. Between gated communities on the one side and those dockland-type developments that redefine increasing swathes of our cities and faced with increasing obstacles that regulate access to public spaces (entrance fees, metal detectors, roads designated for uses by automobiles), what we designate as 'public' space within a city arguably can no longer be subsumed underneath the designations of old.

Closely related to these historical articulations is the emergence of planning as a set of expert-led public practices. Tied in with the professionalization of procedures related to constructing the built environment and the rise of educational organisations like the École royale des ponts et chaussées (founded in 1747), planning became planning for a public largely conceived as lay people in need of direction and guidance. Initially conceived mostly as a passive recipient of planning decisions, 'the public' throughout the twentieth century nonetheless acquired qualities that defied such easy, binary categorisations. Owing perhaps to perceived colossal failures in (re-)building cities in the aftermath of World War II, expertise over public urban matters began to wane, gradually to be replaced with a redefinition of lay or everyday forms of knowledge. At any rate, gone are the days where planners could act with impunity as experts in matters pertaining to spatial design only to engage with a 'lay' public when the implementation of decisions came to occupy the agenda.

In addition to design and process-centred dimensions, a third aspect of concern here attaches to distinctly normative aspirations associated with the 'public'. Commonly linked more with political philosophy than with engineering, the idea of a 'public' correspondingly embodies sites of encounter and exchange that profit from unexpected events and happenstances as much as allowing for, indeed encouraging, the formation of opinions (Zukin, 1995). We employ the term 'public' in this sense to designate aspects of spaces that invite, rather than discourage, participation in the shaping and reshaping of society. Hence the widely acknowledged historical complicity of a public sphere with the fortunes of bourgeois (and critically protodemocratic and thus modern) society, which was in turn first investigated in the work of Jürgen Habermas (1991). The articulation of such a normatively important public in spatial configurations was a key, if often implicit, part of the planning endeavour, from the symbolic placing of sites (of government, monuments and sites of memory) to the functional embedding of a governmental logic in institutional arrangements. But here as well, chiefly as a result of technological change, spatial orderings of old no longer apply (Acconci, 1990). A public opinion that increasingly no longer requires salons to debate, cafés to read, city halls to submit forms or cinemas to watch films, will have to connect differently to the material world.

All of the contexts invoked above share a certain framing of the public as one pole of a binary distinction. Be it in the form of a 'public'-'private,' as a variant

of the 'expert'-'lay' dichotomy or expressed in terms of an 'a-spatial'-'spatial' (or 'open' versus 'closed') characteristic, publics emerge as determined by and simultaneously contingent upon dualistic structural properties. At the same time, as we have seen, most twenty-first century planners no longer dwell on such crude, dualistic distinctions, preferring instead to acknowledge the situated and constructed nature of urban space. The idea, for instance, of positioning 'a public' antonymically towards some 'private' realm, practice or space is all but anathema for anyone working in academia, planning or civil society more generally. Akin to the dissolution of the old binary distinction between 'agency' and 'structure' into a wide array of practice-based approaches, the very idea of a 'public,' involving any of the material, practical and normative aspects invoked above, is today articulated as a spectrum of sorts, involving coconstitutive aspects alongside socially constructed practices. To wit, the now customary practices of 'public consultations,' 'stakeholder involvement' or similar forms of participatory planning processes would appear to involve just that: an opening of traditional opposites towards novel, spectral and process-dependant positionings. It would appear that we have learned to work with what we've got: any particular situation thus begets its own kind of public along the three axes central to this commentary.

In reality, however, such innovative practices are often hampered by an underlying notion of the (or a) public as a unified field of practice, a singular articulation of civil society. The sticking point in all of this is, of course, the possibility, actuality, non-appearance, or success of contestation. All three of the axes cited earlier encounter this challenge to their stability and epistemic or practical usefulness at some point; being able to account for its condition of possibility and impossibility is what conceptual and practical labour is all about. A contestation, we hasten to add, which itself is not cut from a unified block but comes in the form of legal forms of wrangling, refusal to co-operate, outright resistance, an insistence on non-compatible autonomy or, chiefly in the Global South, subaltern forms of experience (see Legg, 2011).

So what kind of 'public' would allow urban planners and those interesting in planning from a theoretical position to conceptualise non-dualistic and 'open' practices? An alternative approach would identify a distinctly different conceptualisation of 'the public' that attributes characteristics not found in other concepts and from thence associates practices to it. Rather than embed the notion of a public within stable frames, working and critically engaging with 'the public' and with 'public spaces' would thus appear to require its own repertoire of discourses, practices and engagements more broadly. A good starting point for an engagement of this kind would perhaps reside in the open acknowledgement of the public's phenomenal, rather than ideal or *a priori* material, character. To quote Jacques Derrida vis-à-vis the articulation of public opinion:

"Public opinion does not *express itself*, if one understands by this that it exists somewhere deep down, *before* manifesting itself in broad daylight, as such, in its phenomenality. It *is* phenomenal." (Derrida, 1992, p. 95)

This phenomenal articulation of 'the public', its coming-into-being as a situated constellation that does not predate the moment of its practical or epistemological enunciation *as a public* would potentially invite a different kind of planning as a non-binary practice, capable of addressing all possible articulations attaching to a phenomenal public. Here, intention meets affect no less legitimately than a planning map dwells on aesthetics and reason simultaneously (see for an example: Jensen, Sheller, & Wind, 2015).

Paul Rabinow's justly famous recasting of planning (or 'urbanisme') as social engineering (Rabinow, 1989) with its accompanying shift from conceptualising the 'public' as the site of moral problems to a governmental project still provides a role model of sorts here: its explicit Foucauldian logic reconciles the phenomenal nature of 'a public' (which does not exist outside of its manifestation) with the concrete discourses, technologies and materialities that come to regulate the modern city. The public here emerges as an always contested site of interventions which in turn are characterised by often hegemonic "practice(s) of reason" (Rabinow, 1989, p. 9). Foucault's own term for the emerging constellation recast the 'public' in the form of a dispositif or 'apparatus' (Foucault 1980; for a present-day urban application, see Braun, 2014). In its contentious rendition by Giorgio Agamben, an 'apparatus' is:

"Literally anything that has in some way the capacity to capture, orient, determine, intercept, model, control, or secure the gestures, behaviors, opinions, or discourses of living beings." (Agamben, 2009, p. 14)

Here the regulation of publics and their *simultaneously possible* opening towards chance, alternatives or differently scaled practices becomes tangible, become decentred totalities that are ad hoc in their formation, to alter a formulation borrowed from Bruce Braun (2014, p. 52; see also the excellent introduction in Pløger, 2008). Public discourses about cities become mobile, asymmetric and change as they are scaled, encounter different publics and dynamically adapt to different milieux (McCann, 2011).

As the three dimensions of 'the public' make clear, we are not merely facing an epistemological need for change, the world of planning—or rather: the world we

plan—is changing at such a rate that the juxtapositions of old no longer provide the kind of guidance that we once believed they would. How does one plan for a world in which cars drive in a semi-automated fashion? Certainly not by dis-aggregating the various parts that contribute to form a novel practice into their known properties. Bruno Latour's repeatedly used example of the speed bump (Latour, 1999, p. 186) or road-signs passively monitoring and displaying actually driven speeds in suburban neighbourhoods typify the changing realities of public space and its regulative regimes (more broadly referred to in this particular context as 'traffic planning'). Binary distinctions hold little explanatory or offer direction for normative processes in these examples. Or take the affective and also highly political question of how individual and collective voices are accorded public status in the planning process: does the thought of a unified public help us to understand what is going on (see d'Avella, 2016)? If not, why not pursue a different path?

# **Conflict of Interests**

The author declares no conflict of interests.

#### References

- Acconci, V. (1990). Public space in a private time. *Critical Inquiry*, *16*(4), 900-918.
- Agamben, G. (2009). What is an apparatus? In G. Agamben (Ed.), *What is an apparatus? And other essays*. Stanford, CA: Stanford University Press.
- Ballon, H. (1991). *The Paris of Henri IV. Architecture and urbanism*. Cambridge, MA: MIT Press.
- Braun, B. P. (2014). A new urban dispositif? Governing life in an age of climate change. *Environment and Planning D: Society and Space*, *32*(1), 49-64.
- D'Avella, N. (2016) Manifestations of the market. Public audiences and the cosmopolitics of voice in Buenos Aires. In A. Blok & I. Farías (Eds.), *Urban cosmopolitics. Agencements, assemblies, atmospheres* (pp. 105-124). New York: Routledge.
- DeJean, J. (2014). *How Paris became Paris. The invention of the modern city*. New York: Bloomsbury.
- Derrida, J. (1992). Call it a day for democracy. In J. Derrida (Ed.), *The other heading. Reflections on today's Europe* (pp. 85-95). Bloomington, IN: Indiana University Press.
- Foucault, M. (1980). The confession of the flesh. In C. Gordon (Ed.), *Power/knowledge: Selected interviews and other writings* (pp. 194-228). New York: Pantheon.
- Habermas, J. (1991). *The structural transformation of the public sphere*. Cambridge, MA: MIT Press.
- Jensen, O. B., Sheller, M., & Wind, S. (2015). Together and apart: Affective ambiences and negotiation in families' everyday life and mobility. *Mobilities*,

10(3), 363-382.

- Latour, B. (1999). Pandora's hope: Essays on the reality of science studies. Cambridge, MA: Harvard University Press.
- Legg, S. (2011). Assemblage/apparatus: Using Deleuze and Foucault. Area, 43(2), 128-133.
- McCann, E. (2011). Veritable inventions: Cities, policies and assemblage. *Area*, 43(2), 143-147.
- Pløger, J. (2008). Foucault's dispositif and the city. *Planning Theory*, 7(1), 51-70.
- Rabinow, P. (1989). French modern: Norms and forms of the social environment. Cambridge, MA: MIT Press.
- Strohmayer, U. (2010). Bridges: Different conditions of mobile possibilities. In T. Cresswell & P. Merriman (Eds.), *Mobilities: Practices, spaces, subjects* (pp. 119-136). Surrey, UK: Ashgate.
- Zukin, S. (1991). Landcsapes of power: From Detroit to Disney World. Berkeley, CA: University of California Press.

#### About the Author



#### Prof. Dr. Ulf Strohmayer

Ulf Strohmayer teaches urban geography at the National University of Ireland in Galway. A native of Germany, he studied and taught in Sweden, France, Pennsylvania and Wales before settling in the West of Ireland. He has published widely on social philosophies, historical geographies of modernity and urban planning, with a particular emphasis on the geographies and histories of the French capital.



#### Article

# **Designing Difference: Co-Production of Spaces of Potentiality**

Garrett Wolf <sup>1,\*</sup> and Nathan Mahaffey <sup>2</sup>

<sup>1</sup> Manchester Architecture Research Centre, The University of Manchester, M13 9PL, Manchester, UK;

E-Mail: garrett.wolf@postgrad.manchester.ac.uk

<sup>2</sup> Development Planning Unit, University College London, WC1H 9EZ, London, UK;

E-Mail: nathan.mahaffey.12@ucl.ac.uk

\* Corresponding author

Submitted: 5 January 2016 | Accepted: 7 March 2016 | Published: 22 March 2016

#### Abstract

Design and Planning professionals have long been influenced by the belief in physically and spatially deterministic power over people and the environment, a belief that their representations of space become space. As a result the goal of design often becomes "fixing" or directing behavior and culture instead of letting culture happen. This outlook often prevents designers from engaging critically with culture, through representational space and spatial practice, as a crucial, possibly the most crucial, aspect in the design process. Just as human cultures interact to constantly reproduce and co-produce hybrid cultures, the professional designer and those users and experiencers of design (at whatever scale) must interact to co-produce spaces and places of activity. Through a critique of the practice of placemaking, we highlight the need to differentiate between participation and co-production. Understanding participation as one element of the design process and the role of design at larger scales of co-productive processes can help designers have a better understanding of how spaces are produced, and the role of designers in the creation of spaces of potentiality. Agamben's writing on *potentialities* and Lefebvre's spatial triad offer a theoretical framework to investigate the ethical role of professional designers in society while taking a critical stance against the singular solutions of modernist urban transformation. Spaces of Potentiality are seen here as a designer's simultaneous withdrawal from rational problem solving and deterministic solutions, and an engagement with open source strategies for the co-production of urban space.

#### Keywords

Agamben; autogestion; co-production; differential space; Lefebvre; potentiality; spatial triad

#### Issue

This article is part of the issue "Urban Forms and Future Cities", edited by Luca D'Acci (Erasmus University Rotterdam, The Netherlands), Tigran Haas (KTH Royal Institute of Technology, Sweden) and Ronita Bardhan (Indian Institute of Technology Bombay, India).

© 2016 by the authors; licensee Cogitatio (Lisbon, Portugal). This article is licensed under a Creative Commons Attribution 4.0 International License (CC BY).

#### 1. Introduction

Design and Planning professionals have long been influenced by the belief in physically and spatially deterministic power over people and the environment, a belief that their representations of space become space. As a result the goal of design often becomes "fixing" or directing behavior and culture instead of letting culture happen. This outlook often prevents designers from engaging critically with culture, through representational space and spatial practice, as a crucial, possibly the most crucial, aspect in the design process.

Just as human cultures interact to constantly reproduce and co-produce hybrid cultures, the professional designer and those users and experiencers of design (at whatever scale) must interact to co-produce spaces and places of activity. Through a critique of the practice of placemaking, we highlight the need to differentiate between participation and co-production. Understanding participation as one element of the design process and the role of design at larger scales of co-productive processes can help designers have a better understanding of how spaces are produced, and the role of designers in the creation of spaces of potentiality.

Placemaking, while having existed for several decades, has become the term du jour, for the expression of new urbanist strategies. However, it is simply the newest iteration in a line of new urbanist "processes" which harness the production of abstract space. Placemaking is a contradictory process that despite claiming to "make" place and have transformative properties actually serves to dominate and homogenize spaces through generalized rules independent of context. These generalized rules and the common perspective amongst designs and planners that behavior and activity can be controlled through the physical environment can be linked to behaviorist ideas of space and a deeper environmental determinism. As scholars once believed that environments produced cultures and individuals, designers often fall into the same trap, believing that they can control people's' movements and behaviors. These ideas can be traced to ideas of the Chicago School of Sociology, which had a profound impact on how designers and planners understood cities, and the influence of space on people (Wolch, Pincetl, & Pulido, 2001).

When you have designer (or planner or developer) driven processes, even when they include collaboration and engagement, the spaces that are produced are all rooted in the professional perspective of designer, this means both in the case of the individual designer, but also the shared outlook of the field of design. As a result of space being constantly produced (and reproduced) from this perspective, you get space that tends towards homogeneity, that shares the characteristics thought, by the designer, to be important either to design or the community. Only when design can reach the production of space through co-production, with the community or user group as equal partner in the creation of knowledge about a place, the role of the knowledge in design, and design itself. If this engagement can be seen as between a designer and a community, both possess necessary knowledge for production that the other does not, it is a recognition of the importance of these knowledges and respect for them that allows co-production to occur. Through this coproduction, designers can avoid the pitfalls of practices such as placemaking by creating spaces that uniquely respond to the deep contextualization that can be achieved through the process of co-production.

The problematic of the notion of 'participatory design' embedded within hegemonic processes and 'tyranny' has been critiqued by many (Awan, Schneider, & Till, 2011; Cooke & Kothari, 2001; Jenkins & Forsyth, 2010; Jones, Petrescu, & Till, 2005; Till, 2009). Still, designers partner with the usual suspects and continue offering their (improved) services to new clients, rather than changing their services and partnerships to address underlying systemic issues. It is not our intention to promote another label or term (such as coproduction) as the new best practice or a new set of rules, but rather just the opposite, to offer a critical stance, and develop a clearer shared understanding of the intended impact of co-production, and to emphasize the need to reposition the role of design to facilitate community control over the production of space. There is also a need to differentiate between movements that claim to improve conventional processes, by merely disguising them with new tools, and those that seek to reposition their role in different processes, with different actor groups.

The coupling of Lefebvre and Agamben serves to set a point of departure for a goal and a methodology for co-production. These thinkers can be used to rethink the act of design, and intertwine critical design practice with everyday spatial practice, rather than refining technocratic problem solving and delivery of solutions. By simultaneously withdrawing from the "potential to actualize" and engaging with the creation of "spaces of potentiality," the act of design becomes 1) a withdrawal from and resistance to forces of development that create inequality and exclude sections of society and 2) an engagement with dynamic, hybrid processes that enable a multiplicity of actors, other forms of knowledge, other forms of production, and other potentialities to manifest.

# 2. Producing Differential Space

The idea of space conjures a variety of images in the mind, some very clear and specific, others ethereal. In this context of the production of space, let us take space to mean the site of interaction. This image of interaction allows us to move beyond social space, because the interactions that occur within this space go beyond the social.

Lefebvre's theory on the production of space is based on his three-dimensional dialectic (Schmid, 2008). This conceptual triad is made up of conceived, perceived, and lived. Christian Schmid explains the moments of the triad as "material social practice"; "language and thought"; "and the creative, poetic act" (Schmid, 2008, p. 33). This is Lefebvre's understanding of social reality, and he applies it to a variety of fields, most famously space. Each part of the conceptual triad is a moment in the process of creation of social reality (Lefebvre, 1974/1991). Lefebvre translates his conceptual triad into spatial terms to explain the production of space: spatial practice, representations of space, and spaces of representation. This spatial triad links these three moments, which interact to produce space.

Spatial practice is the interaction of a person or thing with other people and things. This interaction is influenced by the context of the interaction. Spatial practice is the negotiation of physical space, "space that is generated and used". This negotiation is a society "deciphering" space. This deciphering of space is linked to physical form people's perceptions of daily and urban reality. These spatial practices structure "daily routine" and "the routes and networks which link up the places set aside for work, 'private' life and leisure" (Lefebvre, 1974/1991, p. 38). This structure "ensures societal cohesion, continuity, and a specific spatial competence" (Merrifield, 1993, p. 524). For Lefebvre, this space is concrete, material, physical, or real space.

Representations of space are conceptualizations of space. Spaces represented on paper through plans, maps, and mathematics. This also equates to mental space, space that is conceived by those with knowledge and power, to be imposed. For Lefebvre this is the space of architects, planners, engineers, urbanists, and technocrats. "This is the dominant space in any society (or mode of production)" (Lefebvre, 1974/1991, p. 39) and is "intimately tied to relations of production and to the 'order' those relations impose, and hence to knowledge, to signs, to codes, to 'frontal' relations" (Lefebvre, 1974/1991, p. 33). This is Lefebvre's abstract, mental, geometric, or imagined space.

Representational space is the space of everyday life. This space is directly lived by 'inhabitants' and 'users' through "associated images and symbols" (Lefebvre, 1974/1991, p. 39). As representations of space are dominant, so representational spaces are dominated. Lived space is the site of informal local knowledge, because this knowledge is elusive, those who conceive space seek to master and control it (Elden, 2004; Merrifield, 2006).

Andy Merrifield reminds us that "relations between conceived-perceived-lived spaces aren't ever stable, nor should they be grasped artificially or linearly" (Merrifield, 2006, p. 111). This is important lest we forget the perpetual dynamism of the production of space and the dialectical relationship amongst the three moments of the spatial triad. The spatial triad is not a precise formula, but rather an analytical method for how space is produced in historico-socio-geographic context.

"Lefebvre has been around long enough to know that lived experience invariably gets crushed and vanquished by the conceived" (Merrifield, 2006, p. 111). So, why is this important? Stuart Elden explains it well:

"Concrete space is the space of gestures and journey's of the body and memory, of symbols and sense. This concrete content, of time inscribed in a space is misunderstood by reflexive thought, which instead resorts to the abstract space of vision, of geometry. 'Abstract space is measurable' (Lefebvre, 1970/2003). Architects and urbanists work with this abstract space, this paper space of drawings, and are divorced from the level of the 'lived' in a dual sense. This is because, as well as abstracting from it in their understanding, they then project this understanding back onto the lived level. As Lefebvre notes, the plan does not rest innocently on paper on the ground it is the bulldozer that realizes these 'plans'. 'Space has long ceased to be a passive geographic or empty geometric milieu. It has become *instrumental*' (Lefebvre, 1970/2003).

In order to make progress in understanding space we need to grasp the concrete and abstract together. As Lefebvre argued in Dialectical Materialism, if only one is grasped and turned into an absolute, a partial truth becomes an error: 'By rejecting a part of the content it gives sanction to and aggravates the dispersion of elements of the real' (Lefebvre, 1970/2003). Just as Lefebvre described the state as a 'realized abstraction' (Lefebvre, 1976, p. 67), space too is a realized (in both senses of the word) abstraction. Here there is a balance struck-a dialectical relation-between idealism and materialism. Space is a mental and material construct. This provides us with a third term between the poles of conception and perception, the notion of the lived." (Elden, 2004, pp. 189-190)

As Lefebvre states, and as evidenced by *The Production* of *Space* there are a multitude of spaces. In addition to the spatial triad, and in the context of the argument for a co-production of spaces of potentiality, abstract and differential space are particularly relevant, helping to illustrate the space that has resulted from the predominant production of space today, and how space may be produced differently.

Abstract space is real space generalized or abstracted, the materializations of the domination of conceived space (Merrifield, 2006). Ideas of abstract space are influenced by behaviorist ideas of space, that space can control people's movements and behavior. This understanding is influenced by traditions of environmental determinism and ideas of the Chicago School of Sociology (Wolch et al., 2001). This manifests in two ways in design and planning. First through the "expertise" of the designer as the possessor of knowledge, and second through the designer as creator, who will use that knowledge to influence people and behavior. In this way, abstract space is particularly interesting because it acts both negatively and positively. It acts negatively by destroying difference, by attempting to homogenize all manner of spaces. Abstract space also acts positively, because it produces something new, replacements for the various spaces that it generalizes (Lefebvre, 1974/1991; Stanek, 2008, 2011). Abstract space is highly complex, and with complexity there can appear contradictions. Within these contradictions lies the opportunity to combat and resist abstraction.

"The reproduction of the social relations of production within this space inevitably obeys two tendencies: the dissolution of old relations on the one hand and the generation of new relations on the other. Thus, despite—or rather because of—its negativity, abstract space carries within itself the seeds of a new kind of space. I shall call that new space 'differential space', because, inasmuch as abstract space tends towards homogeneity, towards the elimination of existing differences or peculiarities, a new space cannot be born (produced) unless it accentuates differences." (Lefebvre, 1991, p. 52)

This is the opportunity presented to those involved in the creation of space. The inherent opportunity created by abstract space in its attempt to homogenize and control, can be seized upon to create and inject spaces of difference. It is the job of the designer to understand the abstract space and strive to analyze perceived and lived space to create the spaces of potentiality. Spaces of potentiality directly contradict the ideas of homogeneity through co-production with people and material acting and interacting with and within the everyday.<sup>1</sup>

Differential space resists homogenization because instead of being dominated by conceived space, it is rather lived space that dominates the production of differential space. Lived space helps to produce the dynamic uniqueness that people produce in the everyday. This underpins Lefebvre's idea of the right to difference. This right to difference is the right to resist generalization, the right to not be forced into categories or spaces which attempt to fix and homogenize (Lefebvre, 1974/1991; Lefebvre, 1970/2003; Milgrom, 2008). Understanding this "difference" is important to how designers and planners can participate in the coproduction of differential spaces, which necessarily involves constant co-creation of design and planning ideas and goals with those in lived space, and the resistance to homogenization.

The right to difference is a powerful architectural thought, which can be understood through the spatial triad and how space is produced. By seeing differential spaces as a goal of the design process, designers can seek to turn sites of domination into sites of resistance. Using co-production to actively achieve spaces of difference, can help lead to the architectural *autogestion* of a community, and the continuous potentiality of a community's space. Lefebvre argues that *autogestion* can serve to resist homogenization, and thus produce differential space at a variety of scales (Brenner & Elden,

2009; Elden, 2004; Lefebvre, 1978/2009; Lefebvre, 1979/2009).

Autogestion is literally defined "selfas management", but is better understood conceptually as "workers' control" or "grassroots democracy" (Brenner & Elden, 2009; Brenner, Marcuse, & Mayer, 2012; Elden, 2004; Lefebvre, 1966/2009; Lefebvre, 1979/2009). As a concept it has additional characteristics as a "process through which participants continually engage in self-criticism, debate, deliberation, conflict, and struggle" (Brenner & Elden, 2009, p. 16). Architectural autogestion can be understood then as a community's collective management of their own space, built environment, and the conditions of its production. The constant evaluation and critique of a given space and its production, resulting from architectural autogestion also leads to the flexibility and potentiality of the space, its production, and usage.

For Lefebvre autogestion is the only way for people to appropriate or reappropriate control over their own life (Brenner & Elden, 2009). The same applies in design and planning through the autogestion of space, or self-management of space. This autogestion of space or architectural *autogestion*, is grounded in people reappropriating control over the conditions of the production, and continuous reproduction, of their space. Designers can facilitate architectural autogestion through a commitment to co-production. This coproduction transfers the control over the production of space to the inhabitants of lived space and the producers of differential space. Co-production of space resists generalization, because instead of designs and plans producing a constantly homogenizing abstract space, co-produced space redistributes control of design to those that reside within the everyday life that the designs or plans are intended for. Additionally, since the inhabitants of this lived space control the production of their space, they also retain control and ownership over the continuous management and reproduction of the space. Thus, co-production can be used to ultimately achieve architectural autogestion. Lefebvre describes autogestion as an opening "toward the possible" (Lefebvre 1966/2009, p. 150). This possible, in terms of space is differential space, but it is also an understanding that space is dynamic, with constant potentiality. For Lefebvre, autogestion is not a fixed condition, but "must continually be enacted" (Lefebvre, 1979/2009, p. 135). For architectural autogestion the constant potentiality of space results from the constant critique and evaluation of space through its continuous management.

It is precisely through the engagement with perceived and lived spaces, but in particular lived spaces that allows architects and planners to understand space as a whole and the production of space as a whole process. By engaging in the deeply contextual nature of perceived and lived space, designers can bet-

<sup>&</sup>lt;sup>1</sup> The everyday is a term used in the philosophical writings by Lefebvrian scholars. It is understood to mean the space and time within which people and things interact with each other. It is a conceptual description, which alludes to Lefebvre's scholarship on everyday life.

ter understand the triadic dialectical relationships of the spatial triad, and use this to alter and disrupt conceived space. This understanding can help shift the production of space, to a co-production of differential lived space with the people and communities they are responsible for engaging with, helping communities achieve architectural autogestion. By engaging with the real and imagined moments of space and how they intertwine and relate; to understand the physical, mental, and symbolic spaces, the movement within and through, the relations simultaneously amongst them all is to begin to grasp the process of the production of space. By grasping this, and understanding the designer's own role in the process, not only through the conception of space, but through the analysis, understanding, and engagement with perceived and lived space, designers can escape the established production of homogeneity enacted through conceived space to abstract space and the domination of these over lived space. Through engagement not just of the concepts of perceived and lived, but the people, things, movements and places that make up perceived and lived space, designers can strive to participate in the production of spaces of difference, spaces that are not intended as a destination, but rather designed to be in process, dynamic, and constantly interacting and reproducing differential space through the moments of the spatial triad, spaces of constant potentiality.

# 3. Spaces of Potentiality

Agamben's writing on *Potentialities* serves not as a supplement to Lefebvre, but as a link between Lefebvre and the professional design disciplines, towards a methodology for connecting concrete and abstract space. This analytical framework explores a way to reconceptualize and reposition the role of design to deal with this dialectical relationship. This section will elaborate the notion of 'spaces of potentiality,' seen here as the result of a designer's simultaneous withdrawal from rational problem solving and deterministic solutions, and an engagement with open source strategies for the co-production of urban space.

Where Aristotle posits potentiality and actuality as interrelated opposites, Agamben ventures beyond the binary of potential/actual. Rather than viewing potential as something that becomes actual, he sought to manifest or illuminate a mode of existence of potentiality. He states that potentiality is "not simply non-Being, simple privation, but rather the existence of non-Being, the presence of an absence" (Agamben & Heller-Roazen, 1999, p. 179).

Agamben, rather than describe *impotentiality* as the privation of *potentiality*, expands Aristotle's logic to mean that existing in the mode of potentiality means both the potential to be and not be, "Beings that exist in the mode of potentiality are capable of their own impotentiality, and only in this way do they become potential. They can be because they are in relation to their own non-Being" (Agamben & Heller-Roazen, 1999, p. 182). Being capable of our own impotentiality fundamentally acknowledges our ability to not act, or to be inoperative, to step out of the ever flowing current that demands production.

"Deprived of the experience of what he can not do, today's man believes himself capable of everything...precisely when he should instead realize that he has been consigned in unheard of measure to forces and processes over which he has lost all control. He has become blind not to his capacities but to his incapacities, not to what he can do but to what he cannot, or can not, do." (Agamben, 2010, p. 44)

Agamben begins to interrogate the relationship between potentiality and impotentiality by asking, "How is it possible to consider the actuality of the potentiality to not-be? The actuality of the potentiality to play the piano is the performance of a piece for the piano; but what is the actuality of the potentiality to notplay?" (Agamben & Heller-Roazen, 1999, p. 183).

Further exploring the potentiality to not do, in the chapter entitled 'Bartleby' of The Coming Community, Agamben states that "The perfect act of writing comes not from a power to write, but from an impotence that turns back on itself and in this way comes to itself as a pure act (which Aristotle calls agent intellect)", then goes on to describe "Bartleby, a scribe who does not simply cease writing but 'prefers not to,' (...) [and] writes nothing but [his] potentiality to not-write" (Agamben, 2007, p. 36). Keeping in mind Bartleby (the scribe who does not write) and Aristotle's image of tabula rasa (the tablet in which nothing is written), we turn back to Agamben's elaboration on Aristotle's example of potentiality and thought in De Anima: "Thanks to this potentiality to not-think, thought can turn back to itself (to its pure potentiality) and be, at its apex, the thought of thought. What it thinks here, however, is not an object, a being-in-act, but that layer of wax, that rasum tabulae that is nothing but its own passivity, its own pure potentiality (to not-think): "In the potentiality that thinks itself, action and passion coincide and the writing tablet writes by itself or, rather, writes its own passivity" (Agamben, 2007, p. 36).

As Aristotle describes agent intellect as the pure act of turning a thing back on itself, can an agent architect be thought of as one who does not design and build a final outcome but rather one who becomes that layer of wax, a position of intervention between the act and the being, that all other actions must pass through? Can the architect cease to be an agent of production, to instead become an agent of design in itself—a designer of design—not as an agent of autonomous architecture but a designer of processes and frameworks for engagement?

Here it is important to state that occupying the space of impotentiality does not mean *to not build*. Agamben states that "the root of freedom is to be found in the abyss of potentiality. To be free is not simply to have the power to do this or that thing, nor is it simply to have the power to refuse to do this or that thing. To be free is, in the sense we have seen, to be capable of one's own impotentiality" (Agamben & Heller-Roazen, 1999, p. 182-183).

This speculation on a reconfigured field of design intends to say—as Melville's Bartleby did—"I would prefer not to" become complicit in hegemonic, singular processes of development and modernization, but rather that an act of design can be an act of defiance; becoming capable of our impotentiality gives us the freedom to reconfigure engagement with social, political, economic and environmental dynamics. The balance of idealism/materialism and potentiality/impotentiality is a path for designers to demonstrate both withdrawal and engagement, a methodology for co-production that does not view "co-" as merging things together, but as a defense/preservation of "otherness".

We have visited the importance of the notion of potentiality for the same reason that Agamben stated, "I think that the concept of potentiality has never ceased to function in the life and history of humanity, most notably in that part of humanity that has grown and developed its potency to the point of imposing its power over the whole planet" (Agamben & Heller-Roazen, 1999, p. 177). Acknowledging the limits of design and planning is particularly relevant today, when design is re-emerging as a global phenomenon.

Although the intention of placemaking is to promote a collaborative process to reimagine and revitalize public spaces (Project for Public Spaces, 2015), one fundamental limitation is that it accepts 'making of place' and 'construction of space' as separate processes—"Making a place is not the same as constructing a building, designing a plaza, or developing a commercial zone" (Project for Public Spaces, 2015). In other words, it often views the professional process of design as a flawed one that must be improved by a separate grassroots efforts.

# 4. The Role of Design

Design has traditionally been conceived as top-down, and occasionally bottom-up. There is a need to expand the space between these two typical modes to explore an alternative conceptual approach. The *how* in a conventional top-down process involves pre-planning all aspects of a project with select few actors (e.g. architect, contractor, client), whereby the end users are seen as the "recipients" who may or may not be consulted during the design process (a gap that placemaking seeks to fill). A bottom-up process is conceptually different in that it begins with individuals and community groups at a grassroots level, which incrementally solidify themselves into a larger movement that seek to affect those planning processes at the top of the hierarchy. This interplay between top-down and bottomup processes creates a cyclical frame and a dialectical relationship between design professionals and the social. In this sense, there is always 'participation' between architects and society, but *when* it happens is a variable that changes the impact and responsiveness of a project to its respective people and place.

Both top-down and bottom-up approaches, which position the participation by the social before or after the act of design, create a displacement between the formal and informal acts of design and production (the conceived and lived). In a top-down approach much of the decision-making is delegated to political representatives and professional experts, whom Lefebvre (1970/2003) claims do not always properly act on the behalf of those they are elected to serve. In a hierarchical system, bottom-up approaches risk becoming fragmented urban experiences, failing to influence the processes and decisions made by their representative politicians and professional experts. Additionally, Lefebvre (1970/2003) believed that active citizenship could have a significant impact on the projects, strategies and policies that shape the city, but he described one primary reason for this lack of effectiveness to be the lack of politicization of the problems. Despite efforts to fix a hierarchical system, which facilitates topdown and bottom-up design processes, it remains one that benefits a small percentage of the population at the expense of the majority, which in turn creates inequality and poverty (Peet & Hartwick, 2009). Rather than doing what Gilbert Rist (2006) describes as fixing planning failures with more planning, there is a need to explore an alternative form of engagement between social and design processes.

To reconceptualise the space between top-down and bottom-up as 'co-production', it is necessary to explore a non-hierarchical methodology, an indirect approach to problem solving that embraces complexity, multiplicity of actors, processes, ideas and solutions. Deleuze and Guattari conceptualize and alternative to the hierarchical 'arborescent model' as that of the 'rhizome', "unlike trees or their roots, the rhizome connects any point to any other point, and its traits are not necessarily linked to traits of the same nature...a rhizome has no beginning or end; it is always in the middle, between things, interbeing, intermezzo. The tree imposes the verb 'to be,' but the fabric of the rhizome is the conjunction, 'and ... and ... and'" (Deleuze & Guattari, 2004, pp. 23-27). In this way, a rhizomatic process becomes a methodology to expand the process of design and production as an evolution over time. Hierarchical design processes create boundaries, whereas rhizomatic design processes create and expand collaborative networks. As David Harvey (2012) emphasizes, fundamental and radical re-shaping of the city requires a collective power.

To reconfigure the role of design in the production of space would seek to enable a collective power, a counterweight to currently unequal process of development, rather than accepting what McDonough calls a strategy of tragedy which only makes the bad seem less bad (McDonough & Braungart, 2010). Designers must resist becoming complicit in translating the needs of the community into professional representations of space that reinforce existing power structures. Creating spaces of potentiality and difference instead captures design's ability to redistribute power. Resisting hegemonic processes requires recognizing "other spaces of knowledge production...to enfranchise other spatial rationalities" (Lu, 2012, p. 241) and shifting the role of professionals "to design infrastructure into which citizens literally add their own programmes, labour, materials, and aesthetic. Here, high and low taste-cultures, static and dynamic processes, professionals and laymen all mix to produce a complex yet highly organized landscape" (Salomon, 2012, p. 441).

A lack of theorization around this type of dynamic design and planning practice results in examples such as placemaking, which merely seek to increase community participation without reconceptualizing the process by which space is produced. New and different forms of "participation" have been hot topics in design and planning professions recently, which we recognize as a positive change from more modernist perspectives of the all-knowing professional decreeing designs from above. However, these types of participation do not go nearly far enough. They are often co-opted by designers, planners, and developers to tick boxes and sell their products (Jones et al., 2005). As a result these processes of participation, and their products, often fail users and other actors. Co-production is more than talking to or consulting with stakeholders. Coproduction can be imagined as if the user or community member were an equal partner in the design process. This may seem counter intuitive to trained designers and planners, however, if imagined in terms of knowledge and expertise, the designers possess the professional knowledge of site analysis, the creative process, and structural design, but the community or user possess unequalled knowledge of the spaces and places they occupy. Granted, this knowledge is sometimes obscured by both its simplicity and complexity, which illustrates the need for professional design expertise to co-productively participate in the analysis of spatial usage, interaction, peculiarities, and meaning. By capitalizing on these equally important types of expertise both designers and users can benefit. Designers and planners should consider even more factors in their co-productive practice, beyond the user, participants in the process of space can be various elements

of environment, technology, and material, which influence not only the reality and physicality of space, but also how it will be interacted with by each participant in the spatial process and thus each iteration of the space's dynamic future.

Heynen (2013) discusses different ways in which the dialogue between spatial form and social processes are negotiated and presents ways in which they can be conceptually understood. He points out that the spatial disciplines understand (and misunderstand) this elusive relationship from discrepant perspectives, methodologies and objectives. In addition to finding commonalities and closer collaboration between the spatial disciplines, the creation of spaces of potentiality seeks to assimilate both methodologies of social processes and professional design processes.

#### 5. Co-Producing Spaces of Potentiality and Difference

The purpose of space is not to be fixed or finished, space is a constantly evolving thing and its production a constantly moving process, as influenced by its many inputs. Designers should consider this in the analysis of people and spaces as well as in designing with them, they should endeavor to co-produce space that responds to these inputs and participates in this dynamism instead of serving as both an ideological and physical obstacle. Instead, the role of the designer or planner is to facilitate the continuation of the feedback loop of spaces of potentiality and spaces of difference, which can be constantly evaluated and managed through architectural *autogestion*. This can make real the spaces of potentiality and difference.

Co-producing spaces of potentiality and difference is an effort to further the closure of the gap between the design and planning professions and their understanding of the production of space as a larger scale process. It is necessary to further develop the theorization and methodologies of co-productive practice. Not only do we contend that this would allow the "current" intended use of the space to flourish, but we also contend that as the space transforms into the many versions of itself in the future it will be malleable enough to serve the shifting purposes.

#### Acknowledgments

The authors acknowledge the support of the Manchester Architecture Research Centre, The University of Manchester, and The Bartlett Development Planning Unit, University College London. We thank our colleague Colleen Hiner, for her comments on an earlier draft of this manuscript.

#### **Conflict of Interests**

The authors declare no conflict of interests.



#### References

- Agamben, G. (2007). *The coming community.* Minneapolis, MN: University of Minnesota Press.
- Agamben, G. (2010). *Nudities.* Stanford, CA: Stanford University Press.
- Agamben, G., & Heller-Roazen, E. (1999). *Potentialities: Collected essays in Philosophy*. Stanford, CA: Stanford University Press.
- Awan, N., Schneider, T., & Till, J. (2011). *Spatial agency*. London: Routledge.
- Brenner, N., & Elden, S. (2009). State, space, world selected essays Henri Lefebvre. Minneapolis, MN: University of Minnesota Press.
- Brenner, N., Marcuse, P., & Mayer, M. (2012). Cities for people, not for profit: An introduction. In N. Brenner, P. Marcuse & M. Mayer (Eds.), *Cities for people, not for profit: Critical urban theory and the right to the city* (pp. 1-10). London: Routledge.
- Cooke, B., & Kothari, U. (2001). The case for participation as tyranny. In B. Cooke & U. Kothari (Eds.), *Participation: The new tyranny?* (pp.1-15). London: Zed Books.
- Deleuze, G., & Guattari, F. (2004). *A thousand plateaus: Capitalism and Schizophrenia*. London: Continuum
- Elden, S. (2004). *Understanding Henri Lefebvre*. London: Bloomsbury.
- Harvey, D. (2012). *Rebel cities: From the right to the city to the urban revolution*. London: Verso.
- Heynen, H. (2013). Space as receptor, instrument or stage: Notes on the interaction between spatial and social constellations. *International Planning Studies*, 18(3-4), 342-357.
- Jenkins, P., & Forsyth, L. (2010). *Architecture, participation and society.* London: Routledge.
- Jones, P. B., Petrescu, D., & Till, J. (2005). *Architecture* and participation. New York: Spon Press.
- Lefebvre, H. (1976). *De l'état, II: Theorie marxiste de l'état de Hegel a Mao.* Paris: Union Generale d'Editions.
- Lefebvre, H. (1991). *The production of space*. Oxford, UK: Blackwell. (Original work published 1974)
- Lefebvre, H. (2003). *The urban revolution*, Minneapolis, MN: University of Minnesota Press. (Original work published 1970)
- Lefebvre, H. (2009). Theoretical problems of autogestion In N. Brenner & S. Elden (Eds.), *State, space, world: Selected essays* (pp. 138-152). Minneapolis: University of Minnesota Press. (Original work published 1966)
- Lefebvre, H. (2009). Comments on a new state form. In N. Brenner & S. Elden (Eds.), *State, space, world: Selected essays* (pp. 124-137). Minneapolis, MN: University of Minnesota Press. (Original work published 1979)

- Lefebvre, H. (2009). Space and the state. In N. Brenner & S. Elden (Eds.), *State, space, world: Selected essays* (pp. 254-258). Minneapolis, MN: University of Minnesota Press. (Original work published 1978)
- Lu, D. (2012) Entangled modernities in architecture. In C. G. Crysler, S. Cairns & H. Heynen (Eds.), *The SAGE handbook of architectural theory* (pp. 231-246). London: SAGE.
- McDonough, W., & Braungart, M. (2010). *Cradle to cradle: Remaking the way we make things.* London: MacMillan.
- Merrifield, A. (1993). Place and space: A Lefebvrian reconciliation. *Transactions of the Institute of British Geographers*, *18*(4), 516-531.
- Merrifield, A. (2006). *Henri Lefebvre: A critical introduction*. London: Routledge.
- Milgrom, R. (2008). Lucien Kroll: Design, difference, everyday life. In K. Goonewardena, S. Kipfer, R. Milgrom & C. Schmid (Eds.), Space, difference, everyday life: Reading Henri Lefebvre (pp. 27-45). London: Routledge.
- Peet, R., & Hartwick, E (2009). *Theories of development: Contentions, arguments, alternatives* (2nd ed.). New York: The Guilford Press
- Project for Public Spaces (2015). What is placemaking? *Project For Public Spaces*. Retrieved from www.pps. org/reference/what\_is\_placemaking
- Rist, G. (2006). Before thinking about what next: Prerequisites for alternatives. *Development Dialogue*, 1(47), 65-96.
- Salomon, D. (2012). Plural profession, discrepant practices. In C. G. Crysler, S. Cairns & H. Heynen (Eds.), *The SAGE handbook of architectural theory* (pp. 430-442). London: SAGE.
- Schmid, C. (2008). Henri Lefebvre's theory of the production of space: Towards a three-dimensional dialectic. In K. Goonewardena, S. Kipfer, R. Milgrom & C. Schmid (Eds.), Space, difference, everyday life: Reading Henri Lefebvre (pp. 27-45). London: Routledge.
- Stanek, L. (2008). Space as concrete abstraction: Hegel, Marx, and modern urbanism in Henri Lefebvre. In K. Goonewardena, S. Kipfer, R. Milgrom & C. Schmid (Eds.), Space, difference, everyday life: Reading Henri Lefebvre (pp. 62-79). London: Routledge.
- Stanek, L. (2011). *Henri Lefebvre on space: Architecture, urban research, and the production of theory.* Minneapolis, MN: University of Minnesota Press.
- Till, J. (2009). Architecture depends. Cambridge, MA: MIT Press.
- Wolch, J., Pincetl, S., & Pulido, L. (2001). Urban nature and the nature of urbanism. In M. Dear & J. Dallas Dishman (Eds.), From Chicago to L.A.: Making sense of urban theory (pp. 367-402). London: Sage.

#### About the Authors



#### Garrett Wolf

Garrett Wolf is a Doctoral Researcher in the Manchester Architecture Research Centre at The University of Manchester. He is a designer and urban scholar whose research interests include the intersection of everyday life and design, co-production, urban sustainability, and post-Soviet urbanism. His doctoral research examines urban transformations in Uzbekistan. He holds a BLA in Landscape Architecture, and a BA and MA in Geography from Louisiana State University.



### Nathan Mahaffey

Nathan Mahaffey is a designer, researcher and development planner. Current interests explore alternative strategies for design as an emancipatory process. Professional experience includes 10 years in architecture, community-based design, planning and research in Latin America, the Middle East, Southeast Asia and the United States. He received a B.Arch from Louisiana State University and an MSc in Building & Urban Design in Development from The Bartlett Development Planning Unit.



Urban Planning (ISSN: 2183-7635) 2016, Volume 1, Issue 1, Pages 68-78 Doi: 10.17645/up.v1i1.537

#### Article

# Spatial Segregation, Redistribution and Welfare: A Theoretical Model

# Tommaso Gabrieli

Bartlett School of Planning, University College London, WC1H ONN, UK; E-Mail: t.gabrieli@ucl.ac.uk

Submitted: 18 December 2015 | Accepted: 1 March 2016 | Published: 24 March 2016

#### Abstract

This paper develops a theoretical model focusing on the effect that different neighborhood compositions can have on the formation of individual beliefs about economic opportunities. Specifically we highlight two effects that spatial segregation may have: (1) it can efficiently separate the individual effort choices of highly and low productive individuals, (2) it may imply that the median voter imposes a level of redistribution that is inefficient from the aggregate point of view. The trade-off implies that segregated and non-segregated cities may present very similar levels of aggregate welfare. We employ this framework to discuss how the structure of cities can play a role in the determination of US-type and Europe-type politico-economic equilibria and the implications for planning policies.

#### Keywords

median voter; redistribution; spatial segregation; welfare

#### Issue

This article is part of the issue "Urban Forms and Future Cities", edited by Luca D'Acci (Erasmus University Rotterdam, The Netherlands), Tigran Haas (KTH Royal Institute of Technology, Sweden) and Ronita Bardhan (Indian Institute of Technology Bombay, India).

© 2016 by the author; licensee Cogitatio (Lisbon, Portugal). This article is licensed under a Creative Commons Attribution 4.0 International License (CC BY).

#### 1. Introduction

A large body of research across disciplines describes the correlation between the extent of spatial segregation on the basis of many factors e.g. income or race—and the levels of income inequality and poverty. Typically spatial segregation is associated with very unequal economic outcomes, dramatic poverty levels, many social dimensions of deprivation and exclusion.<sup>1</sup> According to standard economic theory, this pattern is not surprising as segregation can be explained as the spatial manifestation of economic inequality, where poverty can lead to segregation through market forces. If the poor can only afford "poor" neighborhoods, then poor people end up living in one place and the rich in another. Moreover, preferences for assimilation can re-enforce this outcome known as sorting, see for example Cheshire, Monastiriotis and Sheppard (2003).

We expect economic inequality and poverty to cause spatial segregation, but spatial segregation may in turn increase the extent of inequality, exacerbate poverty and possibly create *spatial poverty traps* at the neighborhood level<sup>2</sup>. A recent literature in economics pointed to various possible causes for the existence of urban *spatial poverty traps* in developed economies: peer effects<sup>3</sup>, networks and information<sup>4</sup>, education and public goods<sup>5</sup>. Despite the empirical challenges in establishing a robust causal relationship from spatial segregation to

<sup>&</sup>lt;sup>1</sup> A large literature documents the spatial patterns of segregation in the Western world, where deprived neighborhoods in most American and European cities are the typical examples. See for example OECD (1998), Musterd and Ostendorf (1998), and Kazepov (2004).

<sup>&</sup>lt;sup>2</sup> A spatial poverty trap is defined as a situation where "geographic capital" (the physical, natural, social, political and human capital of an area) is low and poverty is high, partly as a result of geographic disadvantage. In other words, in a situation of spatial poverty trap, people leaving in a poor area do not have physical, social or human resources to escape poverty and improve their socio-economic condition. See Bird, Higgins and Harris (2010) for a review.

<sup>&</sup>lt;sup>3</sup> See for example Durlauf (1996).

<sup>&</sup>lt;sup>4</sup> See for example Zenou (2013).

<sup>&</sup>lt;sup>5</sup> See for example the review of Fernandez (2001).

poverty traps<sup>6</sup>, there are various channels by which urban segregation can negatively impact on social welfare<sup>7</sup> and investigating the socio-economic effects of segregation remains an important question for policy.

Our paper contributes to this research question and to different strands of literature by focusing on the effect that different urban structures and neighborhood social compositions can have on the formation of individual beliefs about economic opportunities. More specifically, in our model individuals do not have perfect information about their economic opportunities (i.e. the return on effort) but can learn by observing aggregate outcomes in their local community. In this situation living in a poor community will have a negative impact on potentially productive individuals (people with a high return on effort), because they will generally believe economic opportunities to be limited and therefore exert low effort, thereby creating a self-fulfilling poverty trap. The opposite outcome could happen to lowly productive people living in a successful community, since they will believe the return on effort to be high and will therefore exert high effort, thereby helping their optimist belief to be self-fulfilled. This aspect of negative or positive neighborhood externality on effort choices is similar to models of peer and network effects.8

Our first contribution is to employ a micro-economic analysis to model the implications of different urban forms and of the extent of spatial segregation in a setup with neighborhood social externalities.<sup>9</sup>

Secondly, we also model the effect that individual beliefs have on preferences for redistribution and we contribute to a novel and growing literature which—

extending a long tradition in sociology and political science since De Tocqueville (1835)—focuses on the link between persistent differences in popular beliefs about the true extent of individual economic opportunities and social mobility and persistent differences in political outcomes.<sup>10</sup> We extend this literature by analyzing the role played by urban structures in the formation of beliefs and we highlight two effects that spatial segregation may have: (1) it can efficiently separate the individual effort choices of highly and low productive individuals, (2) it may imply that the voted level of redistribution is too high or too low with respect to social welfare.

Thirdly, by developing a microeconomic model that jointly analyzes spatial segregation and politicoeconomic outcomes, we contribute to a recent and growing interdisciplinary literature that is introducing new mathematical formalizations in the study of urban forms and policy issues for urban planning.<sup>11</sup> The rest of the paper is organized through an exposition of the theoretical model divided in three subsections and a final section with discussion and conclusions. All the technical proofs and the figures can be found in the final appendix.<sup>12</sup>

## 2. Model

## 2.1. Residents and Production

We model one city with two neighborhoods (or communities)  $j = \{1, 2\}$ . The entire city is inhabited by a unit measure of residents *i* who work, get paid by the amount that they produce, pay taxes, receive public transfers and consume the entire net income. The individual production function is:  $y^i = k^i + \theta^i e^i$ , where  $k^i$  is a given stock of resources that the agent cannot influence (i.e. parents' wealth or "luck"),  $\theta^i$  is the individual return on effort,  $e^i$  is the individual level of exerted effort. Following the standard formalization in public economics started by Romer (1975), we assume a linear redistribu-

<sup>&</sup>lt;sup>6</sup> Typically endogenous sorting and the unobserved individual variables create a natural econometric problem of endogeneity, where standard regression techniques of neighborhood economics outcomes against neighborhood social features would give biased results. Solutions have been found in large scale natural experiments or in advanced econometric techniques based on large data-sets. See Ross (2011) for an extended review on this topic.

<sup>&</sup>lt;sup>7</sup> The papers reviewed by Fernandez (2001) model various channels through which sorting is inefficient. For example, Benabou (1993) discusses the role of complementary skills, Benabou (1996) and Fernandez and Rogerson (1996) analyze the interaction between local school financing and the production of human capital.

<sup>&</sup>lt;sup>9</sup> This methodology can be considered as complementary to more traditional methodologies that have been used in the broad field of urban studies to address related questions, see for example Arbaci (2007), and Arbaci and Rae (2013) among others.

<sup>&</sup>lt;sup>8</sup>See for example Durlauf (1996), Mookherjee, Ray and Napel (2010), and Zenou (2013).

<sup>&</sup>lt;sup>9</sup> With this respect, our methodology can be considered as complementary to more traditional methodologies that have been used in the broad field of urban studies to address related questions, see for example Arbaci (2007), and Arbaci and Rae (2013) among others.

<sup>&</sup>lt;sup>10</sup> Typically this literature has tried to explain the persistent difference between European-type welfare states and US-type laissez-faire societies through the role of cultural beliefs. See the theoretical models of Piketty (1995), Alesina and Angeletos (2005), Benabou and Tirole (2006) and Gabrieli (2010) on how multiple politico-economic equilibria (US-type vs Europe-type) with different beliefs are possible. See the empirical works of Fong (2001), Corneo and Gruner (2002), Alesina and La Ferrara (2005) on the evidence that such beliefs are strong determinants of the demand for redistribution. See the surveys of Alesina, Glaeser and Sacerdote (2001) and Keely (2002) for a documentation of the cross-country differences in beliefs on social mobility and individual opportunities.

<sup>&</sup>lt;sup>11</sup>See for example the psycho-economical benefits-based models of D'Acci (2013) and D'Acci (2015) or the agent-based framework of Prunetti, Muzy, Innocenti and Pieri (2014).

 $<sup>^{12}</sup>$  Those technical results draw from the work of Gabrieli (2010).

COGITATIO

tion scheme where post-tax income equals  $w^i = (1 - \tau)y^i + y^i$  and over-lined variables denote averages.<sup>13</sup> For the sake of simplicity, we initially assume an individual utility function which is linear in income.<sup>14</sup> As standard in the literature, we also assume a quadratic cost of effort to ensure that the utility is strictly concave in effort and hence there is a unique individual optimal effort choice. The individual utility function is therefore:

(1) 
$$u^i = w^i - \frac{a(e^i)^2}{2},$$

where *a* is the cost of effort.

We model that a fraction  $\pi$  of the population has low "opportunities"  $\theta_L$  and the remaining fraction  $1 - \pi$  has high "opportunities"  $\theta_H$ , where  $\theta_H > \theta_L$ . Individuals do not know their "true" opportunities, but may learn something in their neighborhood. We assume a simple learning mechanism: agents observe the average return on effort in the neighborhood, respectively labeled as  $\theta_1$  and  $\theta_2$ , and expect this to be their return on effort.<sup>15</sup>

We then model segregation through a parameter  $\lambda$  which is the fraction of  $\theta_L$  agents living in community 1 and the fraction of  $\theta_H$  agents living in community 2, which implies that the fraction of  $\theta_L$  agents leaving in community 1 is  $p(\theta_L, 1) = \pi \lambda$  and symmetrically  $p(\theta_L, 2) = \pi(1 - \lambda)$ ,  $p(\theta_H, 1) = (1 - \pi)(1 - \lambda)$ ,  $p(\theta_H, 2) = (1 - \pi) \lambda$ . The expected (or average) opportunity in community 1 is therefore given by and the one in community 2 by:

$$\theta_1(\lambda) = [\pi \lambda \theta_L + (1 - \pi)(1 - \lambda)\theta_H] / [\pi \lambda + (1 - \pi)(1 - \lambda)],$$

and the one in community 2 by:

$$\theta_2(\lambda) = [\pi(1-\lambda)\theta_L + (1-\pi)\lambda\theta_H] / [\pi(1-\lambda) + (1-\pi)\lambda].$$

It is immediate to notice that  $\theta_1$  and  $\theta_2$  are symmetric with respect to  $\lambda = 0.5$ . By computation, we obtain an

intuitive proposition showing that an increase in segregation increases the extent of income inequality between the two neighborhoods:

Proposition 1:  $\theta_1$  decreases in  $\lambda$  and  $\theta_2$  increases in  $\lambda$ .

Because of the symmetry of  $\theta_1$  and  $\theta_2$  with respect to  $\lambda$  =0.5, we will only consider the case of  $\lambda \in [0.5, 1]$  in the rest of the analysis, with the intuitive feature that in this case an increase in  $\lambda$  is equivalent to an increase in the degree of segregation. Therefore, in our analysis, as segregation increases,  $\theta_1$  decreases and community 1 becomes progressively less productive, while exactly the opposite happens in community 2.

By the first order condition in (1) with respect to  $e^i$ , we find that the optimal effort exerted by an individual who lives in community *j* is:

(2) 
$$e^{j} = \frac{(1-\tau)\theta_{j}}{a}.$$

Therefore, individual effort increases in the expected return on effort  $\theta_i$  and decreases in the tax rate  $\tau$ . We then define the aggregate output produced in the city, net of the distortive effective of tax, as  $\Gamma(\lambda)$ , where this depends on the effort exerted in each community and on the true productivity:

 $\Gamma(\lambda) = \pi \theta_{\ell} (\lambda \theta_1(\lambda) + (1-\lambda)\theta_2(\lambda)) + (1-\pi)\theta_{H} ((1-\lambda)\theta_1(\lambda) + \lambda \theta_2(\lambda)).$ 

We then obtain the following proposition showing the effect of segregation on aggregate output:

Proposition 2:  $\Gamma$  is increasing and convex in the degree of segregation  $\lambda$ .

This result can be interpreted as the standard beneficial effect of information in reducing *adverse selection*: segregation efficiently separates the effort choices of individuals with different productivity and prevents that highly productive individuals exert lower than optimal effort.

## 2.2. Redistribution

Plugging the individual optimal effort (2) and the expression for net income  $w^i$  into the utility function (1) we obtain an indirect utility as a function of  $\tau$ :

(3) 
$$u^{i}(\tau) = (1-\tau)k^{i} + (1-\tau)^{2}\theta_{j}^{2} / a + \tau \overline{k} + \tau (1-\tau)\Gamma / a - (1-\tau)^{2}\theta_{j}^{2} / 2a.$$

<sup>&</sup>lt;sup>13</sup> This specification simply implies that the income is transferred with a proportional tax rate from those richer than the average income to those poorer than the average.

<sup>&</sup>lt;sup>14</sup> Standard microeconomic analysis shows that in the case of linear utility a zero tax rate would maximize aggregate welfare and that the optimal tax rate would be positive and larger the more concave is the utility function. We will discuss the implications of a concave utility function later in the paper.

<sup>&</sup>lt;sup>15</sup> This implies that all people living in the same neighborhood have the same expectation over the return on effort. We model only two neighborhoods for the sake of simplicity. The results of our analysis would not change if there were many neighborhoods, or equally if people were learning the average return on effort in smaller communities, e.g. families or other groups.

COGITATIO

Assuming that  $2\theta_L^2 > \theta_H^2$ , we can show that expression (3) is strictly concave in  $\tau$  and that the individual ideal tax rate of an individual *i*, living in community *j*, can be obtained by the first order condition:

(4) 
$$\tau(k^{i},\theta_{j}) = 1 - \frac{1 - \frac{a(\overline{k} - k^{i})}{\Gamma}}{\frac{(\theta_{j})^{2}}{\Gamma}}.$$

Assumption 1:  $2\theta^2_L > \theta^2_H$ .

Proposition 3: Under assumption (1), each individual i has a unique ideal rate of redistribution given by expression (4).

We notice that expression (4) is the result of two components.  $\frac{a(\overline{k}-k^i)}{\Gamma}$  is the standard motive for redistribution—firstly discussed by Meltzer and Richard (1981)—where a lower relative endowment with respect to the average naturally increases the desired tax rate and whether progressive or regressive, such distributive goals must be traded off against distortions to the effort-elastic component of the tax base. Instead,  $(\theta_j)^2 / \Gamma$  is the motive from redistribution that derives from believing that individual productivity is be-

low the average.<sup>16</sup>

Following the framework of Meltzer and Richard (1981), as standard in the related literature, we model

0.25

0.20

0.15

0.10

0.05

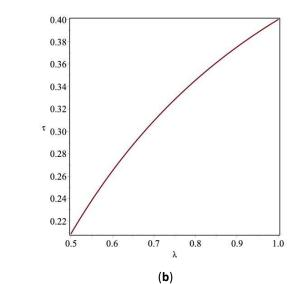
τ

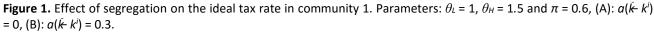
that the voted (or equilibrium) tax rate  $\tau$  coincides with the median tax  $\tau^{M}$ , where in our case this is jointly identified by the distribution of *k* and the values of *j* and  $\Gamma$  which, in turn, both depend on  $\lambda$ .

In order to understand the effect of segregation on the voted tax rate we proceed with a simple numerical analysis. We can think first about a case in which the endowment k is homogenous across individuals and therefore a(k - k') = 0. Given  $\theta_L = 1$ ,  $\theta_H = 1.5$  and  $\pi = 0.6$ , Figure 1a shows that moving from no segregation ( $\lambda$  = 0.5) to maximum segregation ( $\lambda = 1$ ) would increase the ideal tax rate  $\tau$  ( $\cdot$ , 1) of someone leaving in the poorer community, i.e. some with expected productivity  $\theta_1$ , from 0 to 25%. If we then set  $a(\vec{k} + k') = 0.3$ , Figure 1b shows that moving from no segregation ( $\lambda$  = 0.5) to maximum segregation ( $\lambda = 1$ ) would increase that ideal tax rate from 15% to 40%. Repeating the numerical analysis for different parameters values, while assuring that  $\tau \in (0, 1)$ , does not change the fact that  $\tau (\cdot, 1)$  increases in the extent of segregation  $\lambda$ . Hence, by numerical analysis we obtain the following result:

Proposition 4: The ideal tax rate of someone living in the poor community increases as the degree of segregation increases. Symmetrically, the ideal tax rate of someone living in the rich community decreases as the degree of segregation increases.

In the case of homogenous endowments across individuals,  $k k^i$  and therefore there are only two groups of voters: those in community 1 with expected productivity  $\theta_1$  and those in community 2 with expected productivity  $\theta_2$ . In this case, it is therefore very easy to analyze the effect of segregation on the voted tax rate.





09

10

06

07

λ

(a)

0.8

<sup>&</sup>lt;sup>16</sup> This component relates to the role of beliefs in "upper mobility" firstly highlighted by Benabou and Ok (2001).

Proposition 5: In the case of homogenous endowments across individuals, if  $\pi > 0.5$  the voted tax rate increases as the degree of segregation increases, if  $\pi < 0.5$  the voted tax rate decreases as the degree of segregation decreases.

The previous proposition simply shows that with only two groups of voters the median voter belongs to the larger of the two groups and, therefore, as segregation makes each group respectively more and less pessimistic about productivity, the ideal tax rate of the median voter changes.

In the case of heterogeneous endowments across individuals, from expression (4) we notice that the median ideal tax rate is determined by the joint distribution of  $\theta_i$  and  $k^i$ . In this case, changing the level of segregation does not generally have a monotonic effect on the voted tax rate, because the distribution of ideal tax rates changes with the level of segregation and the ideal tax rate may change discontinuously.<sup>17</sup> In principle economic opportunities and endowments are likely to be jointly determined and correlated through intergenerational transfers.<sup>18</sup> As mentioned in the introduction, a vast literature in urban economics shows that through the working of land and housing markets and because of homophily we generally expect a positive correlation between individual wealth and likelihood of living in more expensive neighborhoods. Therefore in our model we expect people living in the richer neighborhood to have larger endowments. Provided that those endowments are not too heterogeneous across the neighborhoods, the effect of segregation on the voted tax rate would still be the one described by Proposition 5.

Summarizing the analysis of redistribution, our modeling of segregation captures the situation of many cities where large inequality of opportunities is correlated with wealth and income inequality across different neighborhoods of the city. The effect of segregation that we have analyzed is to separate the voters into two groups with different opinions about the return on effort, i.e. the scope for social mobility. Depending on the underlying distribution of economic opportunities (the value of  $\pi$ ) Proposition 5 shows that one group of voters will be the majority and impose its ideal tax rate.

From the previous analysis there are two possible dynamics describing the effects of an increase of the degree of segregation in a city. The first one is one in which the disadvantage group, the one with  $\theta_{L}$ , is in the majority and more segregation could increase the prevailing tax rate by making this majority group more pessimistic about economic opportunities. This could be interpreted as the dynamic in cities with a small rich

area and where the middle and lower class live alongside in larger and more diverse areas; in this case greater segregation would increase the poor population in the poorer area and increase their desire for redistribution.

The second dynamic is one in which the disadvantage group is in the minority and more segregation decreases the prevailing tax rate by making the majority richer group more optimistic about economic opportunities. This could be interpreted as the dynamic in cities with small deprived areas and where more segregation makes the middle and upper class less empathic with those poor areas.

Although in our model we do not explicitly model land or housing markets, referring to standard theory we would expect wealthier individuals to be located in the richer area. Including intergenerational transfers would therefore imply a correlation between productivity and endowments and would further separate the two groups. This can be interpreted as the effect of private housing markets where the best neighborhoods can only be afforded by the wealthiest. In this case we could even have a situation where the poorest are so excluded that some of them do not vote.<sup>19</sup> If this is the case more segregation could decrease the level of redistribution because some of the voters among the disadvantage group may not vote and those in the wealthier neighborhood may become the majority group.

## 2.3. Welfare

Given the effects of segregation on the voted tax rate, it is now a natural question to analyze the effect of segregation on the aggregate welfare of the city. For the sake of simplicity, we begin the analysis by using a standard aggregate welfare function equal to the average utility, i.e. the expected value of (3) in the economy, conditional on the degree of segregation  $\lambda$ . Noticing that the expected value of  $(\theta_i)^2$  for the economy is given by expression (3) we find that the expected value of the individual utility, i.e. the expression for aggregate welfare, given the degree of segregation:

(5) 
$$E(u^i) = \overline{k} + \tau (1 - \tau(\lambda)^2) \Gamma(\lambda) / 2a.$$

As it is always with linear utility, a zero tax rate maximizes aggregate welfare because in the expression redistribution does not have benefits, being a pure transfer of resources between citizens that all weight equally for aggregate welfare, but at the same time redistribution has a social cost because it decreases optimal effort. We will also discuss the case of concave welfare function, where the welfare-maximizing tax rate is pos-

<sup>&</sup>lt;sup>17</sup> See chapter II of Gabrieli (2009) for a detailed analysis of this case.

<sup>&</sup>lt;sup>18</sup> A full characterization of that dynamic process is beyond the scope of this paper and a related analysis can be found in Gabrieli (2012).

<sup>&</sup>lt;sup>19</sup> See Benabou (2000) for a related analysis of the effects of extreme inequality on the voting behavior of the poor.

itive or more simply a *Rawlsian* welfare function where a positive tax rate maximizes the utility of the most disadvantage group.

We notice that in expression (5) the value of  $\lambda$  affects both the prevailing tax rate  $\tau$  and the aggregate product of effort  $\Gamma$ . Proposition 2 has illustrated that  $\Gamma$  monotonically increases with the degree of segregation and Proposition 5 has shown that the effect of segregation is monotonic on the voted tax rate  $\tau$ . For this reason, the effect of segregation on aggregate welfare (5) is not a priori clear and there can be a trade-off effect of segregation in the case in which increasing segregation increases (or decreases) the voted tax rate above (or below) the welfare maximizing level, while it surely increases the component  $\Gamma$ . A full mathematical characterization of the effect of  $\lambda$  on expression (5) is beyond the scope of this paper, but can be found in the results of Gabrieli (2010). The results show that in the case in which the tax rate increases with segregation, the overall effect of segregation on the expression of ex-ante utility (5) is to either monotonically decrease welfare or monotonically decrease it up to a point and then monotonically increase it.

This result implies that either no segregation ( $\lambda = 1/2$ ) or full segregation ( $\lambda = 1$ ) can maximize aggregate welfare (5). We present some numerical examples for this general property.

Figure 2a shows a case with homogenous endowments and Figure 2b shows a case with heterogenous endowments and discontinuous change of the median voter. Figure 3 shows a case with concave utility function where the welfare maximizing tax rate would be positive. In the figures we notice that the parameters have been chosen in such a way that no segregation ( $\lambda$ = 1/2) or full segregation ( $\lambda$  = 1) are equally optimal for aggregate welfare.<sup>20</sup> Numerical exercises show clearly

 $^{20}$  While the set of parameters such that both  $\lambda$  =1/2 and  $\lambda$  =1

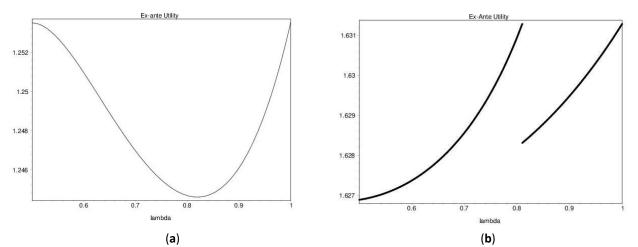
that by increasing the underlying heterogeneity among the groups, i.e. increasing  $\tau$  or increasing the difference  $\theta_H - \theta_L$ , implies that segregation is relatively more beneficial, i.e. the value of (5) for  $\lambda = 1$  increases relatively to the value of (5) for  $\lambda = 1/2$ .

The intuition behind this result is that increasing the degree of segregation has a trade-off effect on welfare: on one hand it improves the allocation of individual effort (increasing  $\Gamma$ ) but on the other hand it may raise redistribution beyond the efficiency level, therefore (5) does not increase monotonically in  $\lambda$ . Secondly, the convexity of  $\Gamma$  (Proposition 2) implies that (5) is either monotonically decreasing or quasi-convex, hence the two corner welfare-maxima. The possibility of both no segregation and full segregation being welfare-maxima can be interpreted as indicating that cities with small differences in the parameters  $\pi$ ,  $\theta_L$ ,  $\theta_H$  may find very different levels of segregation to be optimal.

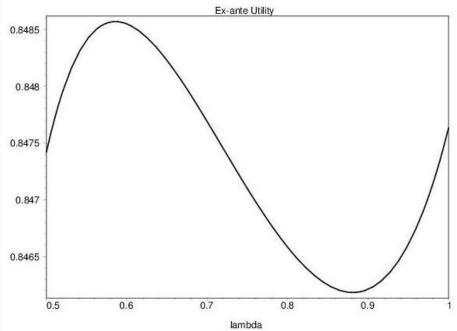
## 3. Conclusion

In this paper we developed a microeconomic model of the effects that different urban forms and sizes of neighborhoods (or smaller community groups) can have on the joint dynamics of individual effort choices and prevailing rates of redistribution by explicitly modeling the role that urban forms have for the determination of societal beliefs regarding economic opportunities. With the model we were able to quantify the implications of different degrees of segregation on politico-economic variables: aggregate output, prevailing rate of redistribution and aggregate welfare.

are global maxima of (5) has zero measure, it follows that there are sets with positive measure such that both  $\lambda = 1/2$  and  $\lambda = 1$  are local maxima. Also in the case of concave utility we can equally have examples where no segregation is welfare maximizing.



**Figure 2.** Effect of segregation on aggregate welfare (multiple optima). (a) Parameters:  $\theta_L = 1$ ,  $\theta_H = 1.5$ ,  $\pi = 0.76$ , a=0.5,  $-k^i$ ) = 0. (b) Parameters:  $\theta_L = 1$ ,  $\theta_H = 1.5$ ,  $\pi = 0.8$ , ( $\bar{k}=0.4$ ,  $a(\bar{k}=k^i) = 0.4$ .



**Figure 3.** Case of concave utility function. Parameters:  $\theta_L = 1$ ,  $\theta_H = 1.5$ ,  $\pi = 0.8$ , a=0.4, a(k-k') = 0.4

According to the model, an increase in the degree of segregation implies that beliefs about economic opportunities become more heterogeneous across different neighborhoods, with people in poor neighborhoods having pessimistic beliefs about the return on effort and the scope for social mobility, while people in richer neighborhoods hold opposite beliefs. This separating effect is beneficial to aggregate output simply because, on average, individuals become better informed about their return on effort and therefore effort is more efficiently allocated between people with high and low opportunities.<sup>21</sup>

Although efficient from the perspective of aggregate output maximization, segregation increases income inequality across neighborhoods and this implies other effects. Allowing for intergenerational transfers would imply that individual endowments and return on effort are to some extent correlated<sup>22</sup> and this would further increase the extent of both income and wealth inequality across neighborhoods. Moreover, private housing markets where high bids from wealthy individuals can outbid poorer individuals would, in turn, imply that a modest initial degree of segregation can progressively increase over time through the implied wealth and income inequality that segregation fosters.

The model then shows that income inequality naturally increases the desired tax rate of poor people through the well-known Meltzer and Richard (1981) motive for redistribution and therefore the unequal effects of segregation could in principle be corrected by higher voted redistribution. Nevertheless, in the model beliefs about economic opportunities which are formed in the neighborhood are also shown to affect the desired tax rate. The interaction of those two motives for redistribution is studied through numerical examples and segregation is shown to generally increase the desired tax rate of those living in poorer neighborhoods and decrease the desired tax rate of those living in richer neighborhoods.<sup>23</sup>

Although the effect of segregation on the individual ideal tax rate is quite clear to quantify, the determination of the prevailing tax rate imposed by the median voter is less clear because of discontinuous changes in the distribution of ideal tax rates. Two different dynamics are shown to be possible. In one possible dynamic, the majority of the population lives in the poorer neighborhood and more segregation increases the prevailing tax rate by making this majority group more pessimistic about economic opportunities, thus partially correcting the extent of income inequality. In a second possible dynamic, the majority of the population lives in the wealthier neighborhood and more segregation decreases the prevailing tax rate by making the majority group more optimistic about economic opportunities, thus contributing to even more unequal economic outcomes. The prevailing dynamic therefore depends on the urban form. The first one would be the case in cities with a small exclusive rich areas and where the middle and lower class live alongside in a

<sup>&</sup>lt;sup>21</sup> This beneficial effect would generally be more limited in models with complementary skills, see for example Benabou (1993).

<sup>&</sup>lt;sup>22</sup> For example through investments in the human capital of children.

<sup>&</sup>lt;sup>23</sup> This is in line with the empirical findings of Bailey, Gannon, Kearns, Livingston and Leyland (2013).

larger and more diverse areas; the second one would be the case in cities with small very deprived areas and where the middle and upper class live alongside in a larger areas.

Finally, by taking into account the joint effect of segregation on aggregate output and redistribution we analyze aggregate welfare. With this respect, a critical variable is represented by the definition of welfare function, where it is a standard result of microeconomics that the more concave the welfare function is then the larger the welfare-maximizing tax rate is, just like it would be the case with a Rawlsian welfare function that aims to maximizes the utility of the most disadvantage group. Despite the specific welfare function, we find that increasing the degree of segregation generally has a trade-off effect on welfare since, on the one hand, it improves the allocation of individual effort but, on the other hand, it may increase (or decrease) redistribution away from the efficient level. This trade-off effect implies that both no segregation and full segregation can be welfare-optimal for the same city and that small differences in the heterogeneity of the initial distribution of opportunities may justify very different levels of segregation.

This final result may be used to interpret the documented lower redistribution rate in the US relative to European countries, where societies with similar initial "parameters" may find different levels of segregation to be optimal. In particular, the lower taxation in the US may be explained by a median voter that lives in a wealthier community and may overestimate her own abilities. Although stuck in different planning and political outcomes, the two societies may have similar levels of welfare.<sup>24</sup>

Our results have interesting implications for the analysis of planning policies. We show that the effect that different urban forms and neighborhoods social mixes have on voted redistribution has large quantitative effects on social welfare and therefore this effect should be accounted for in policy analysis. We also show that because the effect of segregation on voted redistribution is not monotonic, also the effect of segregation on welfare is generally not monotonic. Nevertheless we show that as long as the ideal rate of redistribution is positive, given land and housing market forces that naturally push towards full segregation, planning policies that preserve socially mixed neighborhoods can maximize welfare.

#### Acknowledgments

The initial idea of this model was born while the author was completing his PhD at The University of Warwick researching on the topic of redistribution under incomplete information; the author is grateful to Herakles Polemarchakis for early discussions. The author also wishes to thank Gabriel Ahlfeldt, Olmo Silva, Danny Ben-Shahar, Anupam Nanda, Nikolaos Georgantzis, three anonymous referees as well as seminar participants at University of Reading, AREUEA International Conference 2014 and ERSA Congress 2015 for precious comments and discussions at different stages of the project.

## **Conflict of Interests**

The author declares no conflict of interests.

#### References

- Alesina, A., & Angeletos, G.-M. (2005). Fairness and redistribution: US versus Europe. *American Economic Review*, 95, 960-980.
- Alesina, A., Glaeser, E., & Sacerdote, B. (2001). Why doesn't the US have a European-type welfare state? *Brookings Papers on Economic Activity*, 2, 187-277.
- Alesina, A., & La Ferrara, E. (2005). Preferences for redistribution in the land of opportunities. *Journal of Public Economics*, 89(5/6), 897-931.
- Arbaci, S. (2007). Ethnic segregation, housing systems and welfare regimes in Europe. *European Journal of Housing Policy*, 7(4), 401-433.
- Arbaci, S., & Rae, I. (2013). Mixed-tenure neighbourhoods in London: Policy myth or effective device to alleviate deprivation? *International Journal of Urban and Regional Research*, *37*(2), 451-479.
- Bailey, N., Gannon, M., Kearns, A., Livingston, M., & Leyland, A. H. (2013). Living apart, losing sympathy?
  How neighbourhood context affects attitudes to redistribution and to welfare recipients," *Environment and Planning A*, 45(9), 2154-2175.
- Benabou, R. (1993). Workings of a city: Location, education, and production. *The Quarterly Journal of Economics*, 108(3), 619-652.
- Benabou, R. (1996). Equity and efficiency in human capital investment: The local connection. *Review of Economic Studies*, 63(2), 237-264.
- Benabou, R. (2000). Unequal societies: Income distribution and the social contract. *American Economic Review*, *90*(1), 96-129.

<sup>&</sup>lt;sup>24</sup> Despite the fact that modeling a unique redistribution rate is a natural way to study different attitudes towards redistribution across countries, more specific city-level taxation mechanisms could also be studied. For example one may consider an alternative system imposing different levels of taxes for residents in different neighborhoods. One could also contrast this system to a more market-based redistribution mechanism based on subsidized land or house prices. In the present model even with different types of redistribution mechanism we would still have the trade-off effect of segregation on welfare, because segregation would still improve effort allocations but possibly raise redistribution mechanisms would generally give different quantitative results. We thank an anonymous referee for this interesting suggestion for future research.

- Benabou, R., & Ok, E. A. (2001). Social mobility and the demand for redistribution: The POUM hypothesis. *The Quarterly Journal of Economics*, 116(2), 447-487.
- Benabou, R., & Tirole, J. (2006). Belief in a just world and redistributive politics. *Quarterly Journal of Economics*, *121*, 699-746.
- Bird, K., Higgins, K., & Harris, D. (2010). *Spatial poverty traps* (Odi working paper 321). London: ODI. Retrieved from www.odi.org/resources/docs/5514.pdf
- Cheshire, P., Monastiriotis, V., & Sheppard, S. (2003). Income inequality and residential segregation: Labour market sorting and the demand for positional goods.
  In R. Martin & P. S. Morrison (Eds.), *Geographies of labour market inequality*. London: Routledge.
- Corneo, G., & Gruner, H. P. (2002). Individual preferences for political redistribution. *Journal of Public Economics*, *83*(1), 83-107.
- D'Acci, L. (2013). Simulating future societies in Isobenefit cities: Social isobenefit scenarios. *Futures*, *54*, 3-18.
- D'Acci, L. (2015). Mathematize urbes by humanizing them. Cities as isobenefit landscapes: Psychoeconomical distances and personal isobenefit lines. *Landscape and Urban Planning*, *139*, 63-81.
- De Tocqueville, A. (1835). *De la democratie en Amerique*. Paris.
- Durlauf, S. N. (1996). A theory of persistent income inequality. *Journal of Economic Growth*, 1(1), 75-93.
- Fernandez, R. (2001). *Sorting, education and inequality* (NBER Working Papers 8101). Cambridge, MA: National Bureau of Economic Research, Inc.
- Fernandez, R., & Rogerson, R. (1996). Income distribution, communities, and the quality of public education. *The Quarterly Journal of Economics*, 111(1), 135-164.
- Fong, C. (2001). Social preferences, self-interest, and the demand for redistribution. *Journal of Public Economics*, *82*(2), 225-246.
- Gabrieli, T. (2009). *Redistributive politics under optimally incomplete information* (Ph.D. thesis). University of Warwick, UK.
- Gabrieli, T. (2010). Diverse societal beliefs and redistributive policies, but equal welfare: The trade-off effect of

*information* (Discussion Paper N. 10/04). London: City University of London, Department of Economics. Retrieved from http://www.city.ac.uk/\_\_data/ assets/pdf\_file/0007/73807/1004.pdf

- Gabrieli, T. (2012). Inequality, intergenerational mobility and redistributive policies under endogenous information. *The Journal of Economic Asymmetries*, *9*(1), 23-49.
- Kazepov, Y. (2004). *Cities of Europe: Changing contexts, local arrangements, and the challenge to urban cohesion*. Malden, MA: Blackwell.
- Keely, L. C. (2002). *Mobility and fertility*. University of Wisconsin-Madison. Unpublished manuscript.
- Meltzer, A. H., & Richard, S. F. (1981). A rational theory of the size of government. *Journal of Political Economy*, *89*, 914-927.
- Mookherjee, D., Ray, D., & Napel, S. (2010). Aspirations, segregation, and occupational choice. *Journal of the European Economic Association*, 8(1), 139-168.
- Musterd, S., & Ostendorf, W. J. M. (1998). Urban segregation and the welfare state: Inequality and exclusion in western cities. London and New York: Routledge.
- OECD. (1998). Integrating distressed urban areas. Paris: OECD Publishing.
- Piketty, T. (1995). Social mobility and redistributive politics. *Quarterly Journal of Economics*, 110, 551-584.
- Prunetti, D., Muzy, A, Innocenti, E., & Pieri, X. (2014). Utility-based multi-agent system with spatial interactions: The case of virtual estate development. *Computational Economics*, 43(3), 271-299.
- Romer, T. (1975). Individual welfare, majority voting, and the properties of a linear income tax. *Journal of Public Economics*, 4(2), 163-185.
- Ross, S. L. (2011). Social interactions within cities: Neighborhood environments and peer relationships. In N. Brooks, K. Donaghy, & G.-J. Knaap (Eds.), *The Oxford handbook of urban economics and planning*. Oxford: Oxford University Press.
- Zenou, Y. (2013). Spatial versus social mismatch. *Journal* of Urban Economics, 74(C), 113-132.

## About the Author



## Dr. Tommaso Gabrieli

Tommaso Gabrieli is a lecturer in Real Estate at the Bartlett School of Planning, UCL. An economist by training and inspired by the Ambrosian tradition of social welfare, Tommaso has a strong interest in the socio-economic dynamics of cities, especially the extent of social mobility, the existence of poverty traps and the relative policy implications. His current research focuses on the links between spatial segregation and poverty traps, the application of game theory and real options to real estate valuation and policy, as well as work on behavioural economic theory and asset pricing.

## Appendix. Proofs.

## **Proof of Proposition 1**

The monotonic behavior is immediately proved from the computation of the first derivative with respect to  $\lambda$  :

$$\frac{\partial \theta_1(\cdot)}{\partial \lambda} = -\frac{\pi (1-\pi)(\theta_H - \theta_L)}{(2\pi\lambda + 1 - \lambda - \pi)^2} < 0,$$
$$\frac{\partial \theta_2(\cdot)}{\partial \lambda} = \frac{\pi (1-\pi)(\theta_H - \theta_L)}{(2\pi\lambda - \lambda - \pi)^2} > 0.$$

## **Proof of Proposition 2**

In order to prove the monotonicity, it is enough to compute the expression of the first derivative of  $\Gamma$  with respect to  $\lambda$ :

$$\begin{split} \frac{\partial \Gamma}{\partial \lambda} &= \pi \theta_L \, \frac{\partial (\lambda \theta_1(\lambda) + (1-\lambda)\theta_2(\lambda))}{\partial \lambda} + (1-\pi)\theta_H \, \frac{\partial ((1-\lambda)\theta_1(\lambda) + \lambda \theta_2(\lambda))}{\partial \lambda} = \\ \pi \theta_L & \left( -\frac{\pi (\pi-1)^2 (\theta_H - \theta_L)(2\lambda - 1)}{(2\pi\lambda + 1 - \lambda - \pi)^2 (2\pi\lambda - \lambda - \pi)^2} \right) + (1-\pi)\theta_H \left( -\frac{\pi^2 (\pi-1)(\theta_H - \theta_L)(2\lambda - 1)}{(2\pi\lambda + 1 - \lambda - \pi)^2 (2\pi\lambda - \lambda - \pi)^2} \right) = \\ \frac{\pi^2 (1-\pi)^2 (\theta_H - \theta_L)^2 (2\lambda - 1)}{(2\pi\lambda + 1 - \lambda - \pi)^2 (2\pi\lambda - \lambda - \pi)^2}, \end{split}$$

which is  $\geq 0$  for  $\lambda \geq \frac{1}{2}$ .

In order to prove the convexity, it is useful to compute the expression of the second derivative of  $\Gamma$  with respect to  $\lambda$ :

$$\frac{\partial^2 \Gamma}{(\partial \lambda)^2} = \frac{2\pi^2 (1-\pi)^2 (\theta_H - \theta_L)^2 (1+12\pi\lambda(1-\lambda)(1-\pi) - 3\pi(1-\pi) - 3\lambda(1-\lambda))}{(\pi\lambda + (1-\lambda)(1-\pi))^3 (\pi(\lambda-1) + \lambda(\pi-1))^3}.$$

The expression is positive as it can be proved that the term  $(1 + 12\pi \lambda (1 - \lambda)(1 - \pi) - 3\pi (1 - \pi) 3\lambda (1 - \lambda))$  (call this X) is strictly positive. To see this, compute the first derivative with respect to  $\lambda$  which is equal to  $3(2\pi - 1)^2(2\lambda - 1)$  and therefore positive. Hence the term X increases in  $\lambda$ ; it is immediate that X is equal to zero for the smallest value of  $\lambda$ , i.e.  $\lambda = 1/2$ . Therefore for any value of  $\pi$  and  $\lambda$ , X is positive.

## **Proof of Proposition 3**

The second derivative of the objective function (3) is equal to:

$$\frac{\partial^2 u^i(\cdot)}{\partial \tau} = \frac{-2\Gamma + (\theta_j)^2}{a}.$$

The condition stated by Assumption 1 is sufficient for the expression to be strictly negative as the maximum value that  $\theta^2_j$  can take is  $\theta^2_H$  and the minimum value that  $2\Gamma$  can take is  $2\theta^2_L$ .

## **Proof of Proposition 4**

Proved by the numerical analysis reported in Figure 1.

## **Proof of Proposition 5**

If  $\pi > 1/2$ , since  $\lambda \ge 0.5$ , the majority of the population is the group of  $\theta_L$  agents living in community 1, i.e.  $p(\theta_L, 1) = \pi \lambda > 0.5$ . Their ideal tax rate  $\tau$  ( $, \theta_1$ ) increases in  $\lambda$  by the previous proposition. Symmetrically, if  $\pi < 1/2$ , since  $\lambda \ge 0.5$ , the majority of the population is the group of  $\theta_H$  agents living in community 2, i.e.

 $p(\theta_{H}, 2) = (1 - \pi)(1 - \lambda) > 0.5$ . Their ideal tax rate  $\tau(\cdot, \theta_2)$  decreases in  $\lambda$  by the previous proposition.



#### Article

# Planners in the Future City: Using City Information Modelling to Support Planners as Market Actors

Emine Mine Thompson \*, Paul Greenhalgh, Kevin Muldoon-Smith, James Charlton and Michal Dolník

Department of Architecture and Built Environment, Northumbria University, Newcastle upon Tyne, NE1 8ST, UK; E-Mails: emine.thompson@northumbria.ac.uk (E.M.T), paul.greenhalgh@northumbria.ac.uk (P.G.), kevin.muldoon-smith@northumbria.ac.uk (K.M.-S.), j.charlton@northumbria.ac.uk (J.C.), dolnikm@study.fce.vutbr.cz (M.D.)

\* Corresponding author

Submitted: 11 January 2016 | Accepted: 1 March 2016 | Published: 29 March 2016

#### Abstract

Recently, Adams and Tiesdell (2010), Tewdwr-Jones (2012) and Batty (2013) have outlined the importance of information and intelligence in relation to the mediation and management of land, property and urban consumers in the future city. Traditionally, the challenge for urban planners was the generation of meaningful and timely information. Today, the urban planners' challenge is no longer the timely generation of urban data, rather, it is in relation to how so much information can be exploited and integrated successfully into contemporary spatial planning and governance. The paper investigates this challenge through a commentary on two City Information Modelling (CIM) case studies at Northumbria University, UK. This commentary is grouped around four key themes, *Accessibility and availability of data*, *accuracy and consistency of data, manageability of data* and *integration of data*. It is also designed to provoke discussion in relation to the exploitation and improvement of data modelling and visualisation in the urban planning discipline and to contribute to the literature in related fields. The paper concludes that the production of information, its use and modelling, can empower urban planners as they mediate and contest state-market relations in the city. However, its use should be circumspect as data alone does not guarantee delivery of a sustainable urban future, rather, emphasis and future research should be placed upon interpretation and use of data.

## Keywords

city information modelling; future cities; GIS; market actors; market rich intelligence; smart cities; spatial planning; urban planning

#### Issue

This article is part of the issue "Urban Forms and Future Cities", edited by Luca D'Acci (Erasmus University Rotterdam, The Netherlands), Tigran Haas (KTH Royal Institute of Technology, Sweden) and Ronita Bardhan (Indian Institute of Technology Bombay, India).

© 2016 by the authors; licensee Cogitatio (Lisbon, Portugal). This article is licensed under a Creative Commons Attribution 4.0 International License (CC BY).

## 1. Introduction: Planning in the Future City

In order to reflect on the theme for this thematic issue, *Urban Forms and Future Cities*, this paper focuses on one of Adams and Tiesdell's (2010) three recommended areas for capacity building in relation to the contemporary spatial planning process in the future city, that of the need for *market rich information and knowledge*. Justifying this focus, Adams and Tiesdell (2010) argue that the generation and use of *market rich Information and knowledge* can assist in the mediation and management of land, property and urban consumers in the future city. This is because in most mature urban locations, urban development is financed by the private sector, *making the ability of spatial planners to understand and influence property markets and development processes a crucial test of their effectiveness* (Adams & Tiesdell, 2010, p. 188). The paper analyses this situation through the lens of two City information Modelling (CIM) projects in order to consider:

- How CIM can assist in the creation of *market rich information and knowledge.*
- The opportunities and challenges involved in this potential relationship in the future city.

In this paper, *future cities* is a term used to imagine what cities themselves will be like, how they will operate, what systems will orchestrate them and how they will relate to their stakeholders (citizens, governments, businesses, investors, and others), in the future (Moir, Moonen, & Clark, 2014).

In this imagination of the future it is no longer enough to think of the city as the sum of its land, buildings and infrastructure. The contemporary city should be engaging directly with all of its users, in order to understand and improve their lives. This is because; physical spaces, systems and users are increasingly becoming part of Mitchell's (1995) Soft City, emitting large quantities of data in real time. Indeed, why shouldn't we focus in on this area? Graham (2004, p. 35) indicates that, over the past 8000 years, cities have always been places where the processing of information and the creation of knowledge have been concentrated. However, this does not mean that the emergence and ubiquity of big data should be taken as a panacea for planning in the future city. Rather, big data provides the potential bedrock for new urban knowledge when it is efficiently utilized.

Illustrating this situation, from the mid-2000s, influenced by Building Information Modelling (BIM) and its success and promises for the construction industry, the term City Information Modelling (CIM) or urban information modelling, came into common use (Beirão, Duarte, Montenegro, & Gil, 2009; Duarte, Beirão, Montenegro, & Gil, 2012; Gil, Almeida, & Duarte, 2011; Gil & Duarte, 2008; Hamilton et al., 2005; Khemlani, 2007). The authors define CIM as a cross disciplinary, holistic approach to the generation of spatial data models in which the integration, application and visualisation of city data is used to manage and mediate the demand for land, property and environmental resources; the aim being to balance multiple stakeholders' needs in order to achieve sustainable and liveable cities whereby citizens play a major role in city governance. A simple way of understanding CIM is the following: if the smart city can be taken to mean the transference of the city from the analogue age to the digital one, then CIM is the practical application of this digital data in relation to the management and planning of the future city in collaboration with its citizens and stakeholders.

This paper does not attempt to illustrate a history of the smart city (for a thorough appraisal of the recent eruption in literature in relation to this debate see Kitchin, 2014), instead it is enough to state that "the smart city concept has been around since the 1990s, but it is still a fairly new concept, evolving from, and in tandem with, technological developments...and the concepts and research areas of the 'virtual city', 'wired city', 'informational city', 'telecity', 'intelligent city', 'urban cybernetics', and the 'digital city', all of which reflects a technologically enhanced vision of a city" (Thompson, 2015, p. 501).

The analysis in this paper is focused on two ongoing CIM projects in the Department of Architecture and Built Environment at Northumbria University, namely Geo-Visualising Commercial Real Estate Markets (GV-CREM) and Virtual NewcastleGateshead (VNG). Collectively, these projects combine research in 4 specialist areas, City modelling and data (Thompson, 2015; Thompson & Greenhalgh, 2014; Thompson & Horne, 2010) urban visualisation (Charlton, Giddings, Thompson, & Peverett, 2015; Giddings, Charlton, & Horne, 2011; Horne, Thompson, & Charlton, 2014) real estate market modelling (Greenhalgh, 2008; Greenhalgh et al., 2003; Greenhalgh & King, 2010, 2013) urban finance and digital spatial preference modelling (Muldoon-Smith et al., 2015; Muldoon-Smith & Greenhalgh, 2015) indicating the multi-disciplinary nature and collaborative ethos at the heart of CIM. Taken together, the learning outcomes of these two projects enable the authors to reflect upon the opportunities and challenges involved in the generation of market rich information and knowledge and help answer the underlying research question in this paper:

How can City Information Modelling (CIM) help planners to influence urban form and the future city?

The aim of this appraisal is not to critique the respective projects and their methodologies (both have strengths and weaknesses) but rather to better understand how CIM can aid urban planning through the generation of market rich information and knowledge.

These reflections are structured around four key themes:

- 1. Accessibility and availability of data
- 2. Accuracy and consistency of data
- 3. Manageability of data
- Integration of data

Each theme discusses the opportunities and challenges faced by each project while the proceeding section reflects upon how deployment of CIM could be improved in the UK through our attempts to integrate the respective types of projects already introduced, into a holistic City Information Model (CIM).

Throughout, the paper reflects upon the broader concern of how urban planners can exploit the inherent potential in CIM and the challenges they face in doing so. The concluding section reflects upon the underlying research question and argues that CIM offers new and enhanced opportunities for planners and other professionals working in the urban environment. Particularly, in relation to the deployment of real time data into the analysis of the conditions in which key planning and resource allocation decisions are made and the appreciation of the longer term impact of such decisions. However, they should also proceed with caution because ubiquitous urban data isn't a panacea for urban problems, rather its application, through considered interpretation, is a useful tool for informing the multi stakeholder spatial planning process.

Most of the reflection in this paper will take place in relation to spatial planning in the UK with particular emphasis on England, however the reflections and conclusions in this paper will also have salience for the devolved administrations and the international urban planning audience because most mature urban locations face similar types of challenges in relation to the generation, management and application of urban data. While the findings should also be useful to planners in emerging cities in the developing world where an understanding of the urban process will be beneficial.

## 2. Planning Intelligence

According to Clifford and Tewdwr-Jones (2013) urban planning in England is increasingly defined by spatial planning, taken to mean the strategic co-ordination and inclusion of disparate policy directives and stakeholder interests in contrast to traditional forms of more static 'land use' and 'town and country planning' approaches. Yet, spatial planning's underlying evidence base is still regularly founded on historical methods of data generation and analysis. Yes, the gathering of data and the use of current technology has been an everyday working practice for planners for decades; for example in the 1980s local governments in the US started applying IT, notionally to speed up data processing but also to improve the delivery of services and to potentially increase political participation (Guthrie & Dutton, 1992). Moreover, Booth (2003) tells us that computers have been used in the English tradition of Development Control since at least the 1970's. However, in the main, technology has been used for routine administrative tasks and gathering data, rather than as a means of managing and shaping the built environment holistically.

Examples to the contrary do exist; (Batty, 1991, 1997, 2007; Batty & Xie, 1994; Baud, Scott, Pfeffer, Sydenstricker-Neto, & Denis, 2014; Geertman, Ferreira Jr, Goodspeed, & Stillwell, 2015; Gordon, Karacapilidis, Voss, & Zauke, 1997; Laurini, 2002; Páez & Scott, 2005; Shiode, 2000; Wu, He, & Gong, 2010; and many others) researchers in transportation modelling, agent-based modelling, GIS, public participation, urban morphology, spatial analysis, and virtual cities, have been working in these overlapping fields for several decades now. In-

deed, research has emanated from various outlets such as Computers in Urban Planning and Urban Management Conference (CUPUM), Urban Data Management Symposium (UDMS), Journal of Urban Technology, and Computer, Environments and Urban Systems Journal and many more. Yet, in the UK we believe that examples of this work are the exception, rather than the norm. Spatial planning in the UK finds itself in a state of inertia increasingly cognisant of the potential, and need for new data models (Adams & Tiesdell, 2010; Batty, 2013; Tewdwr-Jones, 2012) to inform strategic spatial planning but still reliant on tried and tested practices of strategy development and evidence gathering.

Illustrating this situation, Turley Planning Consultancy (2015) recently surveyed 326 Local Planning Authorities and found that 50% had an employment land evidence base which pre-dated the publication of the 2012 National Planning Policy Framework (NPPF) which is the most recent review of planning in England. Planning Policy Guidance published in 2014 even recommends that ELR's do not need to be carried out anymore regularly than every 5 years, although they should be updated more regularly to account for changing circumstances. This means that in certain circumstances planning in England is quite literally conducted through the rear view mirror (Turley Planning Consultancy, 2015).

Exacerbating this situation it is quite common to see a long process of plan-led strategy formulation, traditionally through structure and unitary development plans and more recently, regional spatial strategies, local development frameworks and, laterally, local plans and core strategies. Each document goes through a long process of formulation and is underpinned by a wide selection of underlying research exercises, such as Employment Land Reviews (ELR) Strategic Housing Market Assessments (SHMA) and Strategic Housing Land Availability Assessments (SHLAA). However, many of these documents, by the time they are adopted, are years out of date. On one hand this is because of continuing macro and micro level socio-economic changes, and on the other hand, the time taken for consultation and revision and the ceaselessly changing nature of the planning system in England (Clifford & Tewdwr-Jones, 2013) which leads to the requirement for continual reformulation before publication.

So, the challenge is to capture information resources that have the capacity to inform urban planning in a timely and accurate fashion; in order to inform the strategy formulation process and to enable planners to exert influence over the form and development of the future city. The proceeding section discusses how CIM can fill this deficit in knowledge and identifies the opportunities and challenges involved in this relationship. Consistent with Adams and Tiesdell (2010), we do not seek to contribute to the rich debate in relation to spatial planning (see Clifford & TewdwrJones, 2013) for an account), rather, we seek to investigate how CIM can be used as a tool by urban planners, operating as market actors, to nourish the context in which spatial planning takes place and to inform strategic planning and resource allocation decisions.

## 3. The Projects

The first project, Geo-Visualising Commercial Real Estate Markets (GV-CREM) has generated an experimental multi-criteria urban real estate model which seeks to understand the nature and vitality of commercial real estate markets in England and Wales. Initial modelling has focused on Newcastle upon Tyne (Tyne and Wear), Leeds and Croydon, which exhibit large, mature commercial real estate markets and offer the potential for inter and intra-regional comparative analysis. The underlying data is non-geometric and rests upon a GIS dataset comprising physical characteristics of commercial and industrial floorspace, occupancy status and rental value information. The database contains approximately 5billion sq.ft .of floorspace data (1bnsq.ft.of office, 1bn sq. ft. of retail and 3bnsq.ft.of industrial space) and has its origins in the National Summary Valuation Data Set and National Non Domestic Rating Returns created by the Valuation Office Agency (VOA). Taken together, these data sets represent an accurate picture of commercial and industrial real estate stock in the UK (Katyoka & Wyatt, 2008). The model is also capable of incorporating demand approximation information secured through internet search activity. The data model is intelligent, can be disaggregated to individual buildings or aggregated to the metropolitan or functional economic area, and can be visualised in both 2D and 3D (with potential for 4D longitudinal analysis using time series data). The 3D representation in Figure 1 demonstrates the utility of this model, where the height of each tower indicates the quantity of floorspace in each location and the colour denotes the relative value of that floorspace.

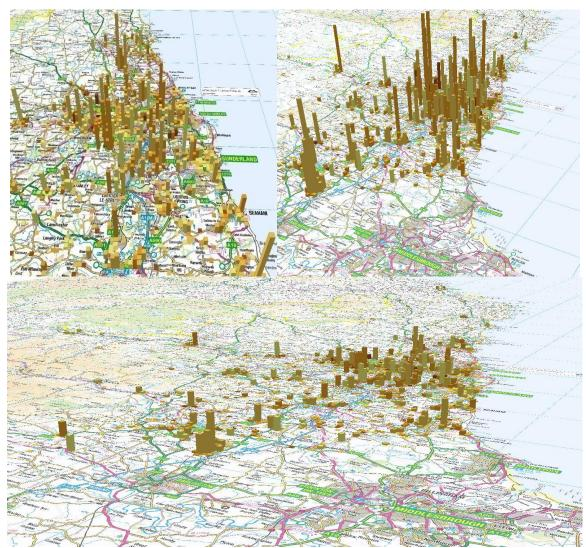


Figure 1. Topological representation of commercial real estate supply in Tyne and Wear.

Furthermore, the representations in Figure 2 indicate the relative characteristics of commercial office space in Croydon. In this representation Croydon has been sub-divided into equal size grid squares. The dots indicate the location of commercial office property while each grid square has been scaled to indicate the relative quantity of commercial office space in each location with the colour denoting the value of office space.

In response to the report from Turley Planning Consultancy (2015) Project GE-VCREM has the ability to provide up to date employment land data while it also has the ability to inform more efficient land use planning and economic development strategy development. Following the recent turn towards fiscal decentralisation in England it also has the underlying ability to monitor and understand the impact of business rate retention and the contemporary performance of urban finance initiatives and economic stimulus programmes such as Tax Increment Financing and the continuing evolution of Enterprise Zones. This is because the basic data infrastructure of GV-CREM is founded on the English business rate system.

Finally, Figure 3 describes the spatial distribution of potential office, retail and industrial occupier preference in Leeds. The aim of this emerging project is to use internet search behaviour to approximate potential occupier preference for office, retail and industrial floorspace in Leeds (Muldoon-Smith et al., 2015). The intention is to use these urban search signals in the future to analyse the relationship between the location of office, retail and industrial premises and where potential occupiers of these types of commercial and industrial floorspace ac-

tually want to locate. This research has been developed to expose potential mis-matches between where business occupiers want to locate and the physical location of office, retail and industrial business premises and in order to help guide the location of new commercial and industrial floorspace development.

The second project, Virtual Newcastle Gateshead (VNG) (Figure 4) is geometric and has been designed to visualise the urban fabric of neighbouring settlements of Newcastle upon Tyne and Gateshead in the North East of England. Initiated in 2008, in partnership with the two local authorities, the project provides a definitive, accurate, interactive city model that offers a cost effective stakeholder communication tool and way of understanding the wider implications of planning applications. VNG is; helping to streamline and increase the transparency of the planning process, supporting a number of research and enterprise activities, allowing the University to engage with a number of local and national external parties and public groups.

Both projects demonstrate the applicability of CIM to contemporary spatial planning England. On top of the perennial importance of 'location, location, location' we now have 'evidence, evidence, evidence'. Yet, the design evolution of both projects has not been straight forward, each project has been beset, to varying degrees, by issues of data accessibility and availability, data accuracy and consistency, data manageability and data integration. The following section explores these issues and reflects on the challenges involved in the integration CIM into the spatial planning practice to inform future CIM development.

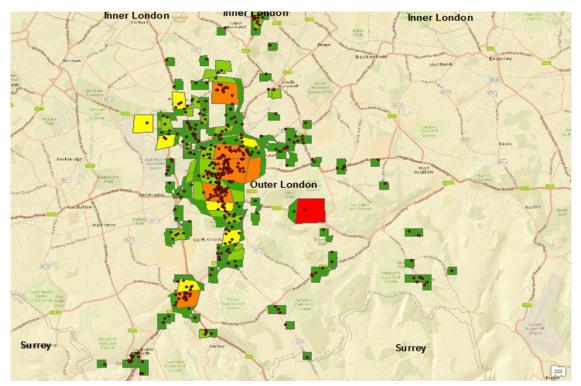
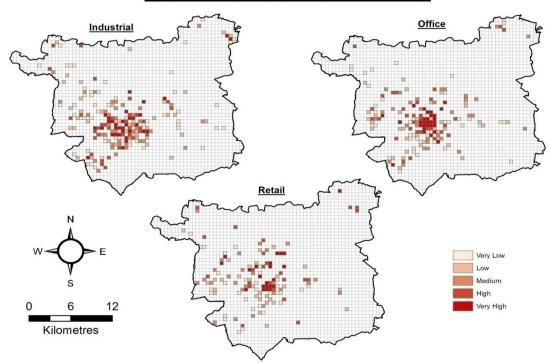


Figure 2. Relative scaling in Croydon.

COGITATIO



## **Visualisation: Search Intensity**

Figure 3. Potential occupier preference in Leeds.



Figure 4. VNG model (central core area).

3.1. City Information Modelling: Opportunities and Challenges

3.1.1. Accessibility and Availability of Data

Making data available is one thing, doing this efficiently

is another entirely. In other words, how data is published and its format informs its accessibility and future usability for research and practical purposes. Illustrating this situation, project GV-CREM had considerable difficulty accessing uniform information for its database despite the UK Government's commitment to open data. Illustrating this situation, the VOA, charged with creating the national summary valuation data set every five years, only release information through its internet based Agent Mode System. Immediately, this would appear to be a positive situation, however, they only release information through an individual hereditament that is an individual parcel of property that is available for rent. The hereditament can pertain to an entire building or a in the case of office buildings, which are traditionally subdivided for rental purposes, a part of a building, for example a floor or suite. To put this in perspective there are 1.8 million hereditaments in England and Wales, if we place an approximate time of 1 minute per view on each individual hereditament in VOA agent mode, without sleep, it would take 4 years for one person to create an aggregated property data base for England and Wales. The solution to this issue was purchasing the information through university funds, an option open to the authors but not one that is readily available to smaller organisations and independent researchers.

Furthermore, the database also makes use of National Non Domestic Rate Returns (NNDR) which is data related to vacant commercial properties. Access to this data is inconsistent, some local authorities publish it on a quarterly basis via their websites, and some only release it through formal request while others refuse to release it at all.

Similarly, creating a 3D city model can be a challenging task. Specialist companies use airborne acquisition and photogrammetry techniques to create these 3D city models. Considering the VNG project started in 2008 the accessibility to 3D data was rather limited and expensive, preventing availability of this type of data to smaller organisations and independent researchers. During the initial years of creating VNG, there were accessibility issues. These issues were generally in relation to the different and sometimes incompatible IT systems and software within and across these three organisations and remote access and version control. Encouragingly, advances in data collection techniques, computer graphics cards, processing power and 3D reconstruction methods (Gröger & Plümer, 2012) have enabled the capture, production, storage and visualisation of more complex models an achievable goal. With new techniques and technologies increasing their availability and speed of creation, virtual city models similar to VNG are becoming more common. In fact, Morton, Horne, Dalton, & Thompson (2012) have identified over one thousand models worldwide.

However, the issues of accessibility and availability identified in this section could be greatly assisted if public data was open source by default, without restrictions on commercial use, and made available in non-proprietary and open formats. This would be aided by national, regional and local governments publishing a list of the datasets that they do not publish as well as the ones that that they do release. Clearly, the journey toward quality open data is an on-going process. However, this debate should not only be in relation to government transparency, perhaps the onus should also be on those involved in CIM and urban planning to prove that releasing quality open data is a worthwhile activity.

## 3.1.2. Accuracy and Consistency of Data

During the initial stages of project GV-CREM an early decision was taken to omit Edinburgh and Birmingham from the case study because the data that each local authority provided was of such poor quality. Both of these locations are significant omissions from the UK case study, both containing mature commercial office markets, and is a source of considerable frustration on the researchers' part. Furthermore, different locations store and process their data in different ways and use different data storage applications which results in significant issues of consistency upon receipt of data in terms of format and the consequent time taken to refine data sets into a synthesis. This was particularly evident in the NNDR data set. The VOA data set was more consistent in terms of format. However, the information that was input into the VOA data set was inconsistent (especially in relation to address), reliant on the individual valuation officer conducting a building assessment, an issue also identified by Astbury and Thurstain-Goodwin (2014).

The VOA summary data could be immediately improved if each valuation office carried a GPS system and logged the geo-coordinates for each hereditament and building. This would counteract address information inconsistency and enable the differentiation of buildings with identical post codes. Furthermore, each building should be given a unique property reference number which can then be related to the underlying billing account reference numbers and hereditament. Currently, it is possible to subdivide a hereditament based valuation into its constituents parts, however, this facility would be exponentially more powerful if this process could be applied to entire buildings.

Furthermore, as VNG is being developed to be used within the urban planning process, confidence is required in relation to the degree of accuracy of the data. A pilot study conducted by Horne (2009) compared the accuracy of the current 3D data with the true urban form, by comparing specific views from the model with traditional photomontage and surveying techniques. Undertaking this study proved that the accuracy of the model satisfied planners from both councils (Figure 5).

## 3.1.3. Manageability of Data

This issue of data manageability rests on Garnter Analysts Doug Laney's (2001) classic big data conundrums

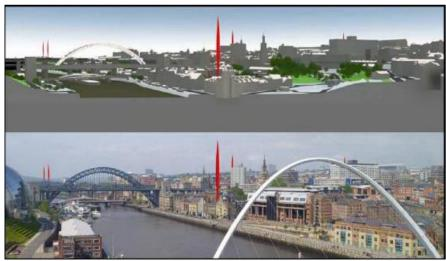


Figure 5. Verification of accuracy of Virtual Newcastle Gateshead. Source: Horne, 2009.

of *volume*, *variety* and *velocity* (not to mention the other two v's veracity and validity). Firstly there is just so much information that it is difficult to know where to start or when to stop. Only a few years ago the frustration was not being able to do enough, now it is possible to answer almost anything providing the volume of information can be harnessed. Then there is variety, perhaps the greatest challenge in CIM is the sheer quantity of incompatible data sets which cannot be integrated without considerable re-engineering. The consequence is the need for multiple software and hardware solutions which operate at best in unhappy compromise. The final issue is velocity, not only is there a great deal of information produced, it is also generated repetitively and increasingly in real time.

One of the key challenges for spatial planning will be to harness this challenging potential as there is now real scope for planning strategy, decision making and negotiation to be evidenced in relative real time. Hitherto, it has been common place for planning authorities to rely on evidence collected sometimes decades ago. However, it is now possible for initiatives like Project GV-CREM and the emerging research into digital search preference signals to evidence and justify new strategic employment land allocations and to support or defend against new development proposals with contemporary market intelligence.

To date, VNG has been delivered and managed as set of "tiles" or city square areas that are stored in a widely used 3D graphical format (DWG) to support the managing and use of the 3D data. Within each tile a naming and layering convention is used to allow distinction between roads, paths, vegetation, buildings etc. This format is ideally suited to loading selected areas of the model and performing the required visualisation and analysis tasks. However up until recently, additional interoperability of the data beyond this visual assessment is limited. This initial format is not suited to many other forms of analysis that may require bringing together data from several or all tiles, or the integration of other urban information from external databases. It is therefore the interoperability, rather than its similarity to the real world which should be the focus of such models moving forward (Bodum, Kjems, Kolar, Ilsøe, & Overby, 2006).

## 3.1.4. Integration of Data

Perhaps the greatest challenge in relation to project GV-CREM has been the problematic nature of data integration. Ideally, all data providers should use consistent information database systems and all property data sets should contain a common unique property reference number (UPRN) with which to easily link data sets. A constant frustration throughout the research project is that there is a lot of information out there that remains un(der)exploited because of the time related difficulty associated with linking them together. For instance, the researchers would have liked to link Environmental Performance Certificate Information (EPC) data to the model and the National Land Use Data Base (NLUD). Although available to the public in nonaggregated form (EPC), and in raw format (NLUD), each assessment does not have a common identification code. Furthermore, the respective floor space measurement methods in the EPC data files did not appear to be consistent with the standard measurement of net internal area used by the VOA and NNDR systems.

Similar difficulties have been experienced with the VNG project. Although the CAD based structure of VNG and similar virtual city models are ideally suited for the loading of selected areas of the model for performing the required visualisation commonly associated with such models, additional interoperability of the data beyond this visual assessment is limited. Authors have highlighted a range of other applications that virtual city models could be used for; tourism, pedestrian and transport modelling, culture and heritage, environmental and energy simulations (Batty et al., 2000; Döllner, Kolbe, Liecke, Sgouros, & Teichmann, 2006; Lange & Bishop, 2005) however current attempts to expand the application of virtual city model have been limited. Where attempts have been made, there has been a tendency for such models to be optimised for their intended end purpose, which frequently results in constraining future potential applications and therefore reducing the sustainability of the models created. The research described by Charlton (2011) and Horne, Thompson and Charlton (2014) demonstrated the interoperability of virtual city data to be utilised analytical software tools to predict the performance and visual impact of urban proposals, enabling designers and planners to gain greater understanding of performance prior to construction. However, the authors highlighted how a fully integrated approach was currently limited by the interoperability between certain selected software applications and conclude that in its initial format, VNG is not suited to many other forms of analysis that may require bringing together data from several or all tiles, or the integration of other urban information from external databases.

## 4. Discussion: Creating a City Information Model (CIM)

Digital capabilities of BIM, GIS, urban analysis, geodesign, urban design, urban data science, city information modelling and visualisation have the potential to change approaches to spatial planning. This change is arising partly because of the data infused solutions, as in Smart City applications becoming prominent and partly because requirements of holistic responses to urban problems and moving away from producing answers in silos.

The previous section discussed the opportunities and challenges involved in two CIM projects. This section explores the potential for both types of projects to be combined in order to exploit the data driven attributes of projects GV-CREM and geometric properties of VNG. The remainder of this section explores this situation through a pilot project conducted in the Department of Architecture and Built Environment at Northumbria University over the summer of 2015.

As more emphasis is put on the concept of the smart city and benefits of integrating systems and datasets in order to achieve holistic solutions, the interoperability of VNG is focusing towards the incorporation of data into the geometrical representations. We have seen evidence of *this* within the construction industry and the emergence of BIM. In this notion, digital three-dimensional geometrical data is linked with relative information (material, dimensions, price, stress load, etc.) in order to create a virtual building. This process aids in the development, assessment, construction and management of a building throughout its lifecycle. Although this technology is often applied to single buildings or a small group of buildings rather than city models, current research does highlight the possibilities of applying a BIM-based approach to support future city modelling and management, by utilising GIS (Döllner & Hagedorn, 2008; Gil et al.,2011; Gil, Beirão, Moutenegro, & Dunantie, 2010; Hudson-Smith et al., 2007; Laurini, 2002; Stojanovski, 2013; Thompson & Horne, 2010; and many others). The proposed information-rich virtual city models developed on a database platform would contain geometric parameters, alongside relevant city information to support the assessment and visualisation of the datasets, which would offer greater capabilities in managing, accessing and utilising the advantages of the 3D geometrical data.

## 5. Data Infused Virtual City Model

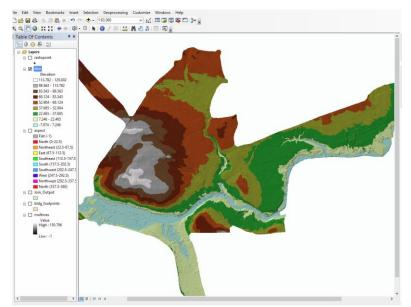
A pilot project undertaken during spring of 2015 aimed to examine the feasibility of the proposed approach in relation to the smart cities agenda, the project aimed to establish the capabilities to add spatial information to the model and to utilise the model for analytical purposes. In order to form the capabilities of the geometrical data linking spatial information, the study focused to embed free and accessible datasets from the Ordnance Survey initially.

The VNG model comprises several layers: buildings, bridges, grass, roads, railroads, footpath, fences, walls, terrain, and trees. The focus of the research was on importing and utilising the buildings layer, due to its complex geometry and relevance and experimenting in attaching a variety of associated datasets. Therefore bridges, railroads, fences, walls and trees layers were excluded from the preliminary study and the grass, roads, railroads, footpath and terrain layers were combined to create a "new terrain" layer, before conversion to a TIN (Triangulated Irregular Network), a digital data structure used in GIS for the surface representation. The aim was to store the buildings as a MultiPatch feature so that one record in the database corresponds with one building. Unfortunately, the structure of the VNG dataset did not allow for this aim to be fully realised; due to the initial 3D modelling techniques used, the individual buildings are not always defined as standalone entities and in many cases they belong to a block of buildings, therefore matching the address data to a specific building became problematic.

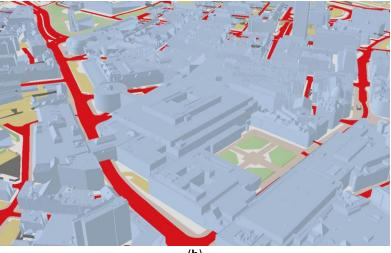
Similarly, the research established that due to the way VNG was modelled, the geometry of the buildings had a number of defects; unnecessary polygons and surfaces which were not closed. Although this is not a barrier in the usage of the model itself for city visualisation purposes, it impairs the performance of the 3D experience. Despite a number of attempts to try and resolve the aforementioned issues within the GIS software, via more automated and scripted routes, a useable solution has yet to be achieved. As such, it was established that a reasonable way to fix this problem is to edit the geometry directly in CAD programme which offers a more powerful set of editing tools. If similar models are to be commonly used within GIS platforms in the future, automated geometry cleaning must be prioritised before importing into the GIS. However, by deriving and embedding some basic geometrical information; height, elevation, area, etc. this experimental project still achieved some impressive outcomes in spatial-visual analysis terms such as skyline, line of sight, construct sight lines, skyline barrier, sunshadow volume, etc. illustrated by Figure 6 (a–f).

From the Ordnance Survey, we utilized; wards, districts and streets data types within the boundary of VNG. By embedding this information within the context of VNG, it became possible to query for example; which ward certain building belongs to. By combining this knowledge with the derived geometrical data (height, elevation, etc.), it is possible to analyse which building is the highest or lowest in a particular ward, district or street.

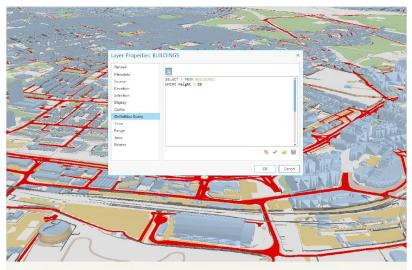
This approach was sufficient for establishing the scope of the proposed approach and highlights the possibilities of what could be done with more and different types of data. For example rent and tax data would make it possible to find out the most expensive part of the city or a certain ward. With the recent record breaking rain fall in UK, flood damage can be determined by using the elevation of the buildings and the height of water level before hand and preparations can be done accordingly. VNG and similar virtual city models clearly have a big potential if GIS approach is to be adopted. Transferring the model to City GML format and embedding spatial information can also produce very useful outcomes. For example the resulting model can serve as an exchange platform and would also greatly extend the usage of the virtual city model.



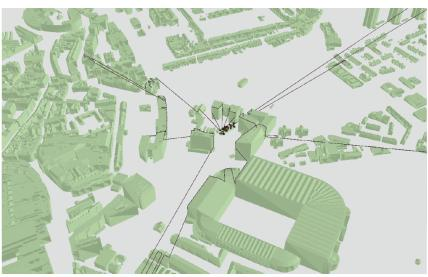
(a)



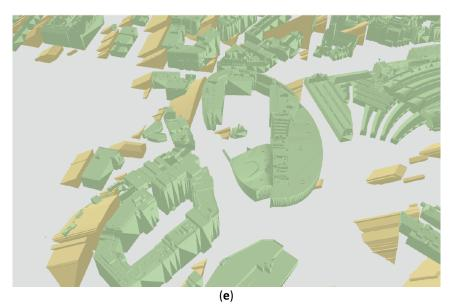




e.g. Select \* FROM Buildings WHERE Height <20 AND Ward='Heaton'
(c)



(d)



Urban Planning, 2016, Volume 1, Issue 1, Pages 79-94





**Figure 6.** VNG 3D model in GIS platform: (a) Terrain model, (b) VNG in shape file format, (c) Querying in VNG, (d) Skyline analysis, (e) Sun-shadow volume, (f) Analysing roof types (flat etc.) and roof orientation.

This pilot study showed that although problematic, a 3D city model can be enriched with different data types and the resulting new model can be utilized for a variety of analysis that can be used within city planning purposes. Whilst it should be acknowledged that this is a limited experiment it is clear that VNG and other similar virtual city model data sets can be more aligned to the development of the "real" city, allowing both visual and analytical assessment of the urban environment.

## 6. Conclusion

The underlying research question in this paper contemplated how City Information Modelling (CIM) can help planners to influence urban form and the future city and the broader concern of how City Information Modelling (CIM) can be used to help planners as market actors understand and influence urban form and the future city. The evidence and experiences presented in this paper suggests that CIM can be used by Urban Planners and academics to re-engage in urban development as market actors. For instance the emerging research into search preference signals indicates how CIM can be used as a powerful tool to inform the traditional basis of assessing planning applications on 'their own merits' in the UK and recognising and evidencing 'other material considerations' in local areas. Project GV-CREM can be used to substantiate employment premises reviews and allocations of employment land, while Virtual City Models (such as VNG) can be used to interrogate the situational detail of new planning applications. In doing so, CIM can be used to counteract rapidly ageing planning documentation and to influence complex negotiations in relation to viability and developer contributions through the Community Infrastructure Levy (CIL) for example. The central projects

indicate how planners can use CIM to model and evidence a better future, for instance by using search preference data to situate new development where occupiers want it. In contrast to the passive records of employment land and premises take up evidenced in traditional employment land studies.

Increasingly, neither state intervention, nor neoliberal market solutions are seen as satisfactory approaches to urban planning challenges. The former is criticised for its managerial inefficiency (see Booth, 2003 for an appraisal of development control and its latter day association with inefficiency) while the latter is criticised for its neglect of external and community interests. Drawing on behavioural and institutional theories of economics and property markets, Adams and Tiesdell (2010) have put forward the argument of planners as 'market actors' where planning practitioners operate confidently within state-market relations. CIM offers an opportunity to answer their call for greater market-rich information and knowledge, however, greater access to information does not automatically mean that planners hold all of the cards, nor should they. Rather, through the development and utilisation of CIM, local planners can play a hands-on role in evidencing and aiding urban change by providing information in relation to potential occupier demand, local infrastructure provision and current land and property availability. This would go some way toward developing a planning intelligence tool which could be used pro-actively in collaboration with the various urban development industries

Summarising our recommendations in the previous sections, we call for a research focus into CIM and the future city around the four key themes that structure this paper. Across the world many cities now have Open Data access sites where a variety of city related data can be downloaded by anyone. Research completed in early 2015 shows that, 159 cities in 30 countries across the world have one or more open data access sites. As well as these countries that have city level open data sites another 32 countries have country level open data sites (Thompson, 2015). Illustrating this situation, building and digital terrain models of Berlin can be downloaded for free since 2013. Similarly, geocoded national address data will be made openly available from February 2016 in Australia. These developments show the potential of open data availability. Yet, there is much more to be done before urban planners can fully utilise the full potential of "urban big data" and CIM in spatial planning.

Therefore, firstly, new research and scrutiny must take place in relation to the accessibility and availability of data in the UK. Secondly, it is imperative that steps are taken to improve the accuracy and consistency of data. Thirdly, there is clear and present need for research into the manageability of urban data, particularly in relation to its volume, variety and velocity but also its validity and veracity. Within the latter two points, validity and veracity, resides a wider issue of data ethics in relation to the massive amounts of data, often personal, that is integrated into CIM platforms. In particular the trade offs and f(r)ictions involved in securing the future city through richer urban data and the security and personal integrity of the millions of individuals who volunteer their data, either directly or passively (Marvin et al, 2016). Finally, the ability to integrate urban data is of significant importance. New research must take place into common unique data referencing systems. The Unique Property Reference Numbering (UPRN) system is gaining ascendency in the UK; however, many datasets still do not carry this number. The difficulty outlined in the previous section, involving the merging of project GV-CREM and VNG, demonstrates this complication and the frustration involved in this situation.

Increasingly, both 'big' and 'small' data demands complex systems of storage and analysis. It is no longer enough to assume that data can be stored on a hard drive: distributed systems and the Cloud are increasingly the order of the day while increasingly complex data algorithms are being designed to understand the disparate nature of data. Therefore, the pressing challenge is to understand how these CIM opportunities and challenges can be brought to bear on the spatial planning pursuit in order to evidence and manage the increasingly complex and disparate nature of urban form.

Central to this concern is the acknowledgement that the use of CIM should be circumspect as more data and intelligence alone does not guarantee delivery of a sustainable urban future. Rather, emphasis, and future research, should be placed upon how new market rich intelligence is turned into knowledge through interpretation and use of data. This is because, amidst so much information, there is a risk that big data will provide planners with 'all of the answers' which echoes the unitary master planning tradition in the 1960's which was criticised for its totalitarianism. Consequently, CIM should be approached critically as a tool, rather than as a means of cursory confirmation. Certainly, new opportunities for real time information are seductive but they do not necessarily solve the problems set out earlier in the paper in relation to old data. Rather, the use of CIM provides planers with a new lens for understanding and influencing the perennial challenge of what the city should be.

## Acknowledgments

The authors would like to acknowledge the contributions of Professor Steve Lockley, Professor of Building Modelling, and Martin Cerny, Senior Research Assistant, at Northumbria University

#### **Conflict of Interests**

There are no conflicts of interest.

#### References

- Adams, D., & Tiesdell, S. (2010). Planners as market actors: Rethinking state-market relations in land and property. *Planning Theory & Practice*, 11(2), 187-207.
- Astbury, G., & Thurstain-Goodwin, M. (2014). Measuring the impact of out-of-town retail development on town centre retail property in England and Wales. *Applied Spatial Analysis and Policy*, 7(4), 301-316.
- Batty, M. (1991). Urban information networks: The evolution and planning of computer-communications infrastructure. In J. F. Brotchie, M. Batty, P. Hall, & P. Newton (Eds.), *Cities of the 21st century: New technologies and spatial systems* (pp. 139-157). New York: Halsted Press.
- Batty, M. (1997). The computable city. *International Planning Studies*, 2(2), 155-173.
- Batty, M. (2007). *Cities and complexity: Understanding cities with cellular automata, agent-based models, and fractals*. Cambridge, MA: The MIT press.
- Batty, M. (2013). Big data, smart cities and city planning. *Dialogues in Human Geography*, *3*(3), 274-279.
- Batty, M., Chapman, D., Evans, S., Haklay, M., Kueppers, S., Shiode, N., & Hudson-Smith, A. (2000). Visualizing the city: Communicating urban design to planners and decision-makers (CASA Working Papers 32). London, UK: University College London, Centre for Advanced Spatial Analysis.
- Batty, M., & Xie, Y. (1994). From cells to cities. *Environment and Planning B: Planning and Design, 21*(7), S31-S48.
- Baud, I., Scott, D., Pfeffer, K., Sydenstricker-Neto, J., & Denis, E. (2014). Digital and spatial knowledge man-

agement in urban governance: Emerging issues in India, Brazil, South Africa, and Peru. *Habitat Internacional*, 44, 501-509.

- Beirão, J. N., Duarte, J. P., Montenegro, N., & Gil, J. (2009). Monitoring urban design through generative design support tools: A generative grammar for Praia. *Proceedings of the APDR Congress*. Cidade da Praia, Cabo Verde: APDR.
- Bodum, L., Kjems, E., Kolar, J., Ilsøe, P. M., & Overby, J. (2005). GRIFINOR: Integrated object-oriented solution for navigating real-time 3D virtual environments. In P. J. M. van Oosterom, S. Zlatanova, & E. M. Fendel (Eds.), *Geo-information for disaster management* (pp. 937-949). Berlin, Germany: Springer.
- Booth, P. (2003). *Planning by consent: The origins and nature of British development control.* London: Routledge.
- Bourdakis, V. (2008). *Low tech approach to 3D urban modelling*. Paper presented at eCAADe 26, Antwerp.
- Charlton, J. (2011). An integrated approach to the design of city centre squares, using three-dimensional computer representations (Doctoral dissertation). Northumbria University, UK.
- Charlton, J., Giddings, B., Thompson, E. M., & Peverett, I. (2015). Understanding the interoperability of virtual city models in assessing the performance of city centre squares. *Environment and Planning A*, 47(6), 1298-1312.
- Clifford, B. P., & Tewdwr-Jones, M. (2013). *The collaborating planner: Planning in the neoliberal age*. Bristol, UK: Policy Press.
- Dollner, J., & Hagedorn, B. (2008). Integrating urban GIS, CAD, and BIM data by service-based virtual 3D city models. In M. Rumor, V. Coors, E. Fendel, & S. Zlatanova (Eds.), Urban and regional data management: Annual 2007 (pp 157-170). London: Taylor & Francis.
- Dollner, J., Kolbe, T. H., Liecke, F., Sgouros, T., & Teichmann, K. (2006). The virtual 3d city model of Berlin: Managing, integrating and communicating complex information. Paper presented at the 25th International Symposium on Urban Data Management, Aalborg.
- Duarte, J. P., Beirão, J. N., Montenegro, N., & Gil, J. (2012). City Induction: Formulating, generating, and evaluating urban plans. *Digital Urban Modelling and Simulation. Communications in Computer and Information Science (CCIS)*, 242.
- Geertman, S., Ferreira Jr, J., Goodspeed, R., & Stillwell, J.
  (2015). Introduction to 'planning support systems and smart cities'. In S. Geertman, J. Ferreira Jr., R.
  Goodspeed, & J. Stillwell (Eds.), *Planning support* systems and smart cities (pp. 1-17). Switzerland: Springer International Publishing.
- Giddings, B., Charlton, J., & Horne, M. (2011). Public squares in European city centres. *Urban Design International*, *16*(3), 202-212.

- Gil, J., Almeida, J., & Duarte, J. P. (2011). The backbone of a city information model (CIM). *Respecting fragile places: Education in computer aided architectural de sign in Europe* (pp 143-151). Slovenia: eCAADe.
- Gil, J., Beirão, J., Moutenegro, N., & Dunantie, J. (2010). Assessing computational tools for urban design: towards a "city information model". 28th Conference on Future Cities (pp. 316-324). Switzerland: eCAADe
- Gil, J., & Duarte, J. P. (2008). Towards an urban design evaluation framework. *Architecture in computro: 26th eCAADe conference proceedings* (pp. 257-264). *Antwerpen*: eCAADe
- Gil, J., Duarte, J. P., Beirão, J., Montenegro, N., & Almeida, J. (2013). *The backbone of city information modelling spatial data models and tools for urban design*. Paper presented at Pedagogy meets Big Data and BIM Conference, University College London.
- Gordon, T., Karacapilidis, N., Voss, H., & Zauke, A. (1997). Computer-mediated cooperative spatial planning. *Decision support systems in urban planning* (pp. 299-399). London: Spon.
- Graham, S., (2004). *The cybercities reader* (1st ed.). London: Routledge.
- Greenhalgh, P. (2008). An examination of business occupier relocation decision making: Distinguishing small and large firm behaviour. *Journal of Property Research*, *25*(2), 107-126.
- Greenhalgh, P., Downie, M. L., Fisher, P., & Barke, M. (2003). Grease to the wheel or a spanner in the works? An investigation of office and industrial occupier displacement and property market filtering in Tyne and Wear using the chaining technique. *Regional Studies*, *37*(4), 381-394.
- Greenhalgh, P., & King, H. (2010). *The application of GIS to investigate occupier chains and property market filtering* (RICS Research Report). London: RICS.
- Greenhalgh, P., & King, H. (2013).Developing an indicator of property market resilience—investigating the potential of GIS to analyse business occupier displacement and property market filtering: A case study of Tyne and Wear. Urban Studies, 50(2), 372-390.
- Gröger, G., & Plümer, L. (2012). CityGML—Interoperable semantic 3D city models. *ISPRS Journal of Photogrammetry and Remote Sensing*, *71*, 12-33.
- Guthrie, K. K., & Dutton, W. H. (1992). The politics of citizen access technology. *Policy Studies Journal, 20*(4), 574-597.
- Hamilton, A., Wang, H., Tanyer, A. M., Arayici, Y., Zhang, X., & Song, Y. H. (2005). Urban information model for city planning. *Journal of Information Technology in Construction*, 10, 55-67.
- Horne, M. (2009). A tale of two cities: A strategic approach for city modelling on a regional scale. Paper presented at CUPUM09 11th International Conference on Computers in Urban Planning and Urban Management, Hong Kong.

- Horne, M., Thompson, E. M., & Charlton, J. (2014). Towards a multifunctional virtual city model. In N. Pinto, J. Tenedório, A. Antunes, & J. Cladera (Eds.), *Technologies for urban and spatial planning: Virtual cities and territories*. (pp. 154-172). Hershey, PA: IGI Global.
- Hudson-Smith, A., Milton, R., Batty, M., Gibin, M., Longley, P. A., & Singleton, A. D. (2007). Public domain GIS, mapping & imaging using web-based services. Paper presented at the Third International Conference on e-Social Science, Ann Arbor.
- Katyoka, M., & Wyatt, P. (2008) An investigation of the nature of vacant commercial and industrial property. *Planning Practice and Research*, 23(1), 125-145.
- Khemlani, L. (2007). Autodesk university 2007. AECbytes Newsletter, 32.
- Kitchin, R. (2014). The real-time city? Big data and smart urbanism. *GeoJournal*, 79(1), 1-14.
- Lange, E., & Bishop, I. D. (2005). Visualization in landscape and environmental planning: Technology and applications. London and New York: Taylor & Francis.
- Laurini, R. (2002). *Information systems for urban planning: A hypermedia cooperative approach*. London and New York: Taylor & Francis.
- Marvin, S., Luque-Ayala, A., & McFarlane, C. (2016) Smart urbanism: Utopian vision or false dawn? London: Routledge.
- Mitchell, W. J. (1995). *City of bits: Space, place and the infobahn*. Cambridge, MA: MIT Press.
- Moir, E., Moonen, T., Clark, G., (2014). What are future cities—Origins, meanings and uses, complied by the business of cities for the foresight future cities project and the future cities. *UK Government*. Retrieved from https://www.gov.uk/government/uploads/sys tem/uploads/attachment\_data/file/337549/14-820-what-are-future-cities.pdf
- Muldoon-Smith, K., & Greenhalgh, P. (2015). Passing the buck without the bucks: Some reflections on fiscal decentralisation and the business rate retention scheme in England. *Local Economy*, *30*(6), 609-626.
- Morton, P. J., Horne, M., Dalton, R. C., & Thompson, E. M. (2012). Virtual city models: Avoidance of obsoles-

cence. Education and Research in Computer Aided Architectural Design in Europe—30th eCAADe Conference (pp. 213-224). Prague: eCAADe

- Muldoon-Smith, K., Greenhalgh, P., Dalton, R., Alvanides, S., King, H., & Sparkes, B. (2015). Urban transactions: Investigating the relationship between spatial preference and spatial configuration in the city of Leeds. Paper presented at the 10th Space Syntax Symposium (SSS10), London.
- Páez, A., & Scott, D. M. (2005). Spatial statistics for urban analysis: A review of techniques with examples. *GeoJournal*, 61(1), 53-67.
- Shiode, N. (2000). Urban planning, information technology, and cyberspace. *Journal of Urban Technology*, 7(2), 105-126.
- Stojanovski, T. (2013). City information modeling (CIM) and urbanism: Blocks, connections, territories, people and situations. In *Proceedings of the Symposium* on Simulation for Architecture & Urban Design (p. 12). San Diego: Society for Computer Simulation International.
- Tewdwr-Jones, M. (2012). *Spatial planning and governance: Understanding UK planning*. London: Palgrave-Macmillan.
- Thompson, E. M., & Horne, M. (2010). 3D-GIS integration for virtual Newcastle gateshead. *eCAADe 2010 Conference: Future Cities: Proceedings of the 28th Conference on Education in Computer Aided Architectural Design in Europe* (pp. 767-775). Zurich: *eCAADe*.
- Thompson, E. M., & Greenhalgh, P. (2014). Shaping future cities. *RICS Land Journal*, (Dec/Jan). 14-16.
- Thompson, E. M. (2015). City "is" real-time. In *Proceedings of the 33rd eCAADe Conference—Volume 1* (pp. 501-510). Vienna: eCAADe
- Turley Planning Consultancy. (2015). *The Land that time forgot: Planning for employment land. UK:* Turley Planning Consultancy.
- Wu, H., He, Z., & Gong, J. (2010). A virtual globe-based 3D visualization and interactive framework for public participation in urban planning processes. *Comput*ers, Environment and Urban Systems, 34(4), 291-298.

## About the Authors



#### Dr. Emine Mine Thompson

Emine Mine Thompson is senior lecturer in Visualisation and Programme Leader of MSc Future Cities programme at Northumbria University. Her research and teaching interests revolve around visualisation, virtual city modelling, smart/future cities and technologies such as augmented reality, VR and BIM. Recently she led a visualisation project which was part of the Future of Cities Foresight Project. She is a council member of eCAADe and a member of Northumbria University's Virtual Reality and Visualisation Group (VRV).



## Dr. Paul Greenhalgh

Paul Greenhalgh MRICS is a Reader in Real Estate Economics, Faculty Director of Research Ethics and Founder of the URB@NE Research Group and R3intelligence Consultancy. He is widely published in the field of Urban Policy evaluation and the spatial analysis of commercial real estate markets. Paul's recent research investigates the implications of Government changes to the Business Rates System in England and the spatial modelling of their potential impact.



#### Dr. Kevin Muldoon-Smith

Kevin Muldoon-Smith is a Research Consultant and Associate Lecturer at Northumbria University. He is co-founder of R3intelligence consultancy specialising in property market information and research. His expertise exists at the interface of real estate development, finance and public policy in which he is widely published in academic and professional circles. His current research and consultancy projects are in two main areas: first, the impact of government policy on real estate and public finances in the UK; second, the use of big data to model urban real estate stock characteristics and occupier search behaviour.



## **Dr. James Charlton**

James Charlton is a lecturer in Architecture at Northumbria University and a member of the University's Virtual Reality and Visualisation Group (VRV). Following his completion of his PhD in 2011, focused on the interoperability and application of virtual city models and performance software in the design of city centre squares, James' professional activities have continued to focus on the use of digital tools to support design communication and evaluation within architecture and urban design.



#### Michal Dolnik

Michal Dolnik studied GIS/Geomatics at Brno University of Technology, in the Czech Republic, during which he spent atteneded the Geoinformation and Geomatics programme at the Technische Universität Wien in Vienna and spent an internship with the VirtualNewcastleGateshead (VNG) Project Northumbria University. Michal's other work experience includes participation in smart City projects, conversion of 3D CityGML data to 3D GIS, data processing and collection from sensor network and as a developer of GIS web-based applications.



#### Article

# **Compact Cities Are Complex, Intense and Diverse but: Can We Design Such Emergent Urban Properties?**

Hye Kyung Lim \* and Jaan-Henrik Kain

Department of Architecture, Chalmers University of Technology, 41296 Gothenburg, Sweden; E-Mails: kyung@chalmers.se (H.K.L.), kain@chalmers.se (J.-H.K.)

\* Corresponding author

Submitted: 16 December 2015 | Accepted: 8 March 2016 | Published: 30 March 2016

## Abstract

Compact cities are promoted by global and local policies in response to environmental, economic and social challenges. It is argued that increased density and diversity of urban functions and demographics are expected to deliver positive outcomes. 'Emerged' urban area which have developed incrementally seem to exhibit such dense and diverse characteristics, acquired through adaptation by multiple actors over time and space. Today, 'design-based' planning approaches aim to create the same characteristics here and now. An example of such is the City of Gothenburg, Sweden, which strives to involve multiple actors to 'design' urban density and mixed use, but with unsatisfactory outcomes. There is reason to investigate in what way current planning approaches need modification to better translate policy goals into reality. This paper studied which type of planning approach appears to best deliver the desired urban characteristics. Two cities are studied, Gothenburg and Tokyo. Today, these cities operate under different main planning paradigms. Tokyo applies a rule-based approach and Gothenburg a design-based approach. Five urban areas were studied in each city, representing outcomes of three strategic planning approaches that have been applied historically in both cities: 1) emergent compact urban form; 2) designed dispersed urban form; and 3) designed compact urban form. Planning outcomes in the form of density, building scales and diversity were analysed to understand if such properties of density and diversity are best achieved by a specific planning approach. The results show that different planning approaches deliver very different outcomes when it comes to these qualities. To better support ambitions for compact cities in Gothenburg, the prevailing mix of 'planning by design' and 'planning by developmental control' needs to be complemented by a third planning strategy of 'planning by coding' or 'rule-based planning'. This is critical to capacitate urban planning to accommodate parameters, such as timing, density, building scale diversity, and decentralization of planning and design activities to multiple actors.

## Keywords

compact city; density; diversity; emergent urban form; rule-based planning; urban adaptability; urban resilience

#### Issue

This article is part of the issue "Urban Forms and Future Cities", edited by Luca D'Acci (Erasmus University Rotterdam, The Netherlands), Tigran Haas (KTH Royal Institute of Technology, Sweden) and Ronita Bardhan (Indian Institute of Technology Bombay, India).

© 2016 by the authors; licensee Cogitatio (Lisbon, Portugal). This article is licensed under a Creative Commons Attribution 4.0 International License (CC BY).

## 1. Introduction

## 1.1. Compact City Policies

Global and European policies on urban development promote the 'compact city' concept as a response to

challenges such as climate change, environmental issues, economic development, social cohesion and attractivity. A number of recent UN-Habitat reports and policy papers argue that compact city structures have positive effects on citizen health, economy, resource efficiency, social cohesion and cultural dynamics (UN Habitat, 2011, 2014a<sup>1</sup>, 2014c, 2015) and that low population density is the most environmentally harmful urban form in both mono-centric and polycentric urban structures (UN Habitat, 2014b).

This line of argument is picked up by European Union policy documents, arguing that a compact and diverse city structure has positive effects on citizen health, economy and efficient use of resources (Commission of the European Communities, 2011), and that cultural, social and political dynamics are promoted by density, proximity and diverse choices available within compact cities (Commission of the European Communities, 1990). The OECD, claims that compact city policies will result in lowered CO<sup>2</sup> emissions and reduced energy consumption in transportation, not only on the metropolitan scale but also on the neighbourhood scale, but also in conservation of farmlands and biodiversity, and in reduction of infrastructure cost and increase of labour productivity (OECD, 2012).

In Sweden, the City of Gothenburg's visions and policies are developed along these lines, promoting dense and mixed use urban patterns to reduce socioeconomic segregation and increase liveability, e.g. in the Rivercity Gothenburg Vision (Gothenburg City Council, 2012) and the Development Strategy Gothenburg 2035 (Planning and Building Committee of Gothenburg, 2014).

## 1.2. The Compact City Paradox

As we can see, urban development policies at all levels favour dense and diverse urban patterns. Such policies are supported by the proponents of the agglomeration effects (e.g. Glaeser, 2011) rendered by the proximity of diverse urban components, leading to mixed land use, diversity of demographics and diversity of scales. It is claimed that such qualities provide better economic output (Quigley, 1998) and higher invention rates by providing fertile ground for knowledge spillover (Carlino, Chatterjee, & Hunt, 2007; Glaeser, 2011), reduced energy use through employment density (Mindali, Raveh, & Salomon, 2004), and alleviate social segregation (Burton, 2001). It is also argued that dense and diverse urban patterns are more resilient forms of urban structure, providing a redundancy of functions (Bettencourt & West, 2010), networkability and responsediversity to disturbances (Bristow, 2010; Glaeser, 2011; Offenhuber & Ratti, 2014).

However, compact city policies are also contested in research. It is argued that neighbourhood density might impact negatively on neighbourhood satisfaction (Bramley & Power, 2009), sense of attachment and sense of quality of public utilities (Dempsey, Brown, & Bramley, 2012), and psychological health due to overcrowding (Haigh, Ng Chok, & Harris, 2011). Furthermore, critics of 'Compact city' argue against the concept, highlighting the bigger income gaps, increased ecological footprint due to higher consumption (Heinonen & Junnila, 2011), decreased living space for low income groups and accessibility issues to green space and nature areas (Burton, 2001). Still, negative social problems related to density may be due to the characteristics of the urban areas where poverty is concentrated, rather than to the urban form itself (Bramley & Power, 2009). Increased consumption rates and larger income gaps might be linked to the incidents of accumulation of wealthy population as well as low income population in dense urban areas, not to the urban form itself (Glaeser, 2011). Since crowding is a problem of perception of urban space, this may also be attributed to a design problem and not intrinsically linked to urban compactness (Kearney, 2006).

The correlation between urban problems and urban form is thus unclear. There is a risk that generic problems of urbanization are criticized as being problems of compact cities. As Edward Glaeser puts it: 'Cities do not make people poor; they attract poor people. The flow of less advantaged people into cities from Rio to Rotterdam demonstrates urban strength, not weakness' (Glaeser, 2011, p. 9).

One explanation of the contradictory findings is the persistent lack of clear definitions for what a compact city actually is (Neuman, 2005). The classifications listed in the UN-Habitat's and other policy papers are general, and do not provide concrete guidelines for global implementation. Even if several attempts have been made to establish 'compact city' or 'sprawl' indexes, the heterogeneity of the concepts of density (Churchman, 1999; Manaugh & Kreider, 2013), and diversity (Manaugh & Kreider, 2013), and prevalence of different indexes (Lee, Kurisu, An, & Hanaki, 2015) is problematic for the practical implementation of policy. Another explanation is that the positive properties of compact cities are found in research on urban economics (Bettencourt, 2013; Glaeser, 2011) while research showing negative effects focus on psychological impacts (Haigh et al., 2011), lowered satisfaction (Bramley & Power, 2009), and higher consumption rates (Heinonen & Junnila, 2011).

Due to such inconsistencies in research, there is a risk that the notion 'compact city', ends up as a 'boundary object' similar to concepts such as 'resilience' (Wilkinson, 2011) and 'sustainable development' (Muraca & Voget-Kleschin, 2011), vague enough to justify any type of urban development (Leffers, 2015). However, seeing the notion of the 'compact city' as a boundary object also shifts the focus towards urban transformation as a process (Brand & Jax, 2007). Leaving the critique offered by Neuman regarding the benefits of more compact cities aside for the moment, his argument that 'form is both the structure that shapes process and the structure that emerges from a process' (Neuman, 2005, p. 22) merits further consideration. If form 'is an outcome of evolution' (Neuman, 2005, p. 23), then the arrangement of how to undertake plan-

<sup>&</sup>lt;sup>1</sup> Urban planning discussion note3.

ning in ways that support and guide such an evolutionary process becomes a key issue. Assuming that dense and diverse urban patterns may be beneficial, we need to understand more regarding what types of planning approaches can best promote such properties. There is a need to focus planning evaluation on the implementation of plans, not least in the context of the growing interest in urban form as the spatial concretization of urban sustainability (Oliveira & Pinho, 2010). This paper therefore aims to contribute to such evaluation efforts by responding to the question: What are the differences in outcome of different planning approaches in relation to urban characteristics, such as density and diversity?

Note that this study will only deliver a partial answer to this question, due to the limitation of the conducted study. The following section introduces the understanding of cities as complex systems which will be used as the theoretical underpinning for the study. Thereafter, the methods used to gather and analyse data are described and the two case cities are introduced. The next section presents the results from the study. Finally, the results are discussed and some conclusions are presented.

## 2. Cities as Emerging Complex Systems

The challenges facing cities are increasingly more complex due to the dispersion of power, the divergence of agents, increasing information flows and channels, and the prevailing processes of globalisation (Homer-Dixon, 2011). This complex urban condition is continuously exacerbated by the unpredictability of internal and external factors, such as climate change, sudden demographic changes and financial crisis (Davoudi et al., 2012).

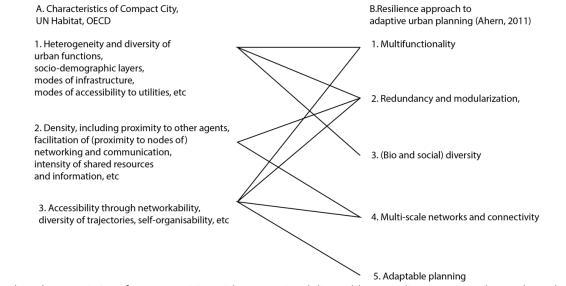
Resilience studies pay particular attention to the problematic of unpredictability, although with a variety of interpretation of the meaning and application of the term (Chelleri & Olazabal, 2012). In the urban context, evolutionary resilience appears appropriate (Davoudi et al., 2012), denoting the ability of a system, not only to bounce back from events causing a shock through robust behaviour, but also to adapt and learn from the past behaviours to surpass the previous state by extending its capacity (Gunderson & Holling, 2002). Such an evolutionary and adaptive view of resilience emphasizes characteristics of discontinuous change, chaos and order, self-organization, and nonlinear system behaviour (Gunderson & Holling, 2002).

Self-organising in conjunction with nonlinear system behaviour, might increase an urban system's capacity for adapting and learning through complex interactions of the rational behaviour of individual 'micro' agents to adapt to changes, collectively rendering a 'macro' adaptive urban emergence that is unintentional (Manesh & Tadi, 2011; Rowley, 1994).

Such emerging complexity is seen as beneficial compared to simplification, as it increases (Marshall, 2012):

- 1) Perceptual richness, where humans fare better psychologically in complex environment;
- Functional capacity through properties such as hierarchy, flexibility, redundancy and specialization of different parts;
- 3) Synergy, where the entirety is greater than the sum of the parts.

When compared to the guidelines found in global policy on urban development, the evolutionary resilience approach to urban planning seems to deliver the outlined characteristics of compact cities. This is achieved through system properties, such as multi-functionality, redundancy and modularization, biodiversity and social diversity, multi-scale networks and connectivity, and adaptable planning (see Figure 1).



**Figure 1**. Policy characteristics of compact cities with properties delivered by a resilience approach to urban planning. Based on Ahern (2011), OECD (2012), and UN-Habitat (2014a).

Resilient urban properties that relate to increased diversity, networks and increased number of agents through density and proximity are often seen in emergent urban areas that have developed incrementally through time, such as European medieval cities (Marshall, 2012; Scheurer, 2007), certain districts of Asian mega-cities and various informal settlements, for example Dharavi in Mumbai (Echanove, 2013).

Emergent systems are defined as systems with a simpler higher order behaviour, that arises from underlying complex interactions; similar to cells emerging from interactions of atoms, society emerges from interactions of people (Page, 2011). Such micro-agent interactions and adaptations at the individual networking level continually create new emergence and increase the robustness of the whole system (Alexander, 1965; Bettencourt, 2013). Also, an urban fabric created by multiple actor layers, incrementally developed with a diversity of building types, scales and functions, is often seen as having the attributes of a more intense and livelier street lives (Eom & Cho, 2015; Jacobs, 1961; Merlino, 2011).

In contrast, modernist planning has focused on idealized plans developed top-down to deliver perfection at the moment of creation, based on control systems correcting 'problems of yesterday' with a 'conventional toolkit' (Taylor, 2003, p. 157; cited in Davoudi et al., 2012; Batty & Marshall, 2012). This planning approach has been criticized for creating simplified and rationalized urban forms out of diverse agendas, including reduced density and separation of urban functions (Alexander, 1965; Marshall, 2012). Alexander (1965) argued that 'planning' cannot reproduce the complex characteristics of urban forms and interactions that have developed incrementally and interactively. Still, attempts have been made to emulate compact city characteristics in post-modern contexts, i.e. diversity of functions and density. Typically, this has been attempted by trying to shape emergent characteristics or forms through site specific designs (Marshall, 2012; Neuman, 2005). However, Marshall (2012) points to the difficulty of planning the kind of urban complexities which are seen in traditional emergent urban forms, through intervention and organization. Large open systems, are impossible to plan without having a complete knowledge of the consequences of such interventions, which evidently is impossible (Marshall, 2012). Marshall and Batty (2012), instead, argue that the challenge is to devise the sort of plan or design which creates the desired functional complexity. Here, Marshall (2012) identifies three planning types that, when combined into a system of planning types, can promote urban complexity:

 Planning by design: Master planning, urban design, or outlines of design, with a preconceived conception of the finished state of a specific whole entity;

- Planning by coding: Use of generative codes to define generic components or relationships of building blocks. Non site specific. Their use can be generative with specification to how elements can be combined to generate an aggregate urban form;
- Planning by development control: Enabling public authorities' influences on what is allowed to be built or not by approving or rejecting specific designs or layouts proposed by private individuals or master planners.

Marshall describes the role of the 'code' in 'planning by coding', as a generative code that 'provides a framework within which individual designers can work' (Marshall, 2011, p. 230). Here, the use of codes for recording landownership in European traditional urbanism have been noted 'as of the earliest and most constant form of written urban memory-structure' (Shane, 2005, p. 25).

In summary, four main outcomes of planning can be distinguished that are helpful for analysing how different planning types relate to the processes of developing dense and diverse urban patterns (see Table 1).

Table 1. F	our outcome	s of two	main p	planning	types.
Adapted after Marshall (2012).					

Adapted after Ma	rshall (2012).		
Approac	Planning by		
Form	coding	design	
	Α.	С.	
Low density and	Functional	Functional	
diversity	simplicity	separation	
	Continuous	Ready-made	
	adaptation	neighbourhoods	
	В.	D.	
High density and	Functional	Simulated	
diversity	complexity	complexity	
	Continuous	No adaptive	
	adaptation	capacity	
	-	· ·	

- A. *Emergent dispersed urban form:* Planning by coding with no compact city ambitions leads to sprawling patterns and uniform uses. Although continuous adaptation takes place, low diversity decreases the capacity to quickly evolve into new emerged states.
- B. Emergent compact urban form: Planning by coding aimed at high density and diversity facilitates incremental and individual micro interactions through time and space by multiple actors. Since emergence is continuous and diversity is high, such urban systems have the possibilities to change and adapt to create new emerged states.
- C. *Designed dispersed urban form:* Planning by design, where rationalization and simplification

create compartmentalized urban patterns. Typical for modernistic and top-down planned urban systems, these plans are often executed through large-scale site interventions with longterm projections into the future.

D. Designed compact urban form: Planning by design—often in combination with planning by development control—are often applied in new initiatives to emulate emergent compact city characteristics. They are initiated topdown and focuses on functional diversity, density as well as on diversity of property ownerships. As designed urban systems, they often include large site areas and incrementality is negligible.

Of these four planning outcomes, C and D are the most relevant for analysing initiatives to produce more compact cities, while outcome B is relevant to include in any analysis due to the persisting legacy into current days of the modernistic approach to urban planning and development.

## 3. Method

According to UN-Habitat (2015), density is measured in terms of the density of built areas and population, and of the concentration of urban functions. When it comes to diversity, both mixed land use and social makeup are included. Mixed land use is defined as a variety of compatible land uses and functions and provision of a cross-section of residential, commercial and community infrastructure in neighbourhoods. Social mix is defined as the presence of residents from different backgrounds and income levels in the same neighborhood, and suggested to be achieved by the availability of different housing options in terms of price ranges, tenure type and building types, and the availability of diversity of jobs in the proximity (UN Habitat, 2015).

However, as urban planning takes place in open systems with many purposeful parts (i.e., people and organizations pursuing their interests), it is difficult to link planning activities to outcomes in the urban reality (Laurian et al., 2010). Therefore, this study has chosen two highly institutionalized planning systems-in Sweden and Japan-to increase the likelihood that planning has in fact affected the urban reality. Three indicators for compact city urban form were used for the assessment of dense and diverse built environments: the density of built objects, the scales of built objects and the distribution of the diversity of the built objects. Data on these indicators was developed through analysis of building footprints. Analysis of building footprints is evidently insufficient for representing the wide spectrum of qualities to be found in,

or realized through, the compact city. However, building footprints represent the building coverage ratio of a site and can indicate both street level density and diversity in the form of urban grain sizes and rhythm, diversity of building types, and diversity of urban parcel distribution. As an example, the size of individual plots of land play a role for promoting subsidiarity in decision making to better satisfy local needs (Hoffmann-Axthelm, 1993, 1996, cited in Scheurer, 2007). Nevertheless, a remaining limitation is that building footprints never can include building volume and related intensity of land use, a weakness common to any analysis solely based on land use.

The assessment was applied to three different kinds of planning outcomes (urban fabrics) resulting from two types of planning approaches as seen in Table 1 above. These were 'emergent compact urban form' achieved through planning by coding, 'designed dispersed urban form' achieved through planning by design, and 'designed compact urban form' achieved through planning by design in combination with planning by development control. Both 'emergent compact urban form' and 'designed compact urban form' are expected to deliver some degree of density and diversity while 'designed dispersed urban form' is seen as a control indicator for comparison purposes.

As case material, we selected urban fabrics corresponding to the abovementioned planning outcomes in one city, where the socio-cultural and historical context is similar. The result is then compared to similar urban fabrics in another city with other contextual relationships. The expectation was that identifying similarities and disparities within a city and between both cities would give insights into how density and diversity in more absolute terms are influenced by what planning approach has been applied. The study thus analysed three housing areas in Gothenburg and Tokyo, respectively, chosen to represent:

- Emergent compact urban form (Type 1): An inner city urban fabric evolved through time by multiple actors' interactions;
- Designed dispersed urban form (Type 2): A modernist urban fabric from 1960-1970's where the ideology was clearly to separate and create separation between the functions and to give uniform characteristics and standards;
- Designed compact urban form (Type 3): An inner city urban fabric where density and diversity has been designed by a number of developers simultaneously.

The two cities are evidently incomparable both in scale and in sociocultural, political and historical contexts. However, in this study, the comparison was undertaken regarding relative proportions of density and diversity across the urban areas.

## 3.1. Gothenburg and Tokyo

The city of Gothenburg has 544,261 in population and 1,209 persons/km<sup>2</sup> in population density (Gothenburg City Council, 2015).

In Gothenburg, as in many other European cities, much of the development has been planned top-down by planners and architects through large-scale developments. However, the small city core developed before the 19th century has been left largely untouched. The period from 1961-1980 has produced 42% of the building stock constructed from 1931 until 2014 (Statistics Sweden, 2015). The city districts created during the Million Program period are identified as problem areas ridden with segregation issues (Lilja & Pemer, 2010).

Today, the City of Gothenburg is direly needs to increase its level of housing and to reduce socio-spatial segregation. The lack of housing and a constant increase of the population leads to a waiting period, counting from start of the search to a rental contract, reaching almost 4 years (Boplats, 2014). The persistent socio-economic spatial segregation coupled with a division into 'immigrant' and 'native Swedish' populations is also highly problematic (Lilja & Pemer, 2010). Integration proceeds slowly and the quality of urban life is very much inferior to that in the Million Program areas where the immigrating population consists of up to 80% of the total population (Gothenburg City Council, 2013).

As a response to these problematic issues, Gothenburg is currently adopting a strategy based on involvement of multiple actors, e.g. by employing a diversity of firms to 'design' new urban areas with mixed tenancy types and functions (Gothenburg City Council, 2011, 2012, 2014). Although this strategy needs to be assessed further after a longer time period, it has so far been criticized for failure to produce the desired compact dense and mixed urban areas, especially with controversial issues concerning gentrification (Thörn, 2013).

Tokyo houses more than 13 million people (Tokyo Metropolitan Government, 2012). Its 23 central special wards have a population of 9.2 million and a density of 14,818 persons/km<sup>2</sup>.

Most of the urban areas of Tokyo has emerged through continuous incremental adaptation over time. The post WWII land reform, saw 19,180 km<sup>2</sup> of land force-purchased from 2,341,000 landlords and sold to 4,748,000 tenants significantly reducing the individual size of holdings. This led to piecemeal development with rather un-organized individual development initiatives and composite mix of building types (Kawagoe, 1999). The city is seemingly chaotic with a rather formless urban structure due to it piecemeal developments on narrow streets, but it still keeps its traditional urban patterns quite intact. According to a study on residential class segregation, Tokyo demonstrates low class segregations based on occupation distribution, providing a juxtaposition of demographics (Fujita & Hill, 2012).

## 3.2. Study Areas

The ten study areas in Gothenburg and Tokyo (see Figure 2) were chosen according to the applied planning approaches these include:

*Type 1: Emergent compact urban form, evolved incrementally by multiple actors through time and space* 

- A) Gothenburg Central area: Two areas developed from the 17<sup>th</sup> century representing one of the oldest neighbourhoods in the city.
- Inom Vallgraven: Until 1864, when the city extended southwards, this area was the core of Gothenburg and still is a very central area of the city (Stadshem, 2015b), with a population of 3,917 (Gothenburg City Council, 2014).
- Järntorget/Haga: Previously developed with small wooden houses where port workers resided. Larger buildings were built densely in the area from around the 1840's when industry began attracting larger numbers of workers (Stadshem, 2015a). The population is 5,718 (Gothenburg City Council, 2014).
- B) Tokyo Central areas: Two mixed neighbourhoods with diverse functions located in the central districts of Tokyo, selected to represent typical urban patterns found in the central areas of the Tokyo metropolis. Both areas have been developed since the Edo period of the 1600's.
- Nishiazabu: Located in Minato ward, in central Tokyo, with a population of 10,523 (Minato City, 2012).
- Ebisu: Situated in Shibuya ward, also located in central Tokyo, with population of 13,019 (Shibuya City, 2010).

*Type 2: Designed dispersed urban form, reductionist and top-down* 

- C) Gothenburg Million Program Area. The 'Million Program' refers to a Swedish public housing program operated between 1965–1974 to deliver one million housing units (Nationalencyklopedin, 2015).
- Hjällbo: Among the 7,273 residents, around 60% are born outside of Sweden. 15% are foreign citizens and 45% have Swedish citizenship. Statistics show a persistently higher percentage of population on social security benefits in the district, on average 8–10% from 2000–2007, compared to a 1–2% average in Gothenburg during that period (TILLIT, 2012).

- D) Tokyo New Town areas, referring to satellite districts developed around major cities by the Japan Housing Corporation to provide modern affordable apartments to the masses of workers migrating to the cities during the 1960's. The features of the New Towns were attempts to emulate Western and modern ideal living with greenery and parks (Yokohari, Amemiya, & Amati, 2006). Both New Towns in this study face challenges due to decreasing populations (Ducom, 2008; The Japan Times, 2013).
- 1) Chiba New Town: This suburb was developed from 1969 and onwards and contains a population of approx. 143,300 people (Chiba Prefecture Government, 2013).
- Tama New Town: This development took place from the mid 60's until the mid 80's (Ducom, 2008). According to the sensus in 2010, Tama New Town hosts 216,400 people (Bureau of urban development Tokyo Metropolitan government, 2010).


*Type 3: Designed compact urban form, diversityoriented to emulate emergent characteristics* 

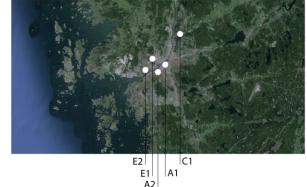
E) Gothenburg Waterfront: Two areas on the

Gothenburg

North of the Göta river represent ongoing urban intensification projects developed by the municipal agency, Älvstranden Development Ltd.

- Kvillebäcken: 2,000 new apartments and offices/commercial functions are recently finalized, where seven firms were hired to design designated sites with a mix of tenancy types and functions in incremental development stages.
- Eriksberg: 2,200 housing in different forms and tenure types are to be built on a disused shipyard from 2006 to 2019. A consortium of six construction firms and the municipal agency is involved in the planning and development of this area.
- F) Tokyo Central area:
- Roppongi Hills: Tokyo metropolis' response to a compact city within the central special wards. This urban intensification project was constructed by Mori building corporation and was completed in 2003. The complex with total floor area of 724,000 m<sup>2</sup> contains offices, commercial activities, residential units and cultural activities.





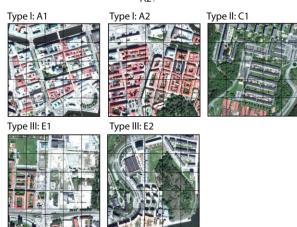


Figure 2. The ten study areas in Gothenburg and Tokyo.

## 3.3. Analytical Tools

Each chosen study area was overlaid with a grid of 25 cells measuring 100 by 100 meters, thus covering 10,000 m<sup>2</sup> each. The cells were numbered from 1 to 25 starting shown in image 4 in Figure 3. Each cell was analysed individually. Applying the analysis on cells provided results based on a continuous urban fabric, i.e. not based on project sites. The reason for implementing this approach was to gain understanding of the areas as continuous space, including transitional points between different quarters, blocks or projected sites, encompassing urban patterns from various time periods.

The subsequent analysis of density and mixed use was based on three indicators: the density of built objects; the scale of building footprints; and the distribution and diversity of building footprints.

#### 3.3.1. The Density of Built Objects

The building footprints were used as indicator for density. The study of the built environment was achieved through analysis of open source maps retrieved from openstreetmap.org. The assessment of density was performed by analysing the raster image pixel counting. The vector shapes, which identify the borders of buildings, were separated from the rest of the information, such as roads, paths and site boundaries (see image 3 in Figure 3). This gave a gross density including public and private streets as well as unbuilt surfaces. Then the colour scale of the vector polygons representing building footprint was reduced to black, i.e. with red(R), green(G) and blue(B) in the RGB scale reduced to 0%. Through this measure, the density of BCR could be derived as 100-RGB %=x% where 'RGB' is the remaining space excluding the building footprints.

3.3.2. The Scale and Distribution and Diversity of Building Footprints: Phase 1

The assessment of scale was done by measuring the size of the footprint of each building. To do this, the vector polygons representing the building footprints of the study areas were imported to the Adobe Illustrator software and consequently, a vector analysis script, 'SelectPathBySize.jsx' was executed for the analysis scales of built objects.

1. The script analysed areas smaller (or in 'f' below identical or bigger) than a certain surface area. The parameters of the building footprint areas used for the calculation were:

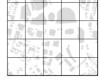
a. smaller than 300 m<sup>2</sup>
b. smaller than 750 m<sup>2</sup>
c. smaller than 1,500 m<sup>2</sup>
d. smaller than 2,250 m<sup>2</sup>
e. smaller than 3,000 m<sup>2</sup>
f. bigger than 3,000 m<sup>2</sup>

Each identified built object for a scale was removed and color-coded (see Figure 4), leaving only those larger than the values already analysed to be assessed further. The built objects larger than  $3,000 \text{ m}^2$  were grouped together without further subdivision.





2. Grid of 25 cells of 100m x 100m are overlayed on the site area.



3. Building footprints are extracted.



4. Cells are numbered 1-25 from top to bottom from left columne to right.

Figure 3. Process of analysis of building footprints in site areas with grids.



Legend: Building footprint surface area



Figure 4. Analysis process of scale proportions: Phase 1.

## 3.3.3. The Scale and Distribution/Diversity of Building Footprints: Phase 2

Subsequently, each cell with the categorically colorcoded vector polygons were imported to the Adobe Photoshop software as separate layers and analysed with a histogram function to calculate the number of pixels of the combined area of a given scale object within a cell. The proportion of each building scale was then derived in relation to the total number of pixels in each cell (see Figure 5).

## 4. Results

Displayed below (Figure 6), are the results of the analysis of density, scale and distribution/diversity of building footprints.


Figure 6 illustrates the analysis of the density of built objects. It shows the building coverage ratio in the ten areas in Gothenburg and Tokyo. It showed that in Gothenburg the highest density of 37% and 31% in type 1 and the lowest, 12% in type 2 and low density, 19% and 14% in type 3. In Tokyo, the study areas in type 1 and 3 showed similar density, 29%, 26% and respective-

ly, 29%, while both areas in type 2 showed the lowest density of 15%.

The median values of density of the two cities showed that both the highest and the lowest density clusters were found in Gothenburg (in the 50%–60% and 0%–10% spectra), while the distribution was more evenly clustered in Tokyo (between 10%–40%) (see Figure 7 and Figure 8). It was also notable that the number of unbuilt neighbourhood areas represented by the cell on the 0% axis were much higher in Gothenburg.

Figure 9 illustrates the first phase of analysing the scale and distribution/diversity of building footprints. Through colour coding it facilitates the visualisation of the variation of building types and the street patterns.

The second phase of analysing scale and distribution/diversity of building footprints is illustrated in Figure 10, showing the differences between Gothenburg and Tokyo in terms of scale distribution of the building footprints. Smaller scale buildings were much more frequent in Tokyo for all urban types. Building footprints of under 750 m<sup>2</sup> consisted of 32% and 24% of all buildings in Tokyo, while in Gothenburg the percentages for those scales were 4% and 22%, respectively.



1. Colour coded site area in Roppongi

2. Analysis example 2 of cell #9 2

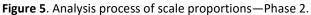
2-1. Total number of pixels in one cell

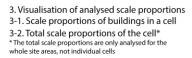
2-2. Number of pixels for objects <300 m<sup>2</sup>

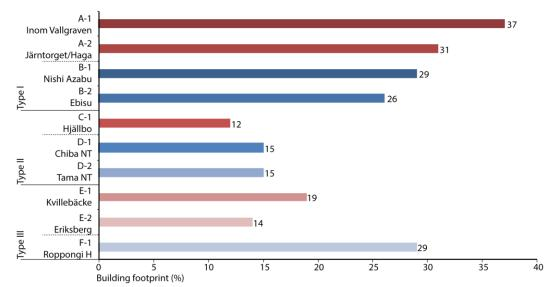
2-3. Number of pixels for objects <750 m<sup>2</sup> and >300m<sup>2</sup>

2-4. Number of pixels for objects  $<1,500 \text{ m}^2 \text{ and } >750 \text{m}^2$ 

2-5. Number of pixels for unbuilt area







**Figure 6.** Graph over building footprint densities in the ten study areas. The horizontal axis shows the density as a percentage of the total area.

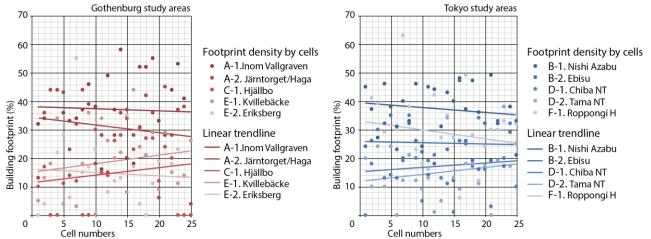
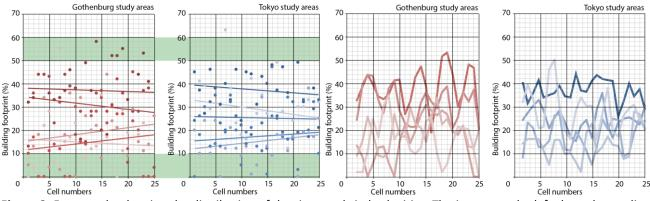


Figure 7. Graphs showing the distribution of the density of each cell in the study areas.



**Figure 8.** Four graphs showing the distribution of density trends in both cities. The images to the left show the median level density while the images to the right show the general pattern of density distribution between the cells.

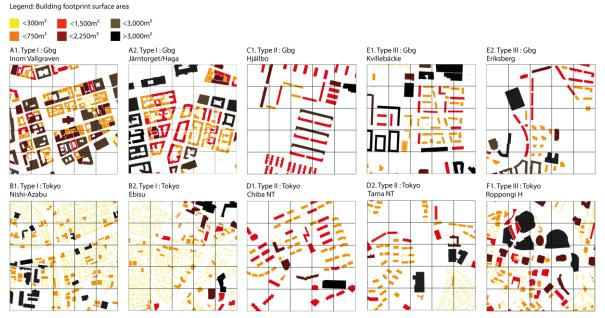
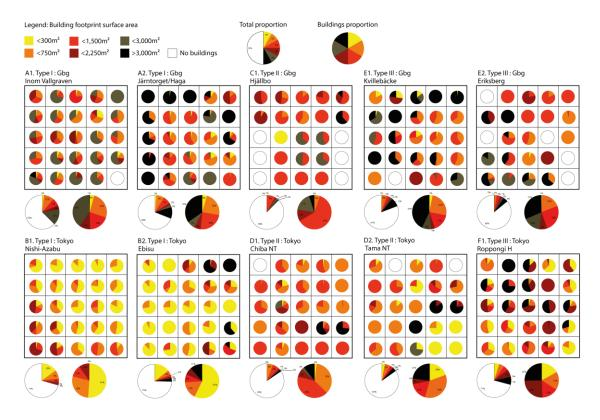


Figure 9. Building footprints in the ten study areas color-coded according to their scale; first phase of analysis.





**Figure 10.** Diagrams showing the scale distributions of building footprints as well as the total proportions including unbuilt surfaces for each cell in the ten study areas; from the second phase of analysis.

However, looking at the proportions between the types within the same cities, we observed a gradual decrease of smaller scale buildings from Type 1, and to Type 3, and then to Type 2. Also, more vacant lots are observed in Type 2 in both cities.

## 5. Discussion

The graph displaying the density analysis of the study sites showed generally higher density in Type 1 areas in both cities. Gothenburg showed even higher density in those areas than Tokyo. The designed compact city areas of Type 3 in Gothenburg showed a much lower density, which was rather similar to that of the modernist designed Type 2 areas of Tokyo. The study of the median levels of density showed a much more even distribution of density in overall Tokyo, with a more consistently clustered density distribution throughout (see Figure 8). In Gothenburg, the highs and lows of the density were greater, with urban areas varying significantly from larger unbuilt sites to extremely dense sites. Type 1 Gothenburg areas showed much higher density than that of any other Type in both cities. Also here, extreme highs and lows were observed, compared to the more contained distribution of the Tokyo sites (see Figure 11).

When looking at the scale and distribution/diversity of building footprints across the study areas, including streets and unbuilt surfaces, the building shapes and configuration of Gothenburg's Type 3 areas exhibited resemblance to the reductionist oriented Type 2 areas of both cities, rather than the intended compact city type seen in Gothenburg Type 1 areas (see Figure 9). However, when looking at the distribution/diversity of the building footprints only, the results told a somewhat different story (see Figure 12). A comparison of the scales of building objects within each city showed an increasing scale from Type 1 to Type 2 and then to Type 3. Also, the relative number of buildings found in the respective study areas was highest in Type 1 areas and lowest in Type 2 areas in both cities, while Type 3 areas remained in-between. However, assuming that the whole of a Type 3 area would be developed in the same manner as the individual intensification projects, Gothenburg's Type 3 actually began to resemble Type 1, while in Tokyo, this adjusted value of Type 3 resembled that of Type 2 areas (see Figure 12). The density and mixed-use oriented design approach in Tokyo (Type 3) had thus resulted in a lower quantity of buildings in a dense composition, emulating the density of Type 1 but the building scale and distribution of Type 2. In Gothenburg, it was unclear if the densities or building scales exhibited any characteristics similar to the emerged urban form of Type 1. The slight increase of density was rather insignificant. However, the increase of the number of buildings found in the two Type 3 areas, almost to the level found in Type 1 areas, seemed to indicate some of the characteristics found in Type 1.

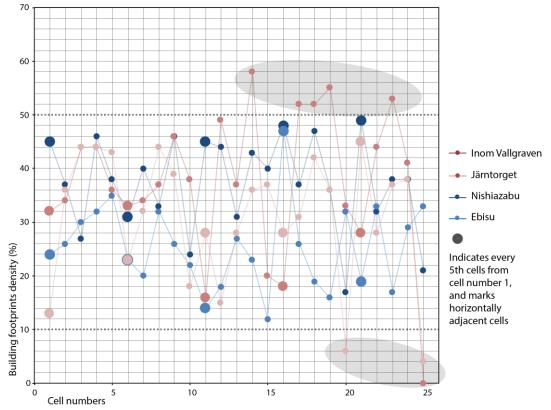
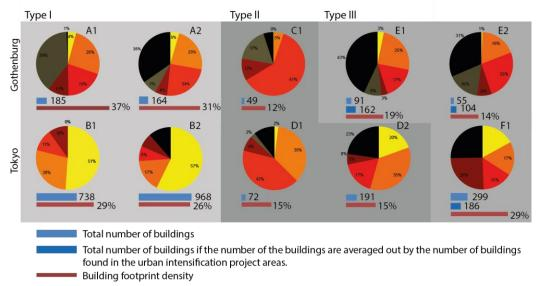


Figure 11. Graph showing the density of each cell in all four Type 1 areas. Highs and lows in Gothenburg are shaded grey.



**Figure 12.** Comparisons of scale distributions of the building footprints in the two cities. Numbers of buildings found in each study area is shown. As a comparison, for Type 3 the figure also shows the projected number of buildings as if the whole study area would have contained the same number of buildings as the intensification development sites. The percentage of building footprint density is provided for reference.

Furthermore, it might be speculated that wider roads and existence of larger public areas are contributing factors to the variation of density in Gothenburg seen in Figure 11. A quick tracking of visible parking spaces in two of the areas in Gothenburg and Tokyo showed larger parking spaces distributed less evenly in the Gothenburg Type 1 area (see Figure 13). It is not surprising that the results showed reduced density and less diversity in areas designed with the reductionist approach (Type 2) compared to the areas designed with a density and diversity oriented approach (Type 3) in both cities. However, the observation that areas designed compact city areas in ongoing urban intensification programs in Gothenburg have a



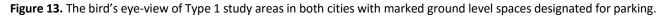
density that was closer to that of the suburban Million Program area, than to the density of the city core seems more remarkable. This might be due to the fact that these intensification plans were subjected to a waterfront development where the 'Compact city' motto is immediately followed by a 'Close to green areas' motto (Gothenburg City Council, 2012). To confirm this assumption, an additional analysis was carried out, focusing only on the project development areas, thus disregarding previously existing green areas and surrounding housing areas (see Figure 14). When the result was compared to the total scale distribution and density of the study areas, it displayed slightly increased density. However, the building scale distributions in the newly built intensification areas were much simplified, resulting in less diversity of scales compared to what was found in the total areas. This seemed to indicate that while the density efforts emulated Type 1 areas, the scale distribution followed the pattern observed in Type 2 areas.

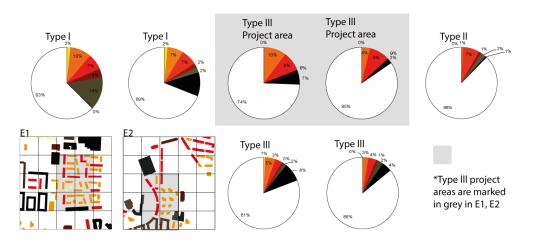
For Tokyo, the results showed designed compact city of Type 3 actually displaying an overall density similar to the Type 1 areas. Once again, we singled out the Roppongi Hills project area and re-analysed the density and the scale distribution and compared the results with the total study area and also to the other areas studied in Tokyo (see Figure 15). The extended analysis showed that also in this case, the project area had an increased density. However, it also showed a reduced proportion of smaller scale buildings, resulting in less buildings with footprints of under 1,500 m<sup>2</sup> than in both Type 1, Type 2, and the rest of the Type 3 area. The secondary analysis of the Type 3 areas in both cities seemed to indicate that an increase of the density was possible to engineer through urban design, while the design of diversity of building scales was not.

To sum up the findings on density and diversity, it was only in Gothenburg that density distinguished Type 1 from Type 3. An increase of building scales and uniformity of scale distribution was observed in Type 3 areas in both cities. The analysis of quantity of built objects was showed contrasting results in the Type 3 in both cities. However, higher density, a higher quantity of small-scale built objects and a more even distribution between the scales seemed to indicate the presence of a kind of compact city form in Type 3 areas in both cities, compared to Type 2 areas.

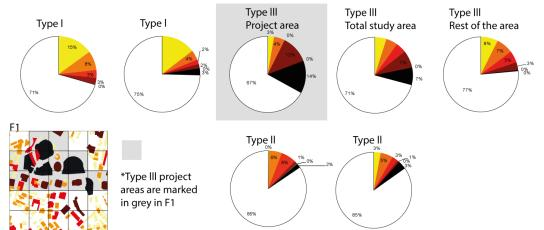


Visible ground level parking spaces





**Figure 14.** Proportions of scale distributions of building footprints of Type 3 areas in Gothenburg re-analysed focusing only on the newly developed parts of the study area.



**Figure 15.** Re-analysis of the Type 3 area in Tokyo. The overall Roppongi area is divided into the Roppongi Hills project area and the surrounding area.

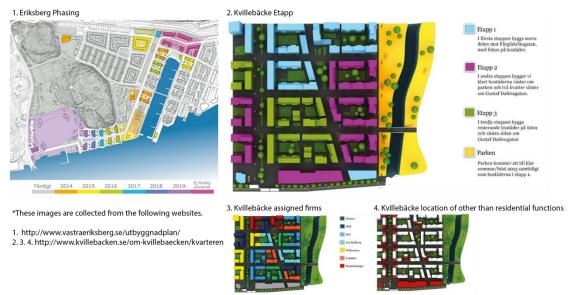


Figure 16. Images show the information regarding the phasing of the project development. (Kvillebäcken, retrieved 2015).

If we apply Ahern's (2011) resilience characteristics shown in Figure 1, increased density and number of built objects potentially indicate the required multiplicity of elements and components required for redundancy and modularization. Benefits of multiple, diverse agents for resilient and adaptive urban systems have been pointed out by many researchers (Bettencourt, 2013; Bettencourt & West, 2010; Glaeser, 2011; Quigley, 1998), and the characteristics of the emerged Type 1 seem to concur with those characteristics, if we consider a parcel as an individual agent (Hoffmann-Axthelm, 1993, 1996, cited in Scheurer, 2007). For Type 3 this is less obvious. An emergent system could be regarded as a process of incremental adaptivity by diverse agent's self-modification, and interaction, and the characteristics of emergent urban form is the outcome of this process. Even though the urban intensification projects in Gothenburg waterfronts, represented by the two Type 3 study areas Kvillebäcken and Eriksberg, aim to implement incremental development strategies with varying phases of construction assigned to multiple actors, Figure 16 shows that this incrementality is designed already during the initial master planning process.

The images in Figure 16 also show how the planned diversity of employed design firms and of urban functions is already extant at this early stage. A certain degree of density and variety of scales may possibly be emulated in planning processes if the parameters are set to achieve such characteristics. However, it seems that true diversity of scales as consequences of emergent design processes through adaptation and incremental development is not delivered by pre-designed incrementality with a pre-assigned and controlled diversity.

One critique of the Kvillebäcken and Eriksberg areas in Gothenburg concerns the high rents and purchase fees in the project areas. The average rent per m<sup>2</sup> per year in Gothenburg for a one room apartment is 1,251 SEK (Statistics Sweden, 2015), while the lower rent scale for a one room apartment is 2,101 SEK per m<sup>2</sup> and year in Kvillebäcken (Kjellberg, 2013). The rent in Roppongi Hills residence is also much higher than the average of the same ward, costing 7,480 JPY per m<sup>2</sup> per month (Moriliving, 2015) compared to the 4,409 JPY average per month (REINS, 2015). Newly built apartments being expensive is not a new phenomenon. However, when large neighbourhoods are solely composed of costly new apartments, any diversity of the socio-economic demography can hardly be achieved. Kvillebäcken is especially criticized for negative gentrification, not least since the development of the site involved the removal of existing buildings and activities (Thörn, 2013). In this case, an incremental 'adaptive process' through time and space could proven to contribute more to the resilient characteristics of urban form rather than what was achieved through the predesigned and pre-determined processes only mimicking incrementality (Alexander, 1965; Neuman, 2005).

In comparison with Gothenburg, the Type 1 study areas with emergent urban form in Tokyo showed slightly lower but more uniform rates of density, with higher proportion of smaller buildings and overall quantity of buildings (see Figures 8 and 10). The distribution of this type is prevalent in the overall Tokyo metropolitan area. It is interesting to discuss whether the less problematic class segregation issues observed in Tokyo (Fujita & Hill, 2012) might relate to these urban-form characteristics. It is speculated that contributing urban form factors might be a well-networked public transportation, renewability of aged buildings and housing stocks, smaller scale real-estate development, and less strict land use which create micro pattern of land-use with mixed functions (Fujita & Hill, 2012). Presumably, such patterns of multi-functionality, redundancy, modularization and diversity (Ahern, 2011) can be seen to increase socioeconomic resilience to the benefit of less affluent citizens.

Tokyo is operating under an overarching 'rulebased' planning approach with a highly mixed accumulative zoning, where building standard laws are consistent to 'planning by coding' (Marshall, 2012). The implementation of the zoning codes is top-down, thus indicating, also the 'planning by development control'. Compared to Type 2, shaped through 'planning by design', and Type 3, delivered through 'planning by development control', and 'planning by design', the question whether 'planning by coding' generates more emergent behaviour with incremental adaptive changes as seen in Type 1 needs to be further studied. Also, our understanding of how Tokyo's rule-based planning approach-and its outcomes-came into being would be further strengthened from understanding more about how the historical background of urban development processes in Tokyo plays into this. First, the lack of centralized planning can be explained by the post WW II situation. After the destruction of the city structure during the war and the great Kanto earthquake, a prevailing lack of resources resulted in a lack of centralized planning, leaving the city to be reconstructed by citizen efforts, neighbourhood by neighbourhood, mimicking structures existing before the destruction (Hein, 2010; Okata & Murayama, 2011). Second, land reform policy of post WWII forced agricultural landlords to sell land to smaller farmers, resulting in piecemeal land divisions with a diversity of smaller scale independent actors (Kawagoe, 1999). Third, as railways were constructed the areas were developed around each station, so that the next station could be expanded with the capital gains from the real-estate development, incrementally expanding the city station by station (Okata & Murayama, 2011).

## 6. Conclusions

This paper sets out to answer the question: What are the differences in outcome of different planning approaches in relation to urban characteristics, such as density and diversity?

We have shown how different planning approaches seem to deliver very different outcomes when it comes density and diversity of built objects. While the process of Type 3 development (designed compact urban form) to some extent emulates Type 1 (emergent compact urban form), some of the differences seem to be critical to the detriment of Type 3 planning:

- The time factor. By completely eliminating the existing building stocks and activities on site, as was done in the Kvillebäcken area, the planners also eliminated the time factor, leading to a total lack of incrementality and with no remaining population to engage in postdestruction piecemeal reconstruction.
- 2. The lack of diversity of building scales and absence of smaller estate patterns. Even with the efforts to involve multiple design and development companies to create diversity, the uniformity of overall scale still remains. Also, higher costs in larger scale development projects seems to contribute to a less diverse mix of socio-economical demographics.
- Employment of a top-down planning hierarchy. The main planning body analyses and draws up a form plan, which is then approved by the city council. Multi-actor participation is only served through designing individual buildings assigned to them centrally, through 'planning by design' and 'development control' (Marshall, 2012).

Here this study might be able to contribute in relation to the how planning is carried out in Gothenburg, currently mixing 'planning by design' with 'planning by developmental control' (Marshall, 2012). We have shown how parameters, such as timing, density, building scale diversity, and decentralization of planning and design activities to multiple actors are critical factors also in large scale development projects, for example in brown-field regeneration or urban infill areas. Although these parameters need to be studied more in-depth, with consideration to the local context for understanding the optimal level of timing, density and building scale in site areas. The 'planning by coding' (Marshall, 2012) strategy, with 'generative' rules, seems to offer a promising third path also in Swedish urban regeneration for density and mixed use, as seen with the rulebased approach in Japan. Consequently, feasibility studies for implementation of 'planning by coding' or rule-based planning strategies should be carried out to support incrementality whenever possible.

## **Conflict of Interests**

The authors declare no conflict of interests.

## References

- Ahern, J. (2011). From fail-safe to safe-to-fail: Sustainability and resilience in the new urban world. *Landscape and Urban Planning*, *100*(4), 341-343.
- Alexander, C. (1965). A city is not a tree. *Architectural Forum*, 122(1/2), 58-62.
- Batty, M., & Marshall, S. (2012). The origins of complexity theory in cities and planning. In J. Portugali, H. Meyer, E. Stolk & E. Tan (Eds.), *Complexity theories of cities have come of age* (pp. 21-46). Berlin, Germany: Springer Berlin Heidelberg.
- Bettencourt, L. (2013). The kind of problem a city is. In D. Offenhuber & C. Ratti (Eds.), *Die Stadt Entschlusseln: Wie Echtzeitdaten Den Urbanismus Verandern: Wie Echtzeitdaten den Urbanismus Verandern* (pp. 175-187). Heidelberg, Germany: Birkhauser.
- Bettencourt, L., & West, G. (2010). A unified theory of urban living. *Nature*, *467*(7318), 912-913.
- Boplats. (2014). Boplats i siffror. *Boplats*. Retrieved from https://nya.boplats.se/om/statistik
- Bramley, G., & Power, S. (2009). Urban form and social sustainability: The role of density and housing type. *Environment and Planning B: Planning and Design*, 36(1), 30-48.
- Brand, F. S., & Jax, K. (2007). Focusing the meaning(s) of resilience: Resilience as a descriptive concept and a boundary object. *Ecology and Society*, *12*(1), 23.
- Bristow, G. (2010). Resilient regions: Re-'place'ing regional competitiveness. *Cambridge Journal of Regions, Economy and Society, 3*(1), 153-167.
- Bureau of Urban Development Tokyo Metropolitan Government. (2010). Article 05-NT population trends. *Bureau of Urban Development Tokyo Metropolitan Government*. Retrieved from http://www.toshiseibi.me

tro.tokyo.jp/bosai/tama/pdf/tama09.pdf

- Burton, E. (2001). The compact city and social justice. In *Proceedings of the housing studies association spring conference on housing, environment and sustainability*. York: University of York.
- Carlino, G. A., Chatterjee, S., & Hunt, R. M. (2007). Urban density and the rate of invention. *Journal of Urban Economics*, *61*(3), 389-419.
- Chelleri, L., & Olazabal, M. (2012). *Multidisciplinary perspectives on urban resilience: A workshop report*. Bilbao, Spain: BC3, Basque Centre for Climate Change.
- Chiba Prefecture Government. (2013). Chiba new town. Chiba Prefecture Government. Retrieved from: https://www.pref.chiba.lg.jp/kigyou/nt/index-e.html
- Churchman, A. (1999). Disentangling the concept of density. *Journal of Planning Literature*, 13(4), 389-411.
- Commission of the European Communities. (1990). Green paper on the urban environment. Luxembourg: Publications Office of the European Office.
- Commission of the European communities. (2011). *Cities* of tomorrow: Challenges, visions, ways forward. Luxembourg: Publications Office of the European Office.
- Davoudi, S., Shaw, K., Haider, L. J., Quinlan, A. E., Peterson, G. D., Wilkinson, C. . . ., & Davoudi, S. (2012).
  Resilience: A bridging concept or a dead end? 'Reframing' resilience: Challenges for planning theory and practice interacting traps: Resilience assessment of a pasture management system in Northern Afghanistan Urban Resilience: What does it mean in planning practice? Resilience as a useful concept for climate change adaptation? The politics of resilience for planning: A cautionary note. *Planning Theory & Practice*, *13*(2), 299-333.
- Dempsey, N., Brown, C., & Bramley, G. (2012). The key to sustainable urban development in UK cities? The influence of density on social sustainability. *Progress in Planning*, 77(3), 89-141.
- Ducom, E. (2008). Tama new town, west of Tokyo: Analysis of a shrinking suburb. HAL-Inria. Retrieved from http://hal.inria.fr/docs/00/21/59/89/PDF/LaUP-DUCOM.pdf
- Echanove, M. (2013). *Beyond the informal: Reconceptualizing Mumbai's urban development* (MMG Working Paper). Goettingen, Germany: Max Planck Institute for the Study of Religious and Ethnic Diversity
- Eom, H.-J., & Cho, G.-H. (2015). Exploring thresholds of built environment characteristics for walkable communities: Empirical evidence from the Seoul metropolitan area. *Transportation Research Part D: Transport and Environment*, 40, 76-86.
- Fujita, K., & Hill, R. C. (2012). Residential income inequality in Tokyo and why it does not translate into classbased segregation. In T. Maloutas & K. Fujita (Eds.), *Residential segregation in comparative perspective: Making sense of contextual diversity* (pp. 37-68). Abingdon, UK: Ashgate Publishing Group.

- Glaeser, E. L. (2011). *The triumph of the city: How our greatest invention makes us richer, smarter, greener, healthier, and happier.* New York: Penguin Press.
- Gothenburg City Council, (2011). Hållbar utveckling I Kvillebäcken. Gothenburg: City of Gothenburg.
- Gothenburg City Council. (2012). *Rivercity Gothenburg Vision*. Gothenburg: City of Gothenburg.
- Gothenburg City Council. (2013). Statistisk Årsbok. Gothenburg City Council. Retrieved from http://www 4.goteborg.se/prod/sk/statistik/statistikR5.nsf
- Gothenburg City Council. (2014). Statistisk Årsbok. Gothenburg City Council. Retrieved from http://www 4.goteborg.se/prod/sk/statistik/statistikR5.nsf
- Gothenburg City Council. (2015). Statistisk Årsbok. Gothenburg City Council. Retrieved from http://www 4.goteborg.se/prod/sk/statistik/statistikR5.nsf
- Gunderson, L. H., & Holling, C. S. (2002). Panarchy: Understanding transformations in human and natural systems. Chicago, IL: Island Press.
- Haigh, F., Ng Chok, H., & Harris, P. (2011). *Housing density and health: A review of the literature and health impact assessments*. Sydney: UNSW Research Centre for Primary Health Care and Equity.
- Hein, C. (2010). Shaping Tokyo: Land development and planning practice in the early modern Japanese metropolis. *Journal of Urban History*, *36*(4), 447-484.
- Heinonen, J., & Junnila, S. (2011). Implications of urban structure on carbon consumption in metropolitan areas. *Environmental Research Letters*, *6*(1), 014018.
- Hoffmann-Axthelm, D. (1993). *Die dritte Stadt. Bausteine eines neuen Gründungsvertrages*. Frankfurt (M), Germany: Suhrkamp.
- Hoffmann-Axthelm, D. (1996). Anleitung zum Stadtumbau. Frankfurt (M), Germany: Campus.
- Homer-Dixon, T. (2011). Complexity science. Oxford Leadership Journal, 2(1), 1-15.
- Kjellberg, I. (2013). Nu startat vi uthyrningen I Kvillebäcken. *Ivar Kjellberg Fastighetes AB*. Retrieved from http://ikfab.kjellberg.se/nu-startar-vi-uthyrning en-i-kvillebacken
- Jacobs, J. (1961). The death and life of great American cities. New York: Random House.
- Kawagoe, T. (1999). Agricultural land reform in postwar Japan: Experiences and issues (Vol. 2111). World Bank Publications.
- Kearney, A. R. (2006). Residential development patterns and neighborhood satisfaction: Impacts of density and nearby nature. *Environment and Behavior*, *38*(1), 112-139.
- Kvillebäcken. (n.d.). Kvarteren. Kvillebäcken. Retrieved from http://www.kvillebacken.se/om-kvillebaecken/ kvarteren
- Laurian, L., Crawford, J., Day, M., Kouwenhoven, P., Mason, G., Ericksen N., Beattie, L. (2010). Evaluating the outcomes of plans: Theory, practice, and methodology. *Environment and Planning B: Planning and Design*, *37*(4), 740-757.

- Lee, J., Kurisu, K., An, K., & Hanaki, K. (2015). Development of the compact city index and its application to Japanese cities. *Urban Studies*, 52(6), 1054-1070.
- Leffers, D. (2015). Urban sustainability as a "boundary object": Interrogating discourses of urban intensification in Ottawa, Canada. In C. Isenhour, G. McDonogh, & M. Checker (Eds.), Sustainability in the global city: Myth and practice (pp. 329-349). Cambridge, UK: Cambridge University Press.
- Lilja, E., & Pemer, M. (2010). Boendesegregation— Orsaker och mekanismer: En genomgång av aktuell forskning. Karlskrona: Boverket
- Manaugh, K., & Kreider, T. (2013). What is mixed use? Presenting an interaction method for measuring land use mix. *Journal of Transport and Land Use*, *6*(1), 63-72.
- Manesh, S. V., & Tadi, M. (2011). Sustainable urban morphology emergence via complex adaptive system analysis: Sustainable design in existing context. *Procedia Engineering*, 21, 89-97.
- Marshall, S. (2011). *Urban coding and planning*. London and New York: Routledge.
- Marshall, S. (2012). Planning, design and the complexity of cities. In J. Portugali, H. Meyer, E. Stolk, & E. Tan (Eds.), *Complexity theories of cities have come of age* (pp. 191-206). Berlin: Heidelberg: Springer Berlin Heidelberg.
- Merlino, K. R. (2011). Urban grain and the vibrancy of older neighbourhoods: Metrics and measures. In *Considering research: Reflecting upon current themes in architectural research* (pp. 477-488). Detroit, USA: Lawrence Tech University.
- Minato City. (2012). Minato-ku of population and number of households (based on the Basic Resident Register). 2012 (Number of Population and Households in Minato-ku, Tokyo). Retrieved from http://www. city.minato.tokyo.jp/toukeichousa/kuse/toke/jinko/ji nko/index.html
- Mindali, O., Raveh, A., & Salomon, I. (2004). Urban density and energy consumption: A new look at old statistics. *Transportation Research Part A: Policy and Practice*, *38*(2), 143-162.
- Moriliving. (2015). Roppongi Hills Residence. *Moriliving*. Retrieved from http://www.moriliving.com/en/esta te/residence/roppongihills
- Muraca, B., & Voget-Kleschin, L. (2011). Strong sustainability across culture(s). In G. Banse, G. L. Nelson, & O. Parodi (Eds.), Sustainable development—The cultural perspective: Concepts, aspects, examples (pp. 187-201). Berlin: Edition Sigma.
- Nationalencyklopedin. (2015). miljionprogrammet. NE. Retrieved from http://www.ne.se/uppslagsverk/ency klopedi/lång/miljonprogrammet
- Neuman, M. (2005). The compact city fallacy. *Journal of Planning Education and Research*, *25*(1), 11-26.
- OECD. (2012). Green growth studies, compact city policies: A comparative assessment. Paris, France: OECD

🗑 COGITATIO

Publishing.

- Offenhuber, D., & Ratti, C. (2014). Decoding the city: Urbanism in the age of big data. In *EBOOK PACKAGE Arts and Architecture 2014*. Basel: De Gruyter Birkhäuser.
- Okata, J., & Murayama, A. (2011). Tokyo's urban growth, urban form and sustainability. In A. Sorensen & J. Okata (Eds.), *Megacities* (Vol. 10, pp. 15-41). Tokyo: Springer Japan.
- Oliveira, V., & Pinho, P. (2010). Evaluation in urban planning: Advances and prospects. *Journal of Planning Literature*, 24(4), 343-361.
- Page, S. E. (2011). *Diversity and complexity*. Princeton, NJ: Princeton University Press.
- Planning and Building Committee of Gothenburg. (2014). Development Strategy Göteborg 2035. Gothenburg: City of Gothenburg.
- Quigley, J. M. (1998). Urban diversity and economic growth. *Journal of Economic Perspectives*, 12(2), 127-138.
- REINS. (2015). REINS Tower. *REINS*. Retrieved from http:// www.reins.or.jp/pdf/trend/sc/sc\_201501-03.pdf
- Rowley, A. (1994). Definitions of urban design: The nature and concerns of urban design. *Planning Practice and Research*, 9(3), 179-197.
- Scheurer, J. (2007). Compact city policy: How Europe rediscovered its history and met resistance. *The Urban Reinventors*, *2*. Retrieved from http://www.urban reinventors.net/2/scheurer/scheurer-urbanreinvent ors.pdf
- Shane, D. G. (2005). Recombinant urbanism: Conceptual modeling in architecture, urban design, and city theory. New York, USA: Wiley.
- Shibuya City. (2010). Statistics data. *Population by basic resident register, alien reistration*. Retrieved from http://www.city.shibuya.tokyo.jp
- Stadshem. (2015a). Haga. *Stadshem*. Retrieved from http://www.stadshem.se/omrade/haga
- Stadshem. (2015b). Inom Vallgraven. *Stadshem*. Retrieved from http://www.stadshem.se/omrade/inom -vallgraven
- Statistics Sweden. (2015). Nybyggnad av bostäder. SCB. Retrieved from http://www.scb.se/BO0101
- Taylor, P. (2003). Time: From hegemonic change to everyday life. In S. Holloway, S. Rice, & G. Valentine (Eds.), *Key concepts in geography* (pp. 146-152).

London, United Kingdom: Sage Publications.

- The Japan Times. (2011). The aging issue of Chiba New Town. *The Japan Times*. Retrieved from http://www. japantimes.co.jp/community/2011/11/01/how-tos/ja pans-new-towns-are-finally-getting-too-old/#.VnFD0p MrI0o
- Thörn, C. (2013). Här utplånas mångfalden. Arkitektur. Retrieved from www.arkitektur.se/har-utplanasmangfalden
- TILLIT. (2010). TILLIT: Hjällbo. Presentation documentation for Den nödvändiga samverkan for Gothenburg City. *TILLIT*. Retrieved from http://www4.goteborg. se/prod/storstad/dalis2.nsf/vyFilArkiv/TILLIT.Hjallbo. Samv.25.feb.ppt/\$file/TILLIT.Hjallbo.Samv.25.feb.ppt
- Tokyo Metropolitan Government. (2012). Tokyo's history, geography, and population. *Tokyo Metropolitan Government*. Retrieved from http://www.toukei. metro.tokyo.jp/tnenkan/tn-eindex.htm
- UN Habitat. (2011). *The economic role of cities. United Nations Human Settlements Programme 2011*. Nairobi, Kenya: United Nations Human Settlements Programme.
- UN Habitat. (2014a). A new strategy of sustainable neighbourhood planning: Five principles. Nairobi, Kenya: United Nations Human Settlements Programme.
- UN Habitat. (2014b). *The economics of urban form: A literature review*. Nairobi, Kenya: United Nations Human Settlements Programme 2014.
- UN Habitat. (2014c). Urban patterns for a green economy leveraging density. Nairobi, Kenya: United Nations Human Settlements Programme.
- UN Habitat. (2015). *Issue Paper On Urban And Spatial Planning And Design*. Nairobi, Kenya: United Nations Human Settlements Programme 2015.
- Västraeriksberg. (2013). Utbyggnadsplan. Västraeriksberg. Retrieved from http://www.vastraeriksberg.se/ utbyggnadplan
- Wilkinson, C. (2011). Social-ecological resilience: Insights and issues for planning theory. *Planning Theory*, *11*(2), 148-169.
- Yokohari, M., Amemiya, M., & Amati, M. (2006). The history and future directions of greenways in Japanese new towns. *Landscape and Urban Planning*, *76*(1-4), 210-222.

#### About the Authors



## Hye Kyung Lim

Hye Kyung Lim is a PhD candidate in the department of architecture at Chalmers University of Technology, Gothenburg, Sweden and is affiliated with Mistra urban futures Gothenburg. Her current research focuses on compact city strategies based on comparative studies of urban systems, and development of collaborative urban planning tools using both digital mapping on mobile devices and augmented reality based urban design methods.





## Dr. Jaan-Henrik Kain

Jaan-Henrik Kain is Professor in Urban Transformation and Planning Processes at Chalmers Architecture, Chalmers University of Technology, Gothenburg, Sweden. Current research topics include digital tools for inclusive planning, planning for urban ecosystem services, reviewing qualities, drivers and strategies for urban densification, and building democracy through waste management in development settings.

## Urban Planning (ISSN: 2183-7635)

Urban Planning is an international peer-reviewed open access journal of urban studies aimed at advancing understandings and ideas of humankind's habitats.

www.cogitatiopress.com/urbanplanning

